BLACKCRAIG & MARGREE WINDFARMS 132KV GRID CONNECTION

> Addendum to the 2011 Environmental Statement

> > [JANUARY 2013]

# VOLUME 2





For EDP use Report no. L_EDF	or EDP use eport no. L_EDP1587_02b		
Author 2 <sup>nd</sup> Read	Charles Mylchreest Craig Asquith		
Formatted	Jill Shepherd		
Proofed	Helen Brittain		
Proof Date	24 January 2013		

Blackcraig and Margree Grid Connection, South-West Scotland

Addendum to the 2011 Environmental Statement Volume II

Prepared by: The Environmental Dimension Partnership (EDP)

On behalf of: ScottishPower EnergyNetworks

January 2013 Report Reference EDP1587\_02b



T H E E N V I R O N M E N T A L D I M E N S I O N P A R T N E R S H I P

# Contents (bound separately)

Section 1	Introduction And Context	1
Section 2	Summary Methodologies	.3
Section 3	Description Of Development	.9
Section 4	Updated Assessment Of Effects At Bardennoch	11
Section 5	Updated Assessment Of Effects At Mossdale	27
Section 6	Summary And Conclusions	11

# Appendices

Appendix EDP 1	Review of Change at Meiklehill Substation
Appendix EDP 2	Landscape and Visual Impact Assessment Methodology
Appendix EDP 3	Detailed Viewpoint Assessments

## Volume II

# Plans

Plan EDP 1	Bardennoch Route Revision Detail (EDP1587/15a 07 January 2013 CM/TB)
Plan EDP 2	Mossdale Route Revision Detail (EDP1587/16a 07 January 2013 CM/TB)
Plan EDP 3	Comparative Theoretical Visibility (EDP1587/06a 04 January 2013 CM/TB)
Plan EDP 4	Comparable Perceptibility (EDP1587/08a 07 January 2013 CM/TB)
Plan EDP 5	Comparative Theoretical Visibility Bardennoch (EDP1587/09a 07 January 2013 CM/TB)
Plan EDP 6	Theoretical Perceptibility, Bardennoch (EDP1587/11a 07 January 2013 CM/TB)
Plan EDP 7	Comparative Perceptibility, Bardennoch (EDP1587/13a 07 January 2013 CM/TB)

Plan EDP 8	Revised Proposed Route at Bardennoch and Habitats (EDP1587/29 07 January 2013 CM/TB)
Plan EDP 9	Target Notes from Update EPS Survey at Bardennoch (EDP1587/30 07 January 2013 CM/TB)
Plan EDP 10	Target Species Flight Lines at Bardennoch (Oct 2007 to May 2009) (EDP1587/31 07 January 2013 CM/TB)
Plan EDP 11	Comparative Theoretical Visibility Mossdale (EDP1587/10a 07 January 2013 CM/TB)
Plan EDP 12	Theoretical Perceptibility, Mossdale (EDP1587/12a 07 January 2013 CM/TB)
Plan EDP 13	Comparative Perceptibility, Mossdale (EDP1587/14a 07 January 2013 CM/TB)
Plan EDP 14	Revised Proposed Route at Mossdale and Habitats (EDP1587/32 07 January 2013 CM/TB)

# Viewpoints

Viewpoint 16	North Liggat (updated) – 4 Sheets (EDP1587/17a/26a/18a/23a 04 January 2013 CM/DS)
Viewpoint 23	Court Knowes (updated) – 4 Sheets (EDP1587/19/27/20/24a 04 September 2013 CM/DS)
Viewpoint 24	Mossdale (updated) – 4 Sheets (EDP1587/21/28/22/25a 04 September 2013 CM/DS)

Revised Proposed Route at Bardennoch and Habitats (EDP1587/29 07 January 2013 CM/TB)

Target Notes from Update EPS Survey at Bardennoch (EDP1587/30 07 January 2013 CM/TB)

Blackcraig & Margree Grid Connection Addendum to the 2011 Environmental Statement L\_EDP1587\_02b\_Volume II

### Plans

### Plan EDP 1

Bardennoch Route Revision Detail (EDP1587/15a 07 January 2013 CM/TB)

#### Plan EDP 2

Mossdale Route Revision Detail (EDP1587/16a 07 January 2013 CM/TB)

#### Plan EDP 3

Comparative Theoretical Visibility (EDP1587/06a 04 January 2013 CM/TB)

#### Plan EDP 4

**Comparable Perceptibility** (EDP1587/08a 07 January 2013 CM/TB)

#### Plan EDP 5

Comparative Theoretical Visibility Bardennoch (EDP1587/09a 07 January 2013 CM/TB)

#### Plan EDP 6

Theoretical Perceptibility, Bardennoch (EDP1587/11a 07 January 2013 CM/TB)

## Plan EDP 7

Comparative Perceptibility, Bardennoch (EDP1587/13a 07 January 2013 CM/TB)

## Plan EDP 8

## Plan EDP 9

## Plan EDP 10

Target Species Flight Lines at Bardennoch (Oct 2007 to May 2009) (EDP1587/31 07 January 2013 CM/TB)

## Plan EDP 11

Comparative Theoretical Visibility Mossdale (EDP1587/10a 07 January 2013 CM/TB)

## Plan EDP 12

Theoretical Perceptibility, Mossdale (EDP1587/12a 07 January 2013 CM/TB)

ſ

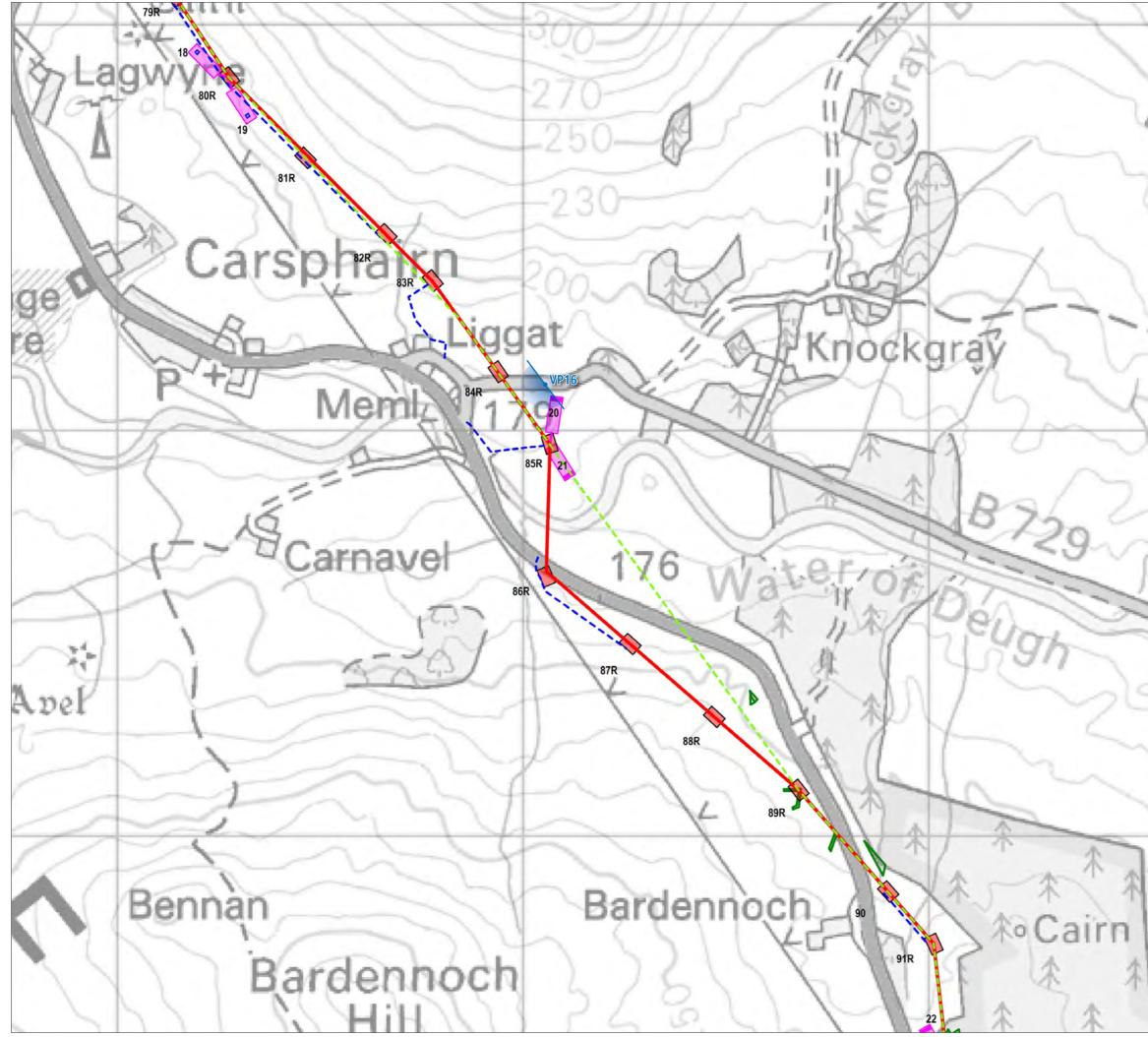
Blackcraig & Margree Grid Connection Addendum to the 2011 Environmental Statement L\_EDP1587\_02b\_Volume II


## Plan EDP 13

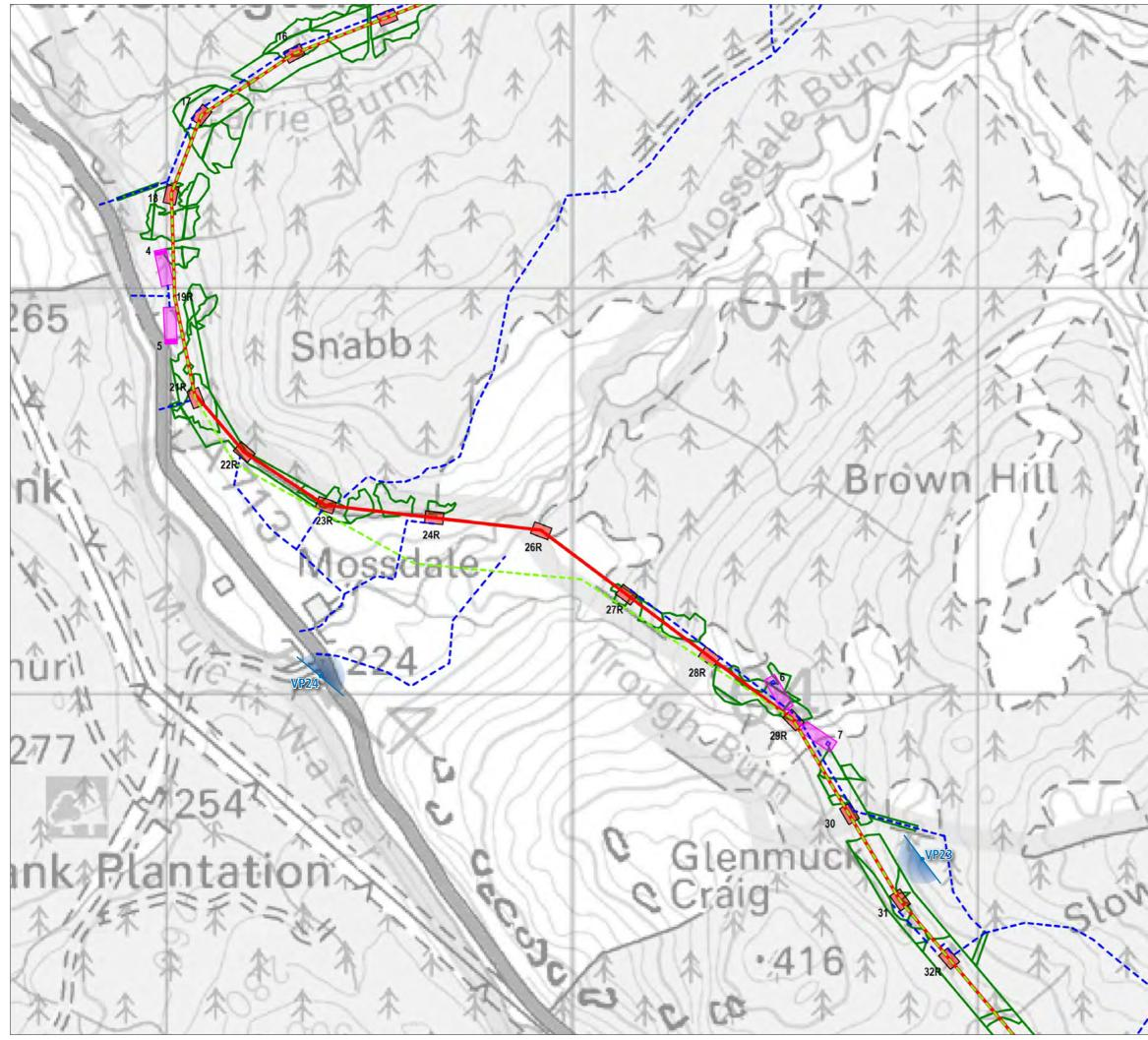
Comparative Perceptibility, Mossdale (EDP1587/14a 07 January 2013 CM/TB)

## Plan EDP 14


Revised Proposed Route at Mossdale and Habitats (EDP1587/32 07 January 2013 CM/TB)

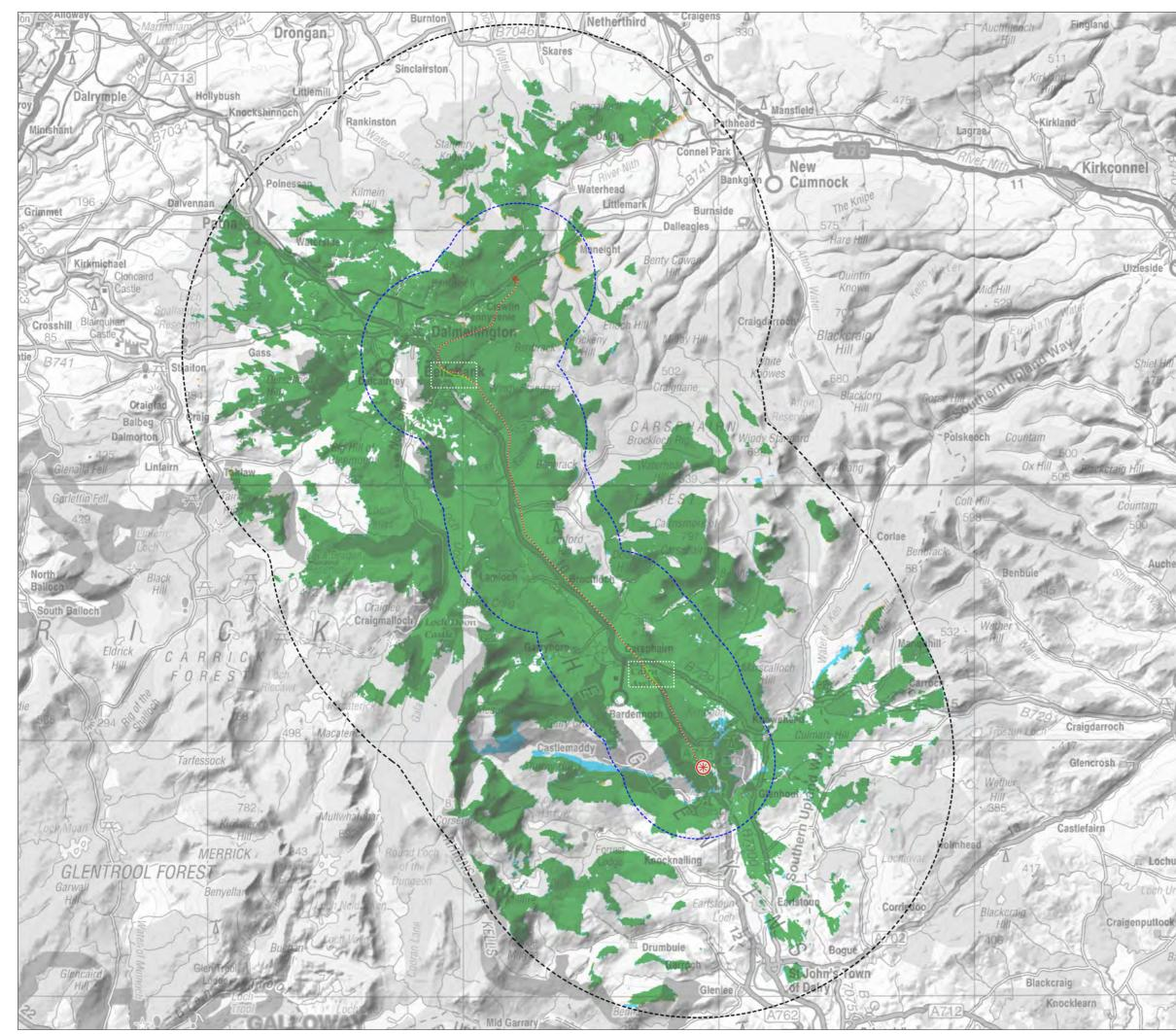







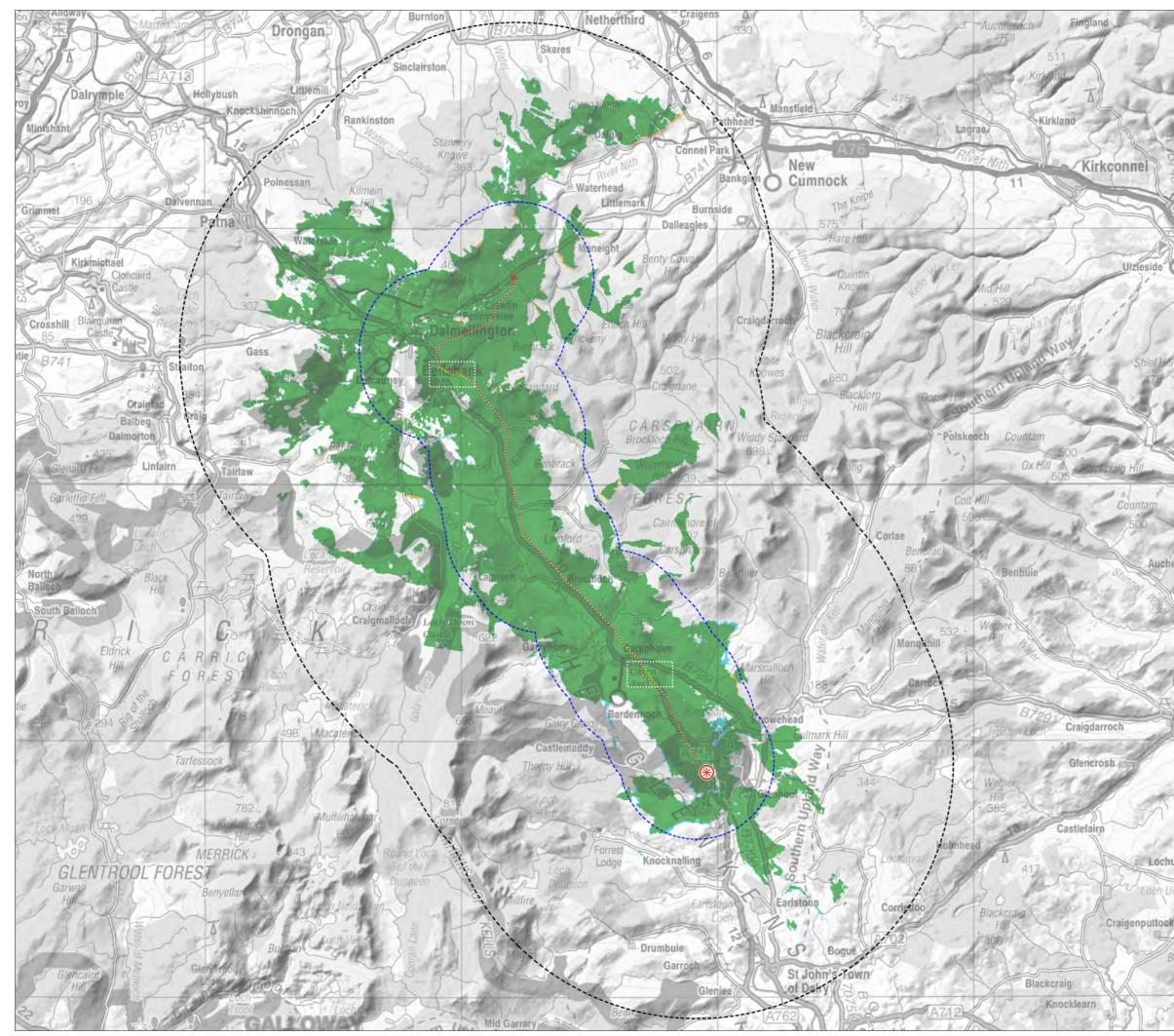
© Crown Copyright, All rights reserved. 2013 Licence Number 0100031673



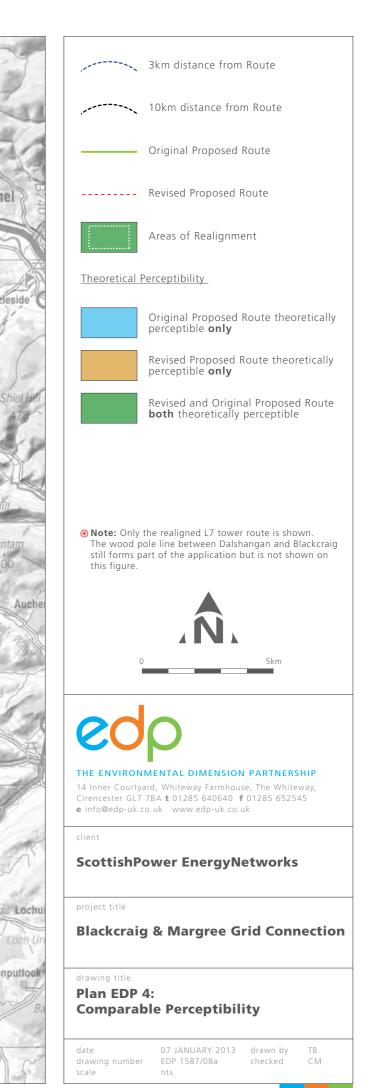


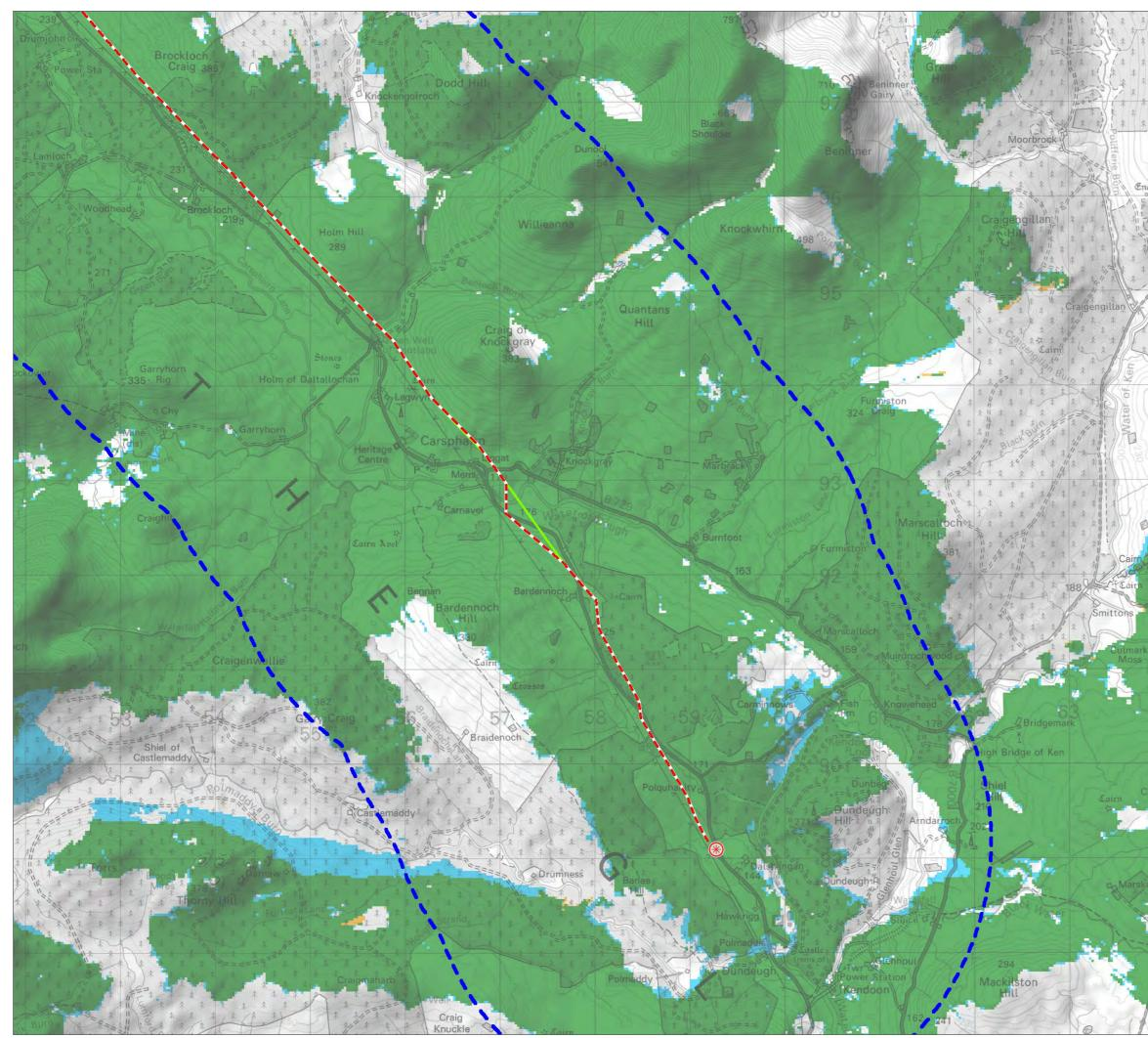
© Crown Copyright , All rights reserved. 2013 Licence Number 0100031673. And Contains Ordnance Survey Data. © Crown Copyright and Database Light (2013)






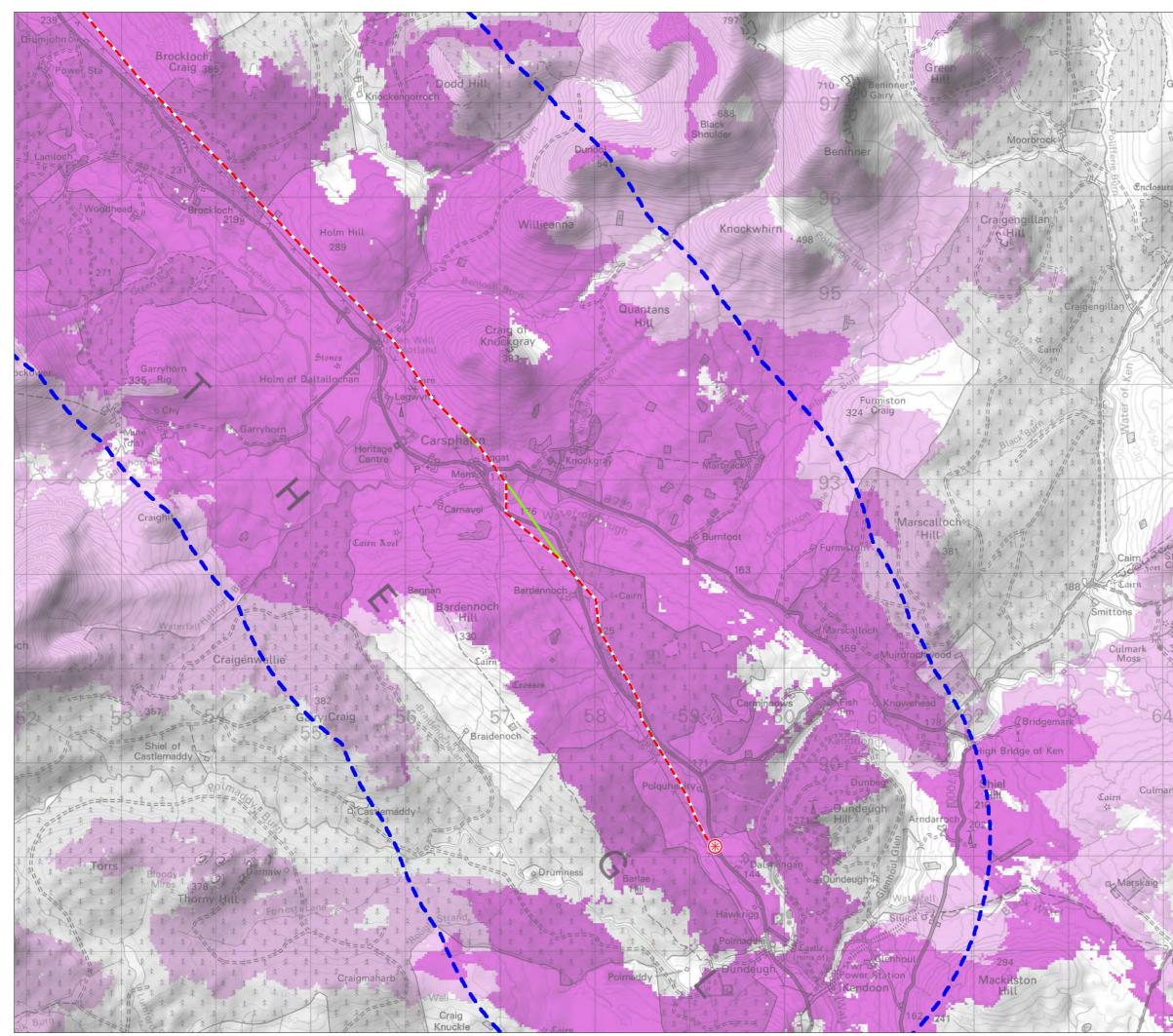
© Crown Copyright , All rights reserved. 2013 Licence Number 0100031673. And Contains Ordnance Survey Data. © Crown Copyright and Database Light (2013)






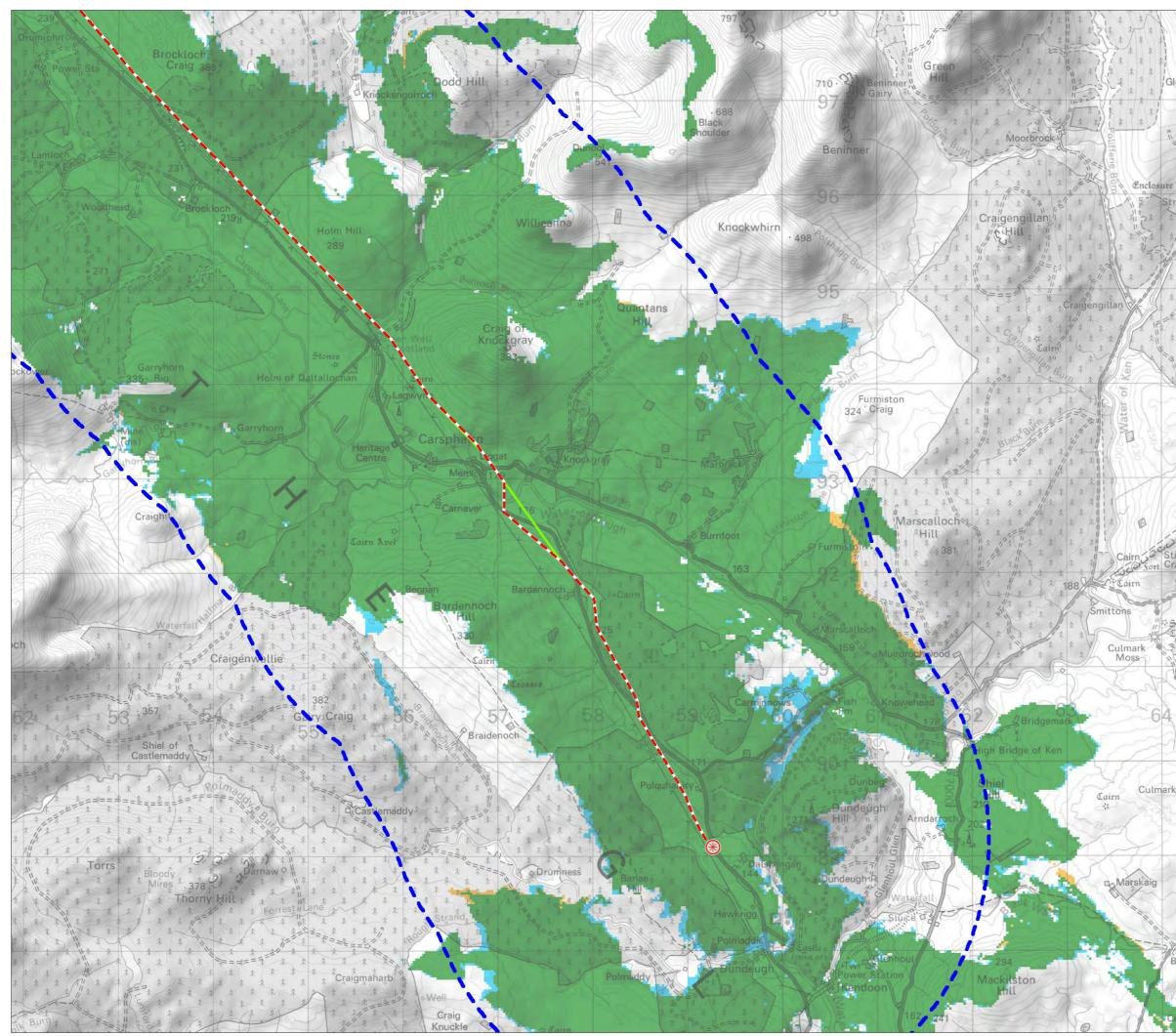
© Crown Copyright, All rights reserved. 2013 Licence Number 0100031673






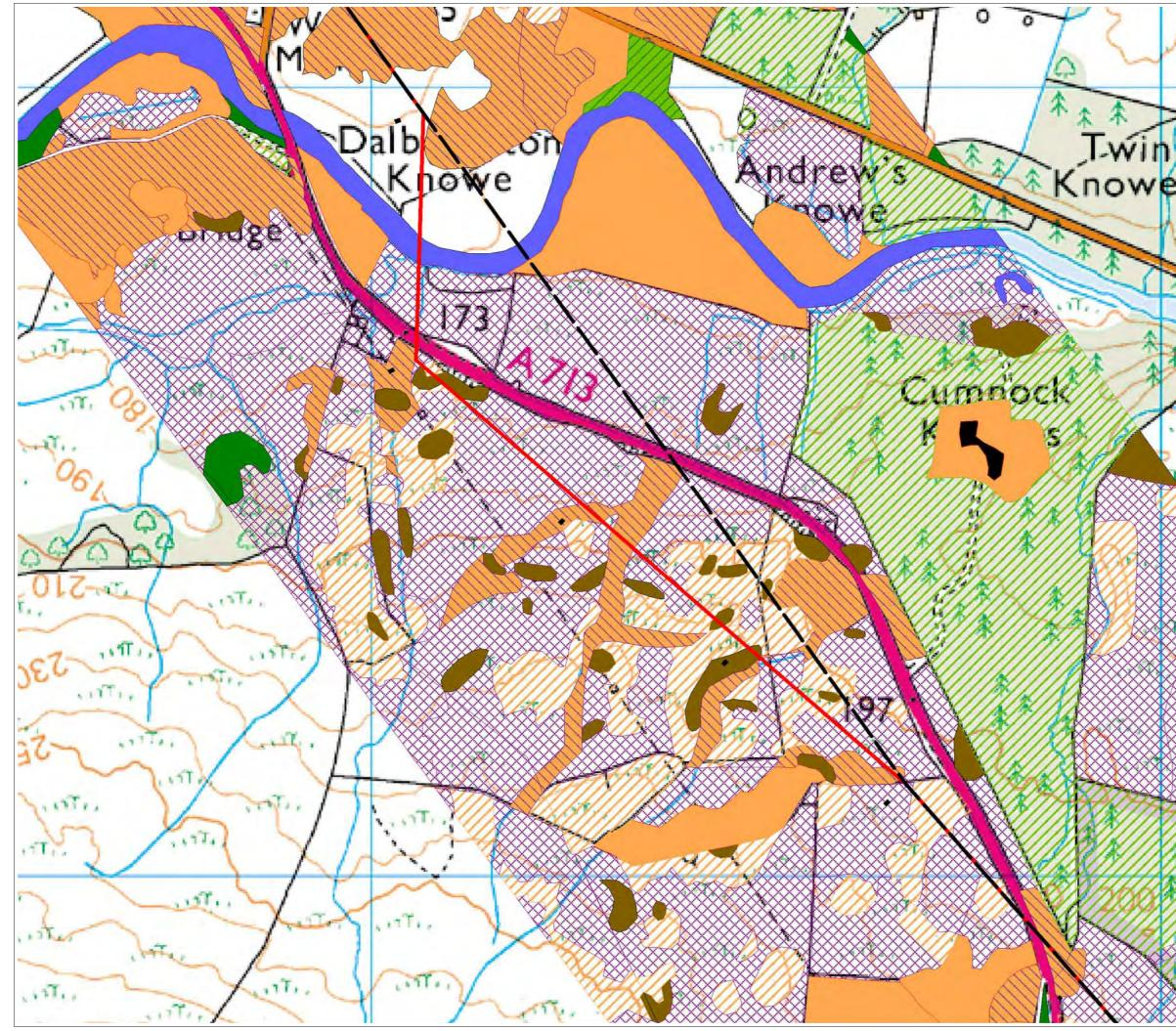
© Crown Copyright, All rights reserved. 2013 Licence Number 0100031673





© Crown Copyright, All rights reserved. 2013 Licence Number 0100031673





© Crown Copyright, All rights reserved. 2013 Licence Number 0100031673





drawing title

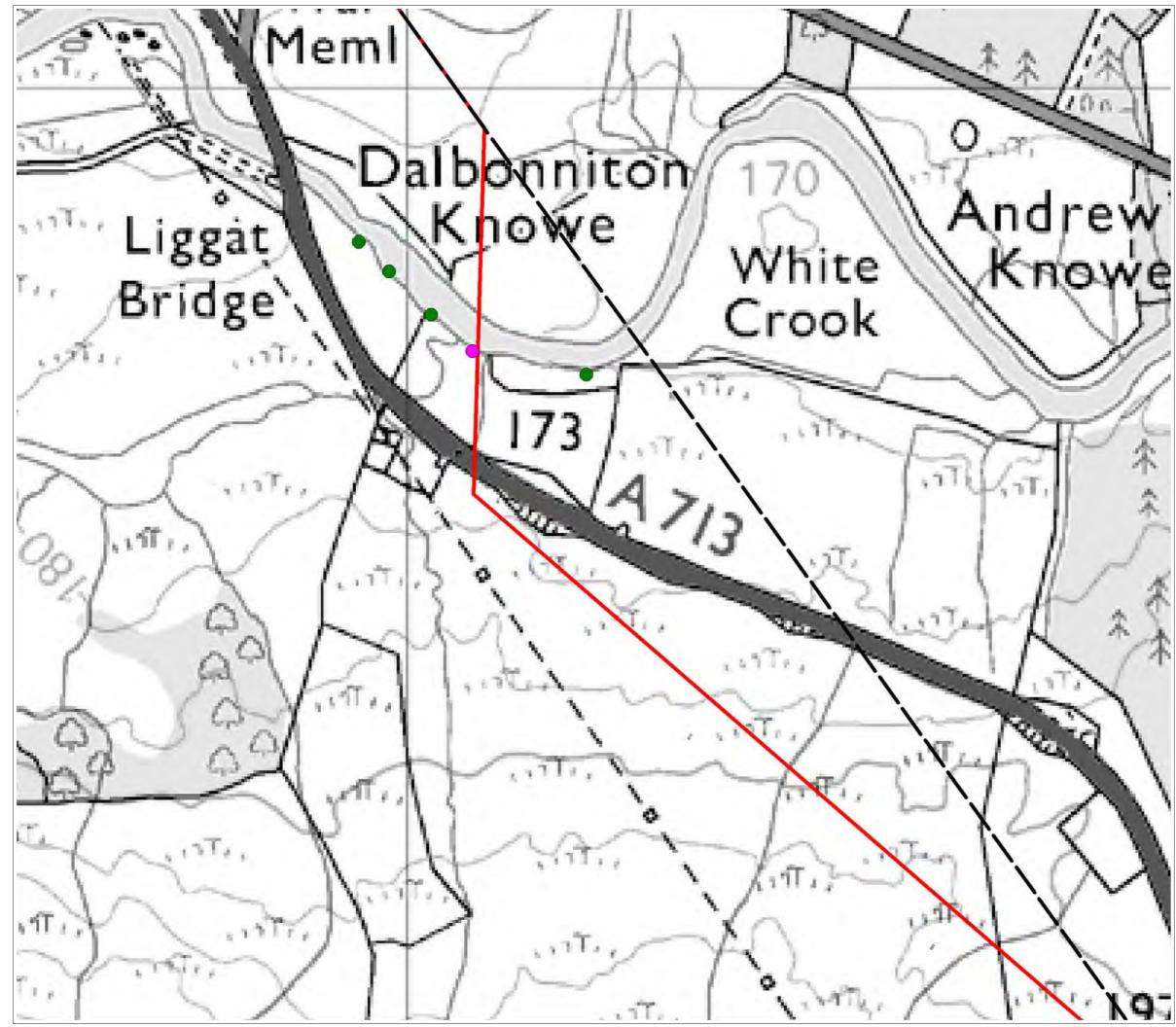
#### Plan EDP 8: **Revised Proposed Route at** Bardennoch and Habitats

date drawing scale


07 JANUARY 2013 drawn by TB EDP 1587/29 1:5,000 @ A3

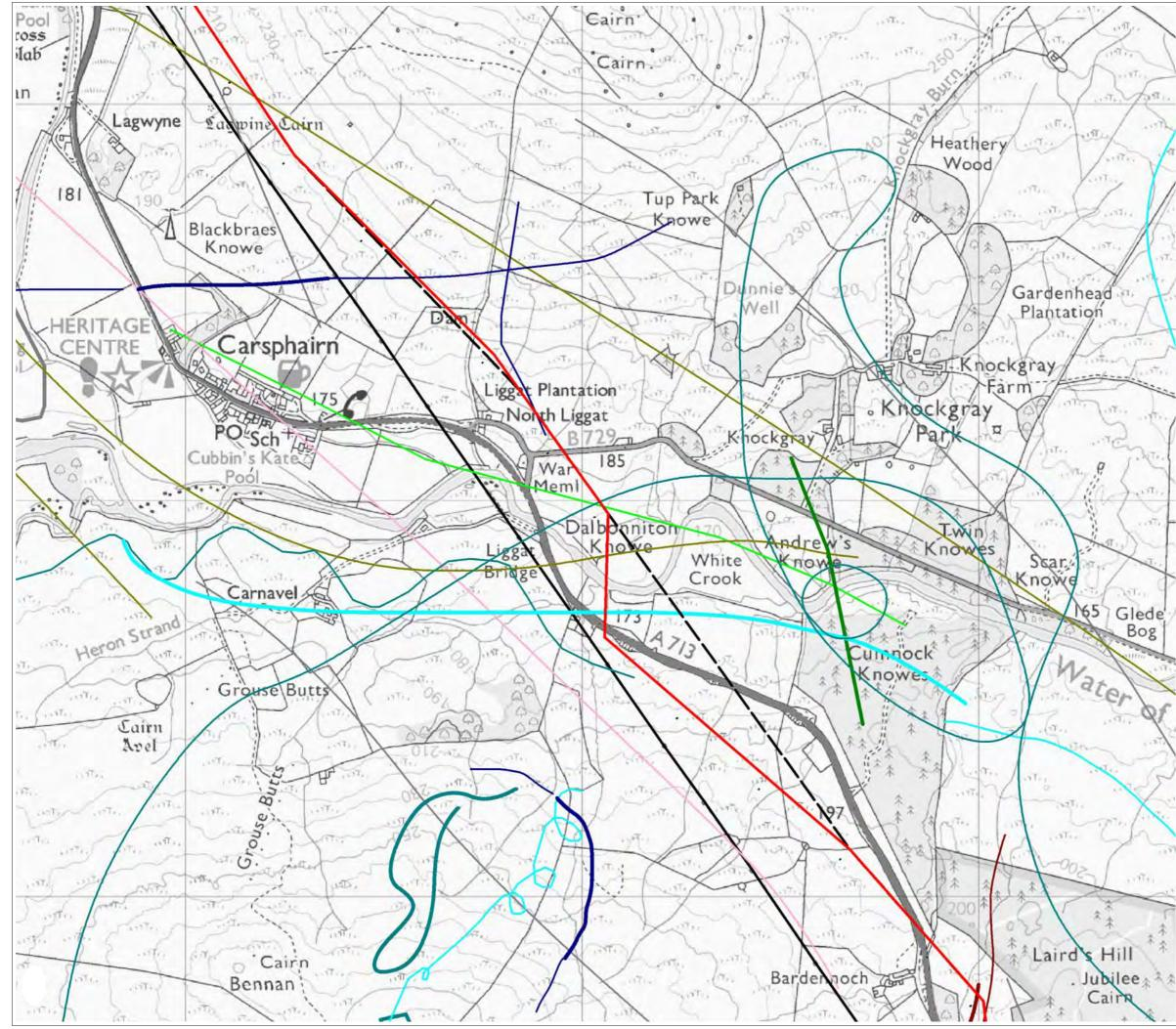
checked

СM

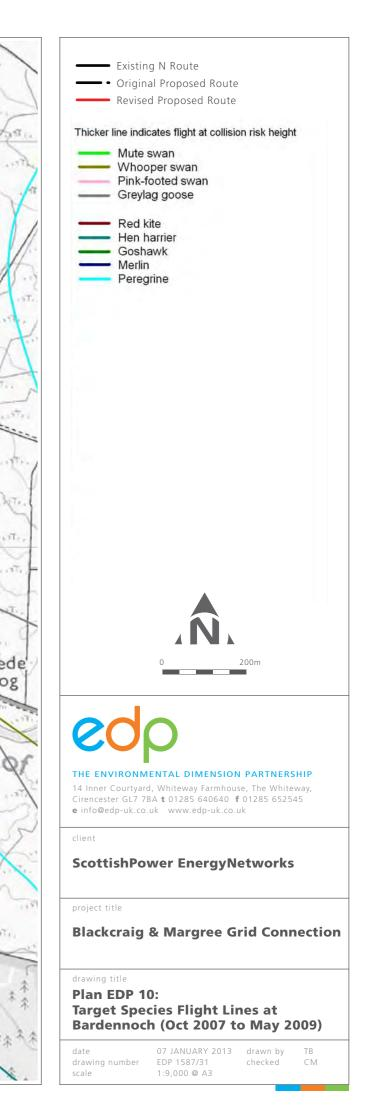


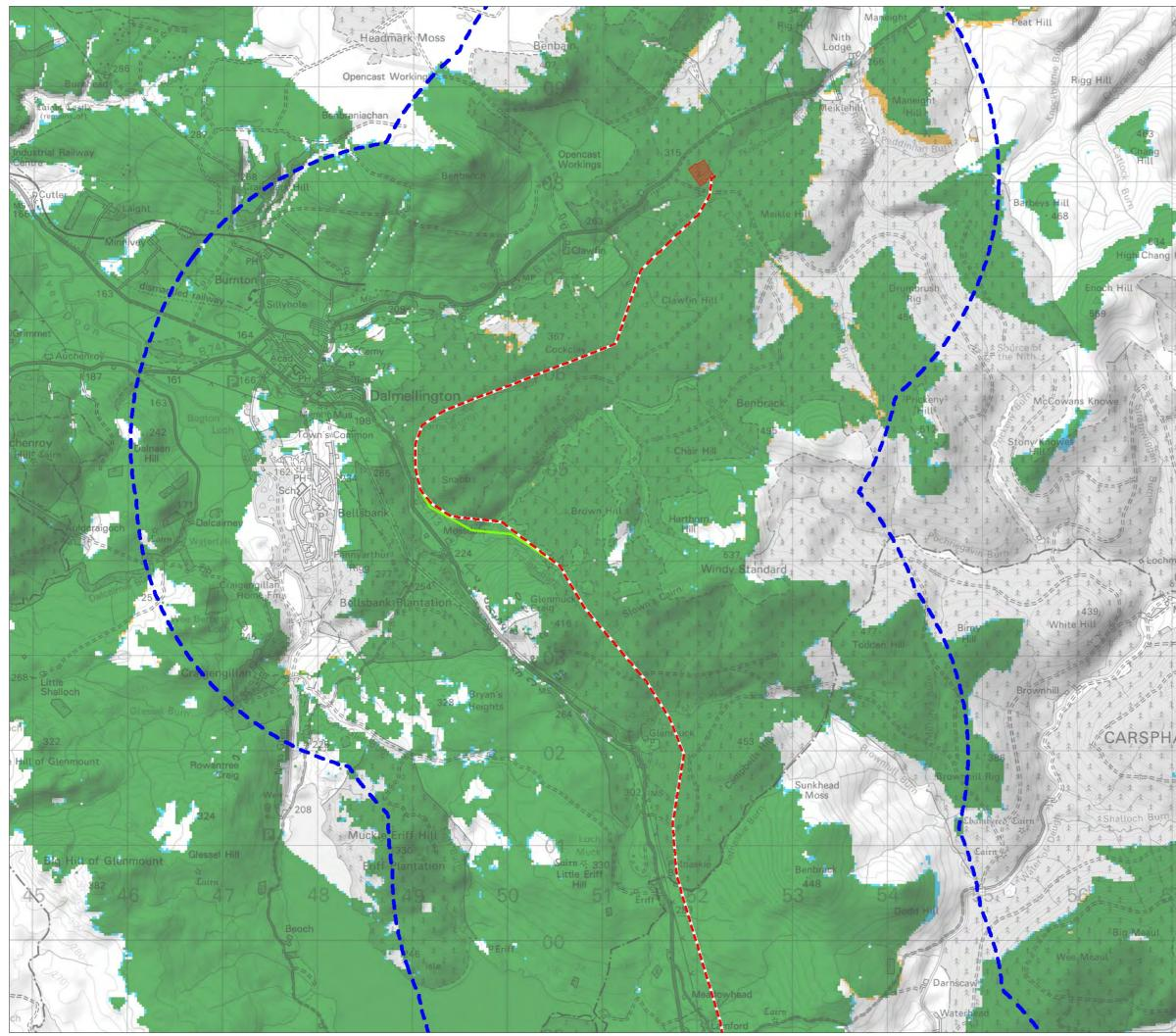
© Crown Copyright, All rights reserved. 2013 Licence Number 0100031673






© Crown Copyright, All rights reserved. 2013 Licence Number 0100031673





© Crown Copyright, All rights reserved. 2013 Licence Number 0100031673









#### THE ENVIRONMENTAL DIMENSION PARTNERSHIP

14 Inner Courtyard, Whiteway Farmhouse, The Whiteway, Cirencester GL7 7BA t 01285 640640 f 01285 652545 e info@edp-uk.co.uk www.edp-uk.co.uk

client

## ScottishPower EnergyNetworks

project title

Blackcraig & Margree Grid Connection

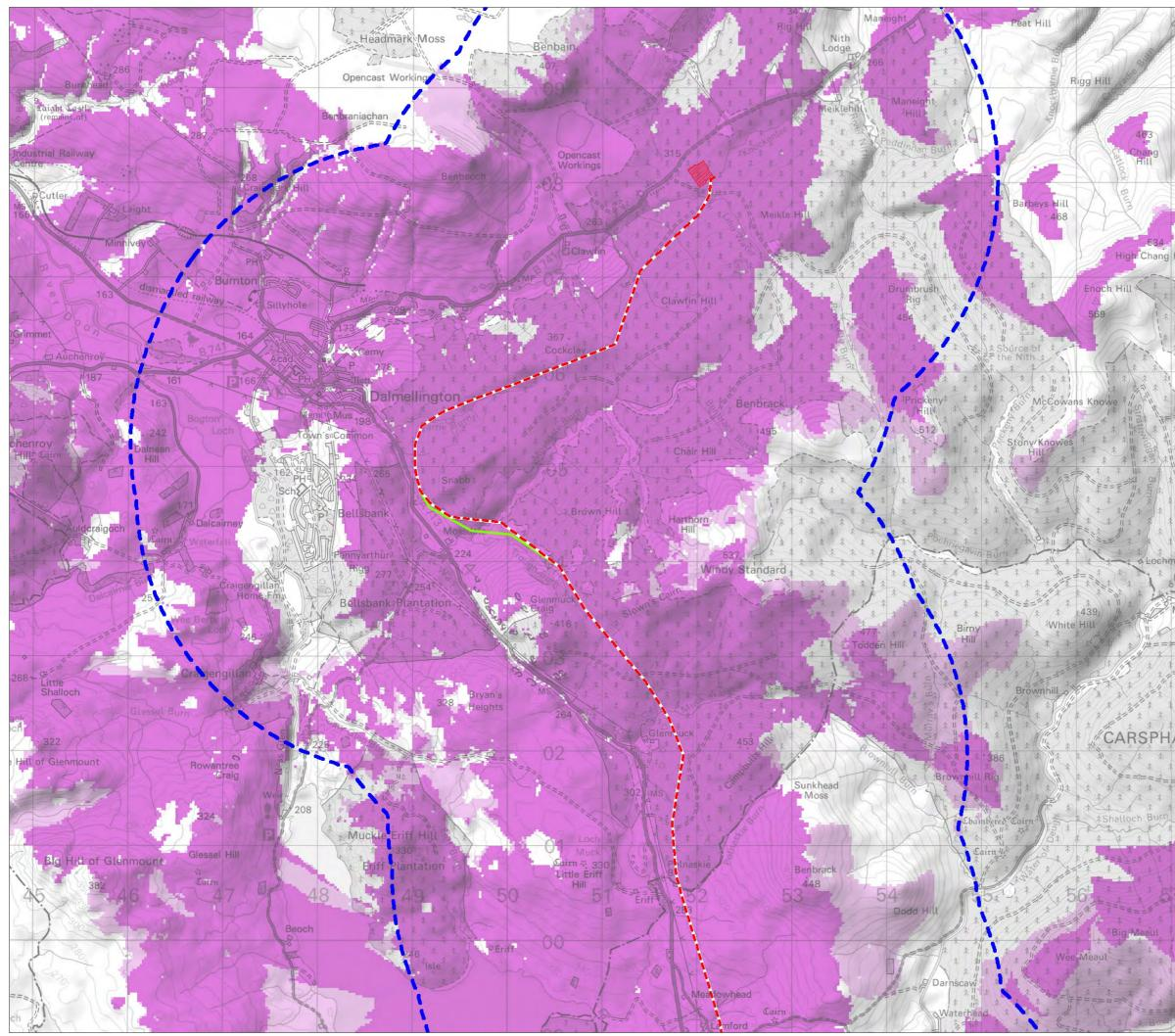
drawing title

#### Plan EDP 11: Comparative Theoretical Visibility, Mossdale

date drawing number scale


07 JANUARY 2013 drawn by TB EDP 1587/10a checked CM nts





© Crown Copyright, All rights reserved. 2013 Licence Number 0100031673





Blackcraig & Margree Grid Connection


drawing title

Plan EDP 12: Theoretical Perceptibility, Mossdale

date drawing number scale

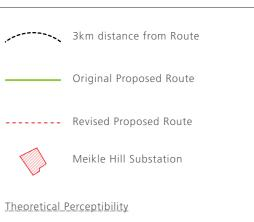
07 JANUARY 2013 drawn by TB EDP 1587/12a checked CM





© Crown Copyright, All rights reserved. 2013 Licence Number 0100031673





Theoretical perceptibility of Original Proposed Route **only** 



Theoretical perceptibility of Revised Proposed Route **only** 

Theoretical perceptibility of **both** Original and Revised Proposed Routes





#### THE ENVIRONMENTAL DIMENSION PARTNERSHIP

14 Inner Courtyard, Whiteway Farmhouse, The Whiteway, Cirencester GL7 7BA t 01285 640640 f 01285 652545 e info@edp-uk.co.uk www.edp-uk.co.uk

client

## ScottishPower EnergyNetworks

project title

Blackcraig & Margree Grid Connection

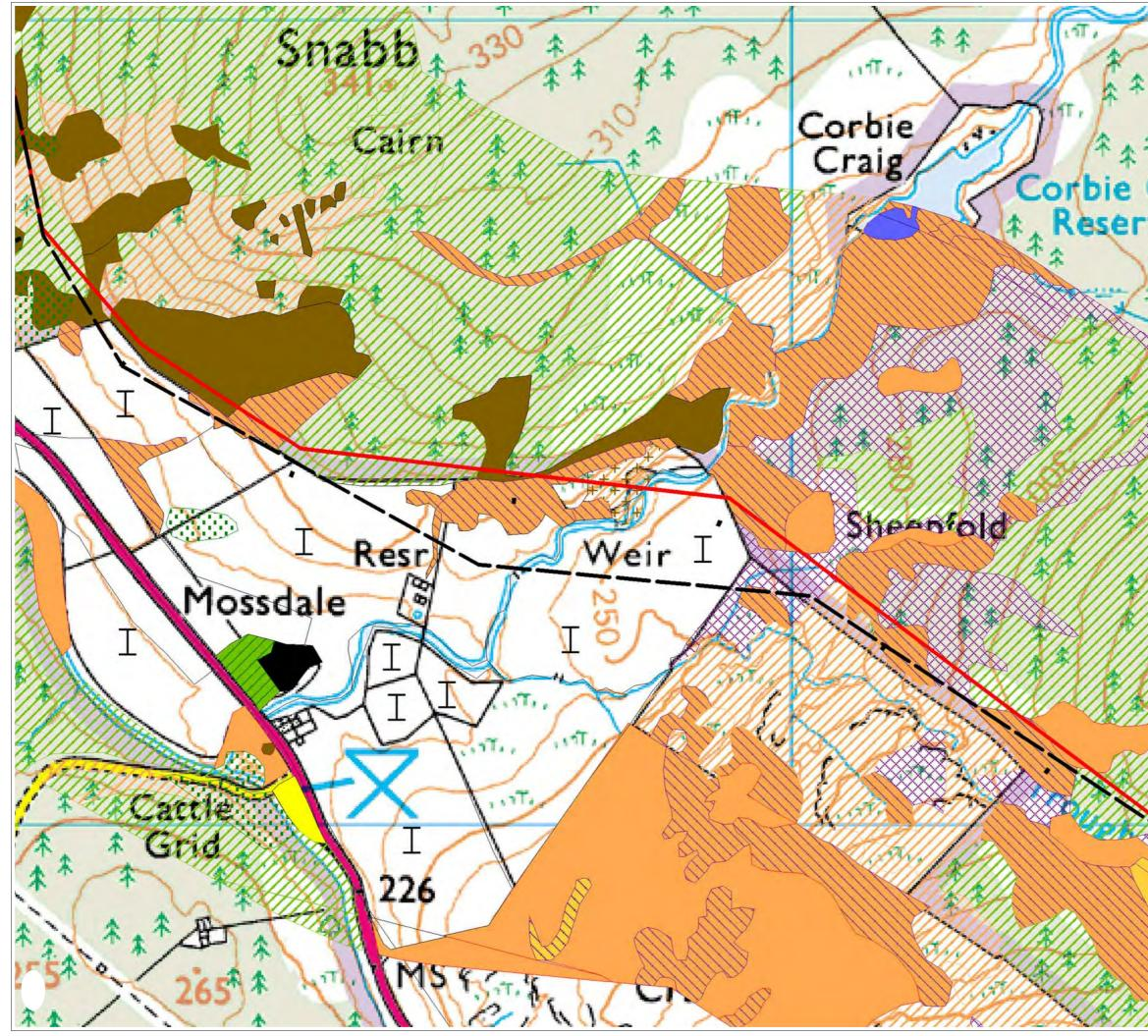
drawing title

Plan EDP 13: Comparative Perceptibility, Mossdale

date drawing number scale

07 JANUARY 2013 drawn by TB EDP 1587/14a checked CM





<sup>©</sup> Crown Copyright, All rights reserved. 2013 Licence Number 0100031673

