

T ROUTE REBUILD PROJECT CONSULTATION FEEDBACK REPORT



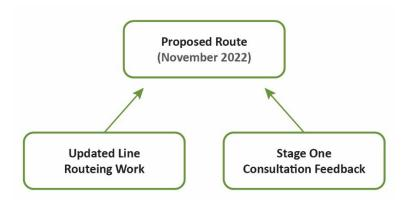
NOVEMBER 2022

Background

- 1.1. Due to the age of the existing overhead line, SP Transmission plc needs to rebuild approximately 13.5km of the existing 132kV steel tower connection (known as 'T Route'), which extends between 'AK Route' north of Annan to the shared license boundary with National Grid Energy Transmission (NGET) in the Solway Firth, south-east of Gretna.
- 1.2. There are three main elements to the project:
 - ☐ Construction of 13.5km of new wood pole overhead line using mainly single wood pole supports of the Trident design;
 - ☐ Dismantling and removal of a section of 13.5km of existing steel lattice tower line; and
 - Construction of a new terminal steel lattice tower near Annan and two new towers near Gretna.
- 1.3. Together these elements are referred to as the T Route Rebuild Project.
- 1.4. Following the design development process, SP Transmission plc will apply to Scottish Ministers for consent for the T Route Rebuild Project. This is for consent to install and keep installed the overhead electricity line. SP Transmission plc will also apply for deemed planning permission for the line and associated works, under Section 57(2) of the Town and Country Planning (Scotland) Act 1997 ('the 1997 Act').

Purpose of the Report

- 1.5. Having presented the preferred route at the start of the Stage One Consultation, the purpose of this report is to show how SP Transmission plc has reviewed the design and established the 100m wide proposed route following consideration of:
 - Ongoing technical line design by SP Transmission plc's engineers; and
 - Feedback from the Stage One Consultation.

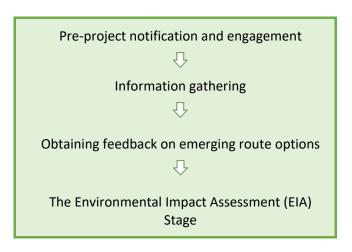


- 1.6. The proposed route is the subject of the Stage Two Consultation.
- 1.7. The report is set out as follows:

Section 1 - Introduction
Section 2 - Technical Review of Preferred Route
Section 3 - Stage One Consultation Process and Feedback
Section 4 – Revised Project Proposal
Conclusions and Next Steps

SP Transmission plc's Approach to Consultation

- 1.8. In Scotland, there is no formal pre-application requirement for consultation in seeking section 37 consent/ deemed planning permission. However, SP Transmission plc attaches great importance to early engagement in advance of such applications being made (the pre-application stage). This is to ensure that all parties with an interest in the T Route Rebuild Project continue to have access to current information and are able to shape and inform the proposals as they develop during the pre-application stage. It also provides consultees with an early understanding of the likely programme for the application, which will help ensure that they are able to engage effectively and in a timely manner as the project progresses.
- 1.9. By building on this stakeholder engagement, SP Transmission plc ensures that individual relationships with relevant local authorities and statutory consultees remain strong by maintaining good lines of communication. This is an ongoing process which influences and shapes the company's approach to the project and to consultation.
- 1.10. SP Transmission plc's approach to stakeholder engagement for major electrical infrastructure projects is outlined in section 2.3 of their document 'The Approach to Routeing and Environmental Impact Assessment' 1. This document sets out the following four key stages in the consultation process:



Pre-project Notification and Engagement

1.11. Early and proactive engagement enables the views of consenting bodies, planning authorities, and statutory consultees to inform project design, and both their advice on routeing and

¹ Scottish Power Energy Networks (2015) Approach to Routeing and Environmental Impact Assessment

assessment methodologies and their suggestions for engaging with other interested parties and local communities to be taken into account. It also provides consultees with an early understanding of the likely programme to submission of the application for consent, which assists in ensuring that they are able to engage effectively and in a timely manner as the project progresses.

Information Gathering

1.12. To inform the routeing stage, information on relevant environmental and planning considerations within the project study area is requested from statutory consultees and other relevant organisations such as the Royal Society for the Protection of Birds and local Wildlife Trusts. In conjunction with this, or in parallel, consultation may be undertaken to gather feedback on proposed data gathering techniques (such as seasonal bird surveys) for comparing route options.

Obtaining Feedback on Emerging Route Options (this stage)

- 1.13. Different methods are used to gather feedback on emerging project details, depending on the size and characteristics of the project. This often includes discussion of any alternative routes which are being considered. For larger projects such as this, these alternatives are set out in SP Transmission plc's 'T-Route Rebuild Routeing and Consultation Document' which is issued to statutory consultees and made available on SP Transmission plc's website. Its availability to the public is advertised in the press.
- 1.14. Local exhibition(s) and/or public meetings may also be arranged, with supporting flyers/ leaflets and/ or feedback forms to aid people's understanding of the project in order to get feedback on the routeing process. Where face to face events are not possible, SP Transmission plc looks to virtual methods of informing consultation and gathering feedback from stakeholders such as project specific websites to host virtual consultations to share relevant information. SP Transmission plc's approach to consulting on major electrical infrastructure projects is to consult on a series of route options clearly indicating a preferred route, setting out the reasons for the other route options being discarded. These consultations are aimed at everyone with a potential interest, including key stakeholders involved in the planning process, communities and landowners.
- 1.15. For this project, although the covid regulations no longer apply, SP Transmission plc are not holding an in-person event. This is because during the first stage of consultation only four feedback responses were received from members of the public within the local community and the Community Councils did not express a wish to engage in an online live discussion. Over 200 properties were also letter dropped and the consultation was promoted in the local press. Due to the very limited response received, the company consider that an in-person event is not necessary.

The EIA Stage

- 1.16. The results of stakeholder engagement are taken into consideration and used to confirm the 'proposed route' for progression to EIA.
- 1.17. The main purpose of the EIA is to identify the significant effects arising from a project. Further consultation is carried out during the EIA stage, including additional information gathering, and the preparation of a publicly available Scoping Report which accompanies a 'Request for a Scoping Opinion' to the consenting authority as to the information to be provided in the EIA Report/ Environmental Statement (ES), including the proposed assessment methodologies. Feedback received at this stage also informs the development of appropriate mitigation

² Scottish Power Energy Networks (June 2022) T Route Rebuild Project Routeing and Consultation Document

strategies as the EIA process is progressed. Reference is made to any relevant legislation, industry standards and good practice guidance. Further public engagement is also undertaken as necessary and in accordance with EIA good practice. In accordance with the relevant consenting requirements in Scotland, England and Wales, the EIA Report/ ES is consulted upon by the determining authority as an accompanying document to the application for consent.

Background

- 2.1. The Stage One Consultation ran for 30 days between the 11 July and the 9 August 2022. The consultation was carried out virtually in accordance with the Electricity Works (Miscellaneous Temporary Modifications) (Coronavirus) (Scotland) Regulations April 2020 (with amendments in 2022), covering pre-application consultations for public events.
- 2.2. The following project website was set up for the T route Rebuild Project: https://www.spenergynetworks.co.uk/pages/trouterebuild.aspx
- 2.3. In accordance with the pre-project notification and engagement, and information gathering stages, SP Transmission plc engaged with statutory and non-statutory consultees at an early stage in the development of the project. Due to the proximity of the T Route Rebuild Project to the English border south of Gretna, English statutory and non-statutory consultees were also consulted as there may be potential for some effects within these authority areas.
- 2.4. Statutory stakeholders include:

Allerdale Borough Council	Historic England
Carlisle City Council	Historic Environment Scotland
Cumbria County Council	Natural England
Dumfries and Galloway Council	NatureScot
Eden District Council	Scottish Environment Protection Agency (SEPA)
Environment Agency	Scottish Government ECU

- 2.5. A full list of all statutory and non-statutory consultees and a copy of the email and plan sent to them on 11th July 2022 can be found at Appendix A.
- 2.6. The preferred route shown in Figure 1 was presented and information on relevant environmental and planning considerations within the routeing study area was requested from these consultees. At the same time, consultations were carried out to gather feedback on proposed data gathering techniques (such as seasonal bird surveys).

Stage One Consultation

2.7. Prior to the consultation starting, to ensure all residents and stakeholders potentially affected by the proposals were consulted, SP Transmission plc defined a consultation zone for the purposes of a leaflet drop in June 2022, prior to the Stage One Consultation. This zone is shown in Figure 2. It includes all residential and business addresses within 200m either side of the existing T Route to be dismantled and properties within 200m of the preferred route.

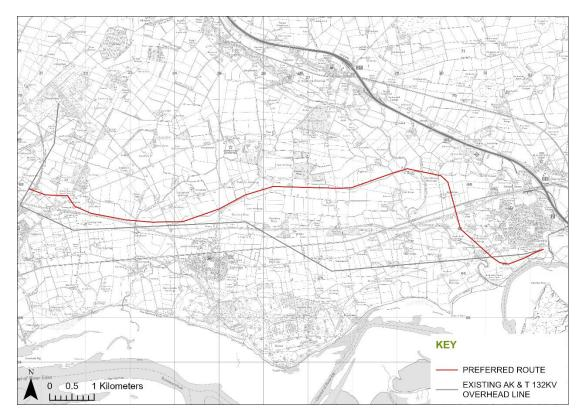


Figure 1: The Preferred Route

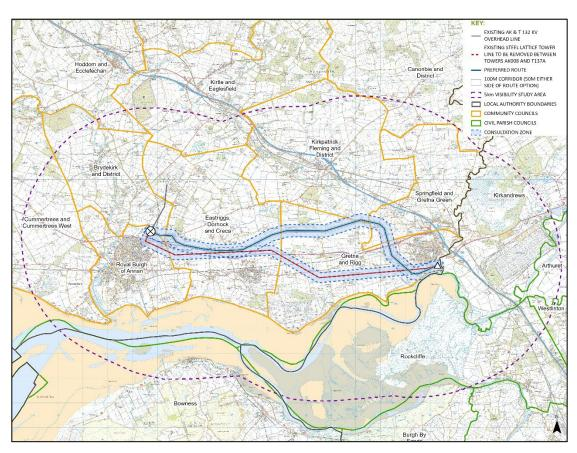


Figure 2: Consultation Zone for Leaflet Drop

- 2.8. Using OS AddressBase Core® data, a total of 279 addresses were sent a copy of the Consultation Information Leaflet summarising, raising awareness of the public consultation and inviting participation. A copy of the leaflet is included at Appendix B.
- 2.9. All community and parish councils located within the 5km of the preferred route were contacted to see if they could assist with advertising the consultation. The email sent out is included at Appendix B. The following community/ parish councils agreed to assist the consultation by displaying a printed consultation information poster on local community notice boards:

Community Councils – Dumfries and Galloway	Town and Parish Councils - Cumbria
Royal Burgh of Annan;	Rockcliffe Civil Parish;
Gretna and Rigg;	Kirkandrews-on-Esk Civil Parish; and
Springfield and Gretna Green;	Westlinton Civil Parish.
Kirkpatrick Fleming and District;	
Hoddom and Ecclefechan; and	
Canonbie and District	

2.10. In addition to the leaflet drop to residences, on 19 May 2022, a consultation letter was also sent to affected landowners informing them of the preferred route and the Stage One Consultation process. A copy of this letter is included at Appendix B.

Advertising

2.11. Prior to the consultation, adverts appeared in local weekly newspapers. These newspapers included:

Publication							
 Annandale Observer (week beginning 4 July 2022) Dumfries and Galloway Online (week beginning 4 July 2022) 							
Copy of Ne	Copy of Newspaper Advert						
New wood pole overhead line between Annan and	T Route Rebuild Project - Public Consultation New wood pole overhead line between Annan and Gretna and removal of existing steel tower line 007Akko						
SP Transmission plc are consulting on a proposed 132 kilovolt overhead line, supported on wood poles, which will replace the existing steel tower line between Annan and Gretna in Dumfries & Galloway, on a different route.	Comments can be sent to the main project mailbox at: TRoute@spenergynetworks.co.uk Or in writing to: TRoute@spenergynetworks.co.uk						

The consultation will run for 30 days between 11th July and 9th August. The project information will remain accessible online and available for download beyond this period. Due to current restrictions relating to Covid-19 no public event is proposed. Instead, the project information can be found online here: https://www.spenergynetworks.co.uk/pages/t routerebuild.aspx

T Route Rebuild Project, Land and Planning Team, SP Energy Networks, 55 Fullarton Drive, Glasgow, G32 8FA

Please note - Comments at this stage are informal and are made to allow SPEN to determine whether changes to the route are necessary. An opportunity to comment formally to the Energy Consents Unit will follow at a later stage in the process following consultation by the Scottish Government once the application is submitted to them.

Scope of the Consultation

- 2.12. The scope of the first stage of pre-application consultation was to invite statutory and non-statutory consultees, the public and local communities to comment on the following:
 - ☐ The preferred route for the connection;
 - Any of the alternative route options considered during the routeing process; and
 - Any other issues, suggestions or feedback for SPEN to consider.
- 2.13. The work and documents published on the project website as part of the Stage One Consultation are listed below:

Stage One Consultation Documents Published on Project Website

- A Routeing and Consultation Document describing the project (including the need case) and the work undertaken in arriving at the preferred route, including the identification and comparative appraisal of several 100m wide route options based on a series of environmental, technical and economic considerations, together with the reasons for the selecting the preferred route.
- □ A leaflet setting out frequently asked questions. A copy of the leaflet is included at Appendix B.
- □ Presentation boards providing more information on the need for the project, the route selection and appraisal process and explaining how people can provide feedback or raise concerns about the project. A copy of the boards is included at Appendix C.
- A poster with assistance from local community councils in Dumfries and Galloway and parish councils in Cumbria explaining the project and the consultation was displayed on public notice boards with a news release displayed on community/ parish council social media pages and also on the ScottishPower Twitter and Facebook sites. A copy of the poster is included at Appendix D.

2.14. Community and Parish Councils and planning committees were emailed on the first day of consultation, to invite them to visit the website and provide any feedback. Community Councils were offered the opportunity to participate in a live online discussion. The emails are shown in Appendix E.

Summary of Feedback

- 2.15. There were four written comments received from members of the public of which two related to concerns about the scheme.
- 2.16. Comments were also received from NatureScot, Natural England, Historic Environment Scotland, the Galloways Fisheries Trust, Dumfries and Galloway Council, Transport Scotland, Scotlish Forestry, Network Rail, British Telecom and the Coal Authority.
- 2.17. The full list of responses is provided at Appendix F.
- 2.18. Most of the comments relate to concerns about impacts on the environment.

Environment

- 2.19. Statutory consultees raised concerns about potential impacts on the designated sites associated with the Solway Firth but noted that these could be avoided through careful design and the implementation of appropriate construction techniques and timing of the works. The comments also acknowledged that preferred route avoids the Solway Firth Goose Management scheme and that woodland had been avoided wherever possible.
- 2.20. Other comments from statutory consultees related to archaeological and historic assets and the need to protect both designated and undesignated sites and their setting. The Battle of Sark Inventory battlefield was of particular concern, although it was recognised that the replacement of towers by a wood pole overhead line would be a small improvement in terms of the setting of the battlefield.
- 2.21. Concerns were also raised about the potential impact of construction activities on water quality, habitats, and fish populations and the need to ensure that adequate consultation takes place to consider how best to protect the watercourses along the route.
- 2.22. A comment was received from a member of the public about the potential impact on mature trees along a section of the dismantled railway line at the western end of the route. The respondent suggested that an alternative connection to tower AK005 would avoid the loss of mature trees, including beech and Scots pine. It would also allow three additional towers to be removed.

Socio Economic

2.23. A written concern was raised by a member of the public about the potential impact on farmland.

Choice of Technology

2.24. Written feedback from a member of the public included a concern about whether wood poles would withstand the prevailing weather conditions, and a suggestion that the connection should be placed underground.

Transport and Construction

2.25. Comments focussed on the crossing of the A75 trunk road and potential increase in traffic on the trunk road network.

Appraisal of Feedback

- 2.26. The number of public responses both written and during the online session was very limited.
- 2.27. Most of the respondents' concerns relate to the construction phase and are addressed through the provision of appropriate and agreed mitigation measures during construction.
- 2.28. In considering the feedback, SP Transmission plc and the environmental team considered whether changes needed to be made to the preferred route. This exercise followed the same approach for identifying and evaluating route options as set out in the Routeing and Consultation Document (June 2022). The appraisal focussed on the western end of the route and considered a series of localised criteria including proximity to individual dwellings. This exercise resulted in a change to the preferred route north of Annan, with the route now connecting into tower AK005 to the east of the dismantled railway line. This alignment avoids crossing the wooded corridor along the dismantled railway line. It also allows the removal of towers AK006 AK008.
- 2.29. The optioneering and appraisal exercise is set out in the following section of this report.

Background

- 3.1. As explained in Section 2 (paragraph 2.22), SP Transmission plc received a written comment from a local resident expressing concern about the alignment of the western end of the preferred route to the west of the disused railway line north of Annan, which would require the removal of several mature trees. The respondent requested that consideration be given to the identification of options to avoid this vegetation loss.
- 3.2. In response to this feedback, the company have reviewed and amended the western end of the preferred route and developed an alternative connection into tower AK005. This avoids crossing the dismantled railway line and the need to remove the associated mature trees.
- 3.3. The area under consideration and the preferred route which was the focus of the Stage One Consultation are shown in Figure 3.

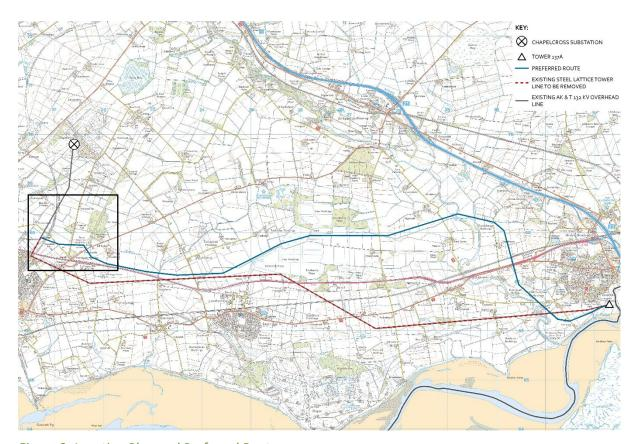


Figure 3: Location Plan and Preferred Route

Approach

- 3.4. The approach to the options identification and appraisal follows the methodology outlined in SP Energy Networks' Routeing and Consultation Document (June 2022), which in turn takes cognisance of the Holford Rules³.
- 3.5. In summary, in accordance with the Holford Rules 1 and 2, the process of selecting route options involved the avoidance wherever possible of areas of high environmental value. These

³ It is generally accepted across the electricity industry that the guidelines developed by the late Lord Holford in 1959 known as the 'The Holford Rules', should continue to be employed as the basis for routeing high voltage overhead lines.

- areas include areas of natural and cultural heritage value typically designated at a national, European or international level as these are afforded the highest levels of policy protection.
- 3.6. Consideration was given to Holford Rule 3 which states that, other things being equal, the most direct route should be selected.
- 3.7. Holford Rules 4 to 6⁴ were also applied. These relate to the general 'fit' of the overhead line within the landscape as follows:

The Holford Rules
Avoid the higher ground, ridges and skylines (Holford Rules 4 and 5).
Follow the grain of the landscape, running within valleys, in parallel with woodland edges, field boundaries etc. wherever possible.
Use woodland and landform as a backdrop to the line, or as a foreground screen (Holford Rule 4).
Minimise the number of crossings of linear features (e.g., roads and rivers), and when appropriate cross at a perpendicular angle.
Protect existing vegetation, including woodland and hedgerows, and safeguard visual and ecological links with the surrounding landscape (Holford Rule 5).
Avoid creating a wirescape with existing infrastructure (Holford Rule 6).
Avoid residential areas as far as practicable, including individual properties which could be adversely affected.

Alternative Route Options

- 3.8. Following the guidance in the Holford Rules, three route options were identified and are shown in Figure 4. Each of these options comprises two sub-options associated with a connection either to tower AK004 or tower AK005. A connection to tower AK005 would require a replacement angle tower to allow the transition from wood pole support structures to towers, whilst a connection to tower AK004 could be made directly.
- 3.9. All the options shown in Figure 4 are within the routeing study area identified in SP Energy Networks' Routeing and Consultation Document (June 2022).

⁴ Holford Rule 7 relates to urban areas and is not relevant to this project.

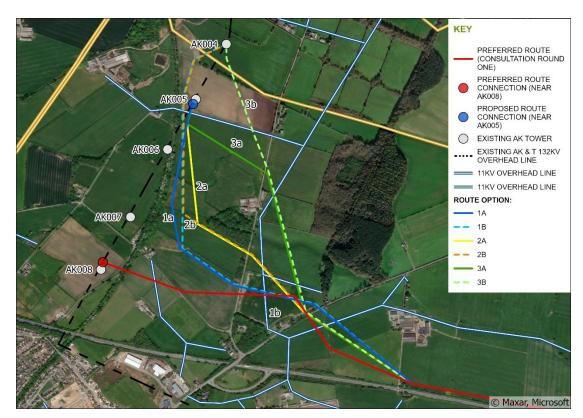


Figure 4: The Preferred Route and the Route Options Identified in Response to the Stage One Consultation Feedback

Preferred Route

- 3.10. The preferred route, which was the subject of the Stage One Consultation, starts at a connection with tower AK008 and crosses the wooded corridor of the dismantled railway line north of Annan. It continues in a broadly easterly direction through the farmland which lies between the properties of Woodside Park and Bellsprings. It then turns to a south-easterly direction and passes between the two Morningside properties and Gillwood, before obliquely crossing the open fields to the south-west of Woodhead and aligning broadly parallel to the A75.
- 3.11. Approximately 800m² of mature vegetation including six mature trees along railway corridor would have to be removed to allow for construction and ongoing management of the wayleave corridor. In crossing the former railway line, the presence of a new overhead line would also affect the views experienced by users of an unnamed road, which runs close to the dismantled railway line and provides cycle and pedestrian access to the countryside from Windermere Road on the north side of Annan.

Option 1:

3.12. Option 1a starts at a connection with a new angle tower close to tower AK005. Tower AK005 would be removed as part of the new overhead line. From here it runs in a southerly direction following a broadly parallel alignment east of the former railway line to an area of rough grassland to the rear of Bellsprings. It then turns to a south-easterly alignment to follow a field boundary hedgerow, passing between the two Morningside properties and Gillwood, before obliquely crossing the open fields to the south-west of Woodhead and joining the route of Options 2 and 3 close to the A75 as shown in Figure 5.

- 3.13. Option 1b starts at a connection with tower AK004 and runs west for a short distance before turning south and following the eastern side of the dismantled railway line to join the route of Option 1a.
- 3.14. The length of Option 1a is approximately 1.9km and Option 1b is 2.2km.

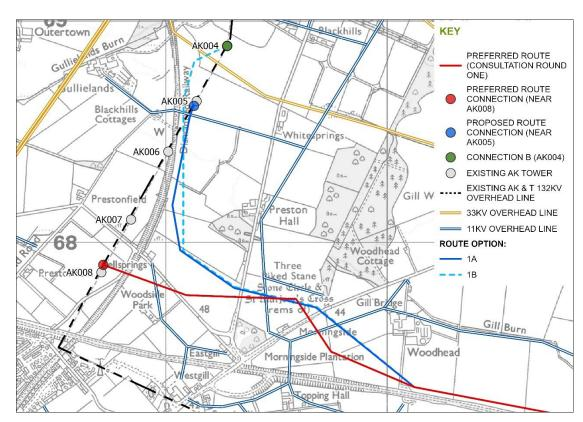


Figure 5: Route Options 1a and 1b

Option 2:

- 3.15. Option 2a starts at a connection with a new angle tower close to tower AK005 (which would be removed). It follows a broadly southerly alignment crossing the open fields to the west of Preston Hall Farm before turning to the south-east to run broadly parallel to the south side of the block of woodland close to the farm. It continues on a south-westerly alignment through the farmland passing between the two Morningside properties and Gillwood, before obliquely crossing the open fields to the south-west of Woodhead and joining the route of Options 2 and 3 close to the A75 as shown in Figure 6.
- 3.16. Option 2b starts at a connection with tower AK004 and runs west for a short distance before turning south and following a broadly parallel alignment east of the former railway line to an area of rough grassland west of Preston Hall Farm. It then turns to a south-easterly alignment to join the route of Option 2a.
- 3.17. The length of Option 2a is approximately 1.8km and Option 2b is 2.2km.

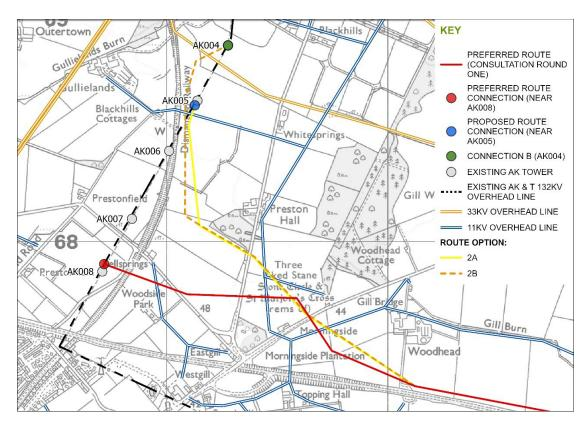


Figure 6: Route Options 2a and 2b

Option 3:

- 3.18. Option 3a starts at a connection with a new angle tower close to tower AK005 (which would be removed). It follows a south-easterly alignment, crossing the open fields to the west of Preston Hall Farm. North of the farm it turns to a more southerly direction and obliquely crosses the open fields between Preston Hall and Gill Wood. At the B6357 between the two Morningside properties and Gillwood, it turns back to a south-easterly alignment before obliquely crossing the open fields to the south-west of Woodhead and joining the route of Options 1 and 2 close to the A75 as shown in Figure 7.
- 3.19. Option 3b starts at a connection with tower AK004 and runs in a south-westerly direction across the open fields west of the three Whitesprings properties before joining the route of Option 3a close to Preston Hall Farm.
- 3.20. The length of Option 3a is approximately 1.8km and Option 3b is 1.9km.

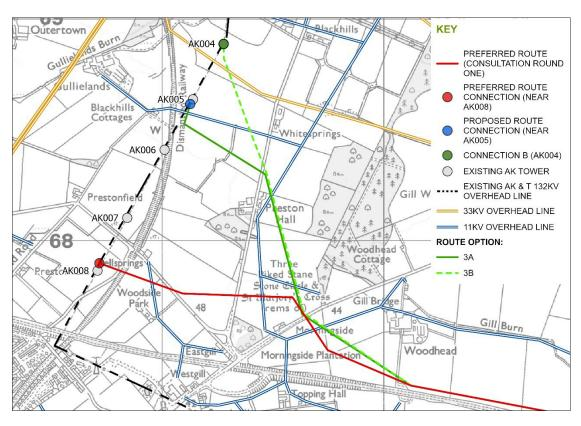


Figure 7: Route Options 3a and 3b

Route Appraisal

3.21.	object propos profes	g identified a series of route options/sub-options, these were then appraised with the ive of examining each route in a comparable and transparent way to identify the sed route for stage two of the consultation. The proposed route was identified using sional judgement, informed by both desk studies and field work, and also reflecting the d Rules. The process sought to:
		Comply with Section 9 of the Electricity Act which requires a licence holder to 'identify technically feasible and economically viable routes for electrical overhead lines that meet the technical requirements of the electricity network and cause, on balance, the least disturbance to the environment and the people who live, work and enjoy recreation within it'.
		Continue to reflect SP Energy Network's routeing approach, which is based on the premise that the most likely effect of an overhead line is visual but this can be limited by careful routeing.
		Continue to reflect the Holford Rules.
		Draw out distinctions between the routes to enable the relative strengths and weaknesses of each to be identified.
		Protect existing vegetation, including woodland and hedgerows, and safeguard visual and ecological links with the surrounding landscape (Holford Rule 5).
3.22.	Whilst for mo fewer	ition, Holford Rule 3 states that 'other things being equal choose the most direct line'. this rule primarily relates to avoiding sharp changes in direction, and therefore the need are visually intrusive angle poles/ towers, choosing the most direct route may result in adverse effects, than a longer, less direct route (taking due consideration of other aints)'.
	Appr	aisal Criteria
3.23.		oute options were comparatively appraised under the following topics as these were ered to be potential differentiators:
	□ Le	ength of route;
	☐ La	andscape and visual amenity;
	□ В	iodiversity and geological conservation;
	□ Н	istoric environment;
	□ Н	ydrology and soils; and
	□ T	echnical considerations.
3.24.	Table :	3.1 sets out the results of the appraisal. It should be noted that the names of properties

3.24. Table 3.1 sets out the results of the appraisal. It should be noted that the names of properties referred to in the appraisal are taken from the Ordnance Survey Maps or Bing UK Maps and may not reflect their current names.

Table 3.1: Evaluation of Route Options

Topic Area	Option 1a	Option 1b	Option 2a	Option 2b	Option 3a	Option 3b	Preferred Route
Approximate Length of Route and Number of Angle Poles	1910m	2260m	1770m	2170m	1760m	1860m	Summary: In order of decreasing
Note - All measurements are approximate and measured from the							preference:
centre line of the routeing corridor. It							2a = 3a > 3b > 1a > 2b > 1b
should be noted that if the route is microsited within the routeing corridor, then these measurements could increase or decrease.							Options 2a and 3a are therefore preferred in terms of the length of route.
Landscape	All the route options cross an area of gently rolling arable fields and pastures which become more steeply rolling to the north and by low clipped hedgerows with occasional blocks of woodland. The landscape is classified by NatureScot ⁵ as LCT 170 Coastal Plat 158 Coastal Flats. No designations apply to the landscape, which is considered to have medium-high sensitivity to a new wood p line as overhead lines are already present in the landscape. The broad character of the landscape is therefore not a differential route option is considered in terms of how well it follows the field and hedgerow pattern as this helps to visually integrate a wood p line into the landscape. There is little differentiation between the route options south of the B6357 as they all follow broadly the same alignment across the assessment below therefore focusses on appraising the options to the north of this road. All the options would require the removal of a very small number of trees but this would be very localised and would not affect amenity so is not a differentiator in landscape terms. Tree removal from an ecological perspective is considered under Bio Geological Conservation.					as LCT 170 Coastal Plateau and LCT tivity to a new wood pole overhead efore not a differentiator, but each ally integrate a wood pole overhead time alignment across the fields. The	
	_	scape as they are padly parallel to I railway and	Option 2a obliquopen fields to the Preston Hall Fari Option 2b is aliging parallel to the dirailway.	e west of m whilst ned broadly	Option 3a and 3l cross open fields connections at to and AK005 respondents.	from their owers AK004	Summary: Options 3a and 3b are the least preferred as they do not follow the grain of the landscape.

⁵ NatureScot (https://www.nature.scot/professional-advice/landscape/landscape-character-assessment/scottish-landscape-character-types-map-and-descriptions) digital Landscape Character Types Map and Descriptions

There is little to differentiate	Both options follow the edge of	Option 3a is preferred as it lies	Option 1a, 1b and 2b are
between Options 1a and 1b.	the woodland south of Preston	further from the area of small	marginally preferred over Option
	Hall Farm before obliquely	traditional hedged pastures to	2a as they are aligned more
	crossing the two open fields to	the north-east of the three	closely to the route of the
	the east of the lane leading from	Whitesprings properties and	dismantled railway but there is
	the B6357 to Preston Hall Farm.	follows the grain of the	little to differentiate between
	Option 2b is marginally	landscape north of Preston Hall	them.
	preferred as it follows the grain	Farm slightly more than Option	In order of decreasing
	of the landscape more than	3b and.	preference:
	Option 2a.		1a = 1b = 2b > 2a > 3a > 3b
			Options 1a and 2b are therefore preferred in terms of landscape.

Visual Amenity

Note - The number of properties in proximity to a route corridor are an approximate guide only, being calculated using GIS to identify the number of properties recorded on the OS AddressBase Plus® data layer within a specified distance of the centre line of the route option.

Properties or groups of properties are named according to the name provided on OS plans.

This is an area of consistently settled farmland where several dispersed dwellings and farmsteads are located close to the route options. There are no Core Paths in this area and no Public Rights of Way marked on the ordnance survey (OS) plans.

The assessment considers properties in close proximity, where occupants would potentially have views of the new overhead line when living in and moving around the property. These include properties at Blackhills, the property associated with 'Solway Swim', three Whitesprings properties, Preston Hall Farm, Bellsprings, Woodside Park, two Morningside properties, Gillwood and Woodhead Farm.

Options 1a, 1b and 1c would require a new angle tower to the south of tower AK005 (which would be removed). This would potentially be more noticeable from properties at Preston Hall and the three Whitesprings properties as it is approximately 1m taller than the existing tower, but its presence would not change the composition or character of the view (which would also benefit from the removal of towers AK006 - AK008).

Options 1b, 2b and 3b would bring the new 132kV overhead line closer to Blackhills and Solway Swim. Due to the rolling landform and the elevation of these properties, the new wood pole supports would be prominent on the skyline.

Proximity to Properties	Proximity to Properties	Proximity to Properties	Summary:
Option 1a	Option 2a	Option 3a	All the options are within 100m of
Properties within 100m = 2	Properties within 100m = 2	Properties within 100m = 2	two properties so there is little to differentiate between them.
Properties within 200m = 6	Properties within 200m = 7	Properties within 200m = 7	All options except 3b are within
Properties within 300m = 7	Properties within 300m = 9	Properties within 300m = 8	200m of 6/7 properties.
Total = 15	Total = 18	Total = 17	

Option 1b Properties within 100m = 2 Properties within 200m = 6 Properties within 300m = 10 Total = 18	Option 2b Properties within 100m = 2 Properties within 200m = 7 Properties within 300m = 12 Total = 21	Option 3b Properties within 100m = 2 Properties within 200m = 10 Properties within 300m = 14 Total = 26	Options 1b, 2b and 3b are all within 300m of ten or more properties. Options 1a, 2a and 3a are preferred over Options 1b, 2b, and 3b as they pass closer to a fewer number of properties. Option 1a is therefore preferred as it passes close to the fewest number of properties.
Option 1 would be closer to the two Morningside properties, Gillwood, Woodside Park and Bellsprings than Options 2 or 3. Option 1b would introduce a new wood pole overhead line into skyline views from the Blackhills, Solway Swim and the three Whitesprings properties. Option 1a would introduce a slightly larger angle tower into the view. Option 1a and 1b would cross two lower voltage overhead lines in the farmland between Preston Hall Farm and the B6357 but would create a less cluttered skyline than Options 2a and 2b. Option 1a is preferred as it avoids potential effects on the visual amenity experienced by occupants of Blackhills, Solway	Option 2 would be further from the two Morningside properties, Gillwood, Woodside Park and Bellsprings than Option 1. It would be closer to Preston Hall Farm than Option 1 but would be partially obscured in views from the farm by the intervening woodland. Option 2b would introduce a new wood pole overhead line into skyline views from the Blackhills, Solway Swim and the three Whitesprings properties. Option 2a would introduce a slightly larger angle tower into the view. Option 2a would be closer to the three Whitesprings properties and Preston Hall Farm than Option 1b. Option 2a and 2b would cross two lower voltage overhead	Option 3 would be further from properties at Woodside Park and Bellsprings but would be closer to the three Whitesprings properties and Preston Hall Farm than Options 1 or 2. Option 3b would be closest to Blackhills, Solway Swim and the three Whitesprings properties. The poles would be more prominent compared to Options 1b and 2b and would be clearly visible on the skyline in views from the front of these properties. Option 3a would introduce a slightly larger angle tower into the view. Option 3a and 3b would cross two lower voltage overhead lines in the farmland between Preston Hall Farm and the B6357	Options 1a, 1b and 1c are preferred over Options 1b, 2b, and 3b due to the potential effects on the visual amenity experienced by occupants of Blackhills, Solway Swim and the three Whitesprings properties. Options 1 and 3 are considered better than Option 2 because they avoid a potential wirescape within the fields between Preston Hall Farm and the B6357. In order of decreasing preference: 1a > 2a > 3a > 1b > 2b > 3b Option 1a is therefore preferred in terms of visual amenity.

	Swim and the three Whitesprings properties.	lines and create a potential wirescape in the fields between the Preston Hall Farm and the B6357. Option 2a is preferred as it avoids potential effects on the visual amenity experienced by occupants of the Blackhills, Solway Swim and the three Whitesprings properties.	but would create a less cluttered skyline than Options 2a and 2b. Option 3a is preferred as it avoids potential effects on the visual amenity experienced by occupants of Blackhills, Solway Swim and the three Whitesprings properties.	
Biodiversity and Geological Conservation	of woodland including the small bl options cross a minor watercourse	lock next to Preston Hall Farm which between Blackhills and Preston Hal	fields and pastures with close clipped is ancient in origin. There are no deal Farm. umber of trees which would require One mature field boundary tree would have to be removed from the hedgerow close to the crossing of the B6357 close to Gillwood (Options 3a and 3b). Up to five mature trees would have to be removed from the field boundary hedgerow south of tower AK004 (Option 3b only).	signated sites. All the route removal for construction and Summary: Options 2a and 2b are the least preferable as they would require removal of part of the linear tree belt south of the woodland near Preston Hall Farm. Option 3b would require the removal of mature field boundary trees to the west of the
		There is little to differentiate between Options 2a and 2b.	Due to the higher number of trees which would potentially have to be removed near tower AK004, Option 3a is preferred.	three properties at Whitesprings. In order of decreasing preference: 1a = 1b = 3a > 3b > 2a = 2b Options 1a, 1b and 3a are preferred in terms of

				biodiversity and geological conservation.
Hydrology and Soils	All the route options cross one min mapped peat deposits.	Summary: All route options are considered viable in terms of hydrology and soils.		
		This topic is not a differentiator in the selection of a preferred option.		
Historic Environment	The nearest asset to the route opti Dumfries and Galloway HER as MD Its actual location (not clear from t two granite boulders. There is insu designated asset, it is of Low (local	Summary: All route options are considered viable in terms of historic environment. This topic is not a differentiator in		
	The asset is over 300m from the cuassets from any of the options.	the selection of a preferred option.		
Technical	Technically it would be easier to redirect connection down onto the fireplacement of the existing tower is same tower type as tower AK008 v. Technical constraints relate to slop these options. Access would be via local roads and length of the field crossings but all All the route options would have Chapelcross Power Station.	Summary: All route options are considered technically viable but Options 1b, 2b and 3b are considered preferable as they would not require a replacement tower.		
	OHL Crossings: Option 1a would cross three 11kV overhead lines.	OHL Crossings: Option 2a would cross four 11kV overhead lines. Option 2b would cross four 11kV and one 33kV overhead line.	OHL Crossings: Option 3a would cross four 11kV overhead lines. Option 3b would cross four 11kV and one 33kV overhead line.	Summary: Option 1a has the fewest overhead line crossings. Option 2a and 3a have the same number of crossings, however, in the case of option 2a, two of these

Option 1b would cross three 11kV and one 33kV overhead line. Option 1a is preferred.	Option 2a is preferred.	Option 3a is preferred.	crossing would be in very close succession. Option 1b, 2b and 3b would also have to cross a 33kV overhead near tower AK005. In order of decreasing preference: 1a > 3a > 2a > 1b = 3b > 2b Option 1a is therefore considered preferable.
Angle Poles: Option 1a	Angle Poles: Option 2a	Angle Poles: Option 3a	Option 1a, 1b and 2b would all require five angle poles.
Angle poles required = 5	Angle poles required = 4	Angle poles required = 3	Option 2a would require four angle poles and Options 3a and 3b would each require three angle
Option 1b	Option 2b	Option 3b	poles.
Angle poles required = 5 There is little differentiate	Angle poles required = 5 Option 2a is preferred.	Angle poles required = 3 There is little differentiate	In order of decreasing preference:
between Options 1a and 1b.		between Options 3a and 3b.	3a = 3b > 2a > 1a = 1b = 2b
			Options 3a and 3b are preferred in terms of the number of angle poles required for changes in direction.

Summary

- 3.32. This section identifies and comparatively appraises three alternative route options at the western end of the preferred route north of Annan. The three options are shown in Figure 3. Each of these options has a sub-option related to whether it would connect into existing tower AK004 or AK005. All options are technically deliverable but Option 1a, 2a and 3a would require a new and slightly larger terminal tower to the south of tower AK005 (which would be removed).
- 3.33. The options were comparatively appraised against four environmental topics but only landscape and visual amenity, and biodiversity and geological conservation were shown to be differentiators and were evaluated alongside technical considerations.
- 3.34. The comparative appraisal within this report concludes that Option 1a and 1b are preferred from a landscape perspective as they closely follow the grain of the landscape.
- 3.35. A connection into tower AK005 (Options 1a, 2a and 3a) is preferred visually as it would avoid the introduction of a new section of wood pole line into an area of higher and more open farmland (with potential implications for visual amenity).
- 3.36. Option 1 is preferred visually as it would avoid the potential for a wirescape in the fields between the B6357 and Preston Hall Farm.
- 3.37. Options 1a, 1b and 3a are preferred in terms of biodiversity and geological conservation because they would require the removal of the fewest trees.
- 3.38. Option 1b, 2b and 3b are preferred from a technical perspective as they would avoid the need for a replacement tower AK005.
- 3.39. Based on the appraisal, **Option 1a** is considered to be the option which best meets SP Transmission plc's routeing objectives and on balance, would cause the least disturbance to the environment and the people who live, work and enjoy recreation within it.
- 3.40. This option has been developed by SP Transmission plc's technical team and is shown in Figure 8 below.

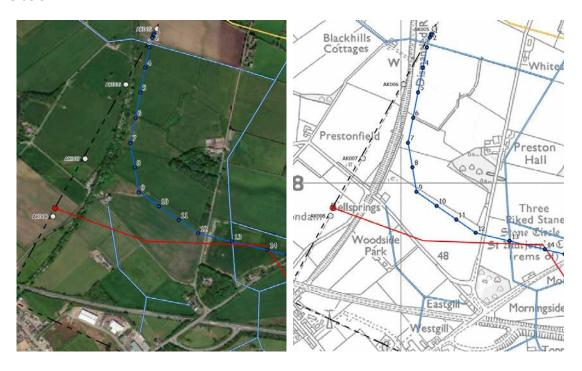


Figure 8: Design Change at the Western End of the Preferred Route

Conclusions

- 4.1. This report explains and summarises the work that SP Transmission plc and its technical and environmental teams have been carrying out following the Stage One Consultation, including a review of feedback and a review of the western end of the preferred line route against environmental and technical considerations.
- 4.2. The review of consultation feedback shows that most comments submitted relate to concerns about the impact of construction activities on sensitive nature conservation and historic environment assets, in particular the important designated areas associated with the Solway Firth and the many designated and undesignated historic environment assets along the route including the Battle of Sark Inventory battlefield. These concerns would be addressed through the implementation of good practice construction measures.
- 4.3. Following the review of feedback, and as set out in Section 3 of this report, the western end of the route has been re-evaluated in the light of concerns about the potential loss of mature trees along the dismantled railway line north of Annan. Section 3 sets out the process of identifying and appraising alternative route options and concludes with a new line alignment that connects into tower AK005 and avoids the need to remove mature trees along the former railway line. The new alignment is shown in Figure 5.
- 4.4. The amended route, which is now referred to as the proposed route, is shown in Figure 9.

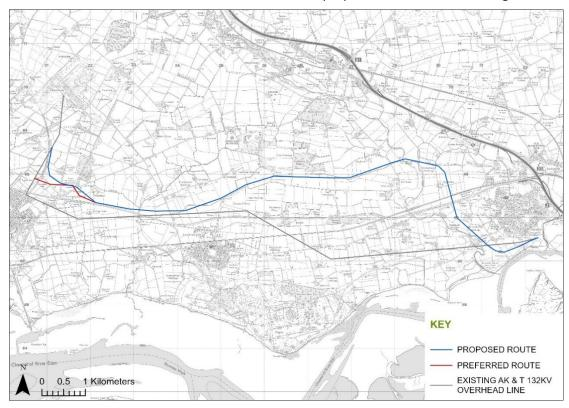


Figure 9: The Proposed Route

Next Steps

- 4.5. The outcome of this report is being presented at the Stage Two Consultation to advise local people of the updated project. Information presented in the Stage Two Consultation will outline how the proposed route will form the basis for the EIA Scoping Report. If required, minor amendments will be made to the proposed route following the EIA survey work, technical design, and ongoing discussion with landowners. Detailed information will be added including an indicative line alignment, access points, and construction areas), before an application is submitted to the Scottish Ministers for Section 37 consent under The Electricity Act 1989 and a request for deemed planning permission under Section 57 of the Town and Country Planning Act 1997.
- 4.6. Assessment work on the T Route Rebuild Project, including EIA assessment, will be carried out up until submission of the S37 application to the Scottish Ministers. This assessment will be reported on in the EIA Report and shadow Habitats Regulation Assessment, which will accompany the applications.

APPENDIX A – List of consultees

Statutory Consultees

- Allerdale Borough Council
- Carlisle City Council
- Cumbria County Council
- Dumfries and Galloway Council
- Eden District Council
- Environment Agency
- Historic England
- Historic Environment Scotland
- Natural England
- Nature Scot
- Scottish Environment Protection Agency (SEPA)
- Scottish Government ECU

Internal Scottish Government Advisors

- Transport Scotland
- Marine Scotland
- Scottish Forestry

Non statutory Consultees

- Arthuret Parish Council
- Association for the Protection of Rural Scotland
- BAA Aerodrome Safeguarding (Aberdeen)
- BAA Aerodrome Safeguarding (Edinburgh)
- Bowness-on-Solway Parish Council
- British Horse Society
- BT
- Canonbie and District Community Council
- Civil Aviation Authority Airspace
- Crown Estate Scotland
- Cummertrees and Cummertrees West Community Council
- Defense Infrastructure Organisation (MoD)
- Dumfries & Galloway Archaeological Services
- Edinburgh Airport
- Fisheries- Local District Salmon Fisheries
- Fisheries Management Scotland
- Forestry Land Scotland

- Galloway and Southern Ayrshire Biosphere
- Glasgow Airport
- Glasgow Prestwick Airport
- Gretna and Rigg Community Council
- Hoddom and Ecclefechan Community Council
- John Muir Trust
- Joint Radio Company
- Kirkandrews-on-Esk Parish Council
- Kirkpatrick Fleming and District Community Council
- Kirtle and Eaglesfield Community Council
- Maritime and Coastguard Agency
- Mountaineering Scotland
- National Air Traffic Services
- National Grid
- National Trust (England)
- National Trust for Scotland
- NATS Safeguarding
- Network Rail
- Nuclear Safety Directorate
- RAF
- Rockcliffe Parish Council
- Royal Burgh of Annan Community Council
- RSPB Scotland
- Scottish Canoe Association
- Scottish Fisheries
- Scottish Rights of Way (ScotWays)
- Scottish Water
- Scottish Wildlife Trust
- Solway Coast AONB
- Springfield and Gretna Green Community Council
- Sustrans Scotland
- The Coal Authority
- Visit Scotland
- West of Scotland Archaeology Service
- Westlinton Parish Council

Copy of email sent to consultees

From: To: Subject: Date: Attachm

11 July 2022 10:24:25

Dear Sir/ Madam

To comply with the obligations of its transmission licence, SP Transmission plc (SPT), on behalf of SP Energy Networks intends to submit an application for consent under section 37 of the Electricity Act 1989 to rebuild approximately 13.5km of the existing 132kV overhead line (T Route), which currently extends between Tower No 8 (AK008) on the AK Route north of Annan to Tower T137A at the shared license boundary with National Grid Energy Transmission (NGET) in the Solway Firth, south of Gretna and as shown on the attached plan: T-Route Re-build_The Preferred Route_July 2022

To summarise the likely works:

- The existing steel lattice tower line forming the T Route will be rebuilt as a wood pole line between a point close to tower AK008 and tower T137A (please refer to the attached plan for details which shows a preferred option). The towers used will be single trident wood poles with two double 'H poles' required at the east and west ends of the route respectively. A preferred route has been established and is the subject of this consultation.
- Additionally, a new terminal steel lattice tower will be needed adjacent to the AK Route near Annan near tower AK008.
- Two new steel towers will be required at the NGET boundary south of Gretna on the same angle as the existing electric line near tower T137A.
- The existing 132kV steel lattice towers along the redundant section of the route will be dismantled, removed and the ground restored following construction of the

To help plan the route of this proposed connection, Gillespies have been appointed by SP Energy Networks to carry out a routeing study, assist with consultation and co-ordinate the production of an Environmental Impact Assessment

The consultation will run for 30 days from the 11th July to the 9th August The project website can be found at https://www.spenergynetworks.co.uk/pages/trouterebuild.aspx

All the consultation documents can be downloaded from the website, including the Routeing and Consultation Documents (Volume I Main Report and Volume 2 the Technical Appendices and Figures).

We would welcome your consultation responses during the consultation period. Contact details for the responses are included at the end of Volume 1 of the Routeing and Consultation Document and are as follows:

Emails address: Troute@spenergynetworks.co.uk

By post to: Brendan Tinney T Route Rebuild SP Energy Networks, 55 Fullarton Drive, Cambuslang, Glasgow,

Please note, it is important that consultation responses to the proposals are made through these channels rather than directly to Gillespies.

Please could your organisation acknowledge receipt of this email.

With many thanks for your kind assistance during the consultation period.

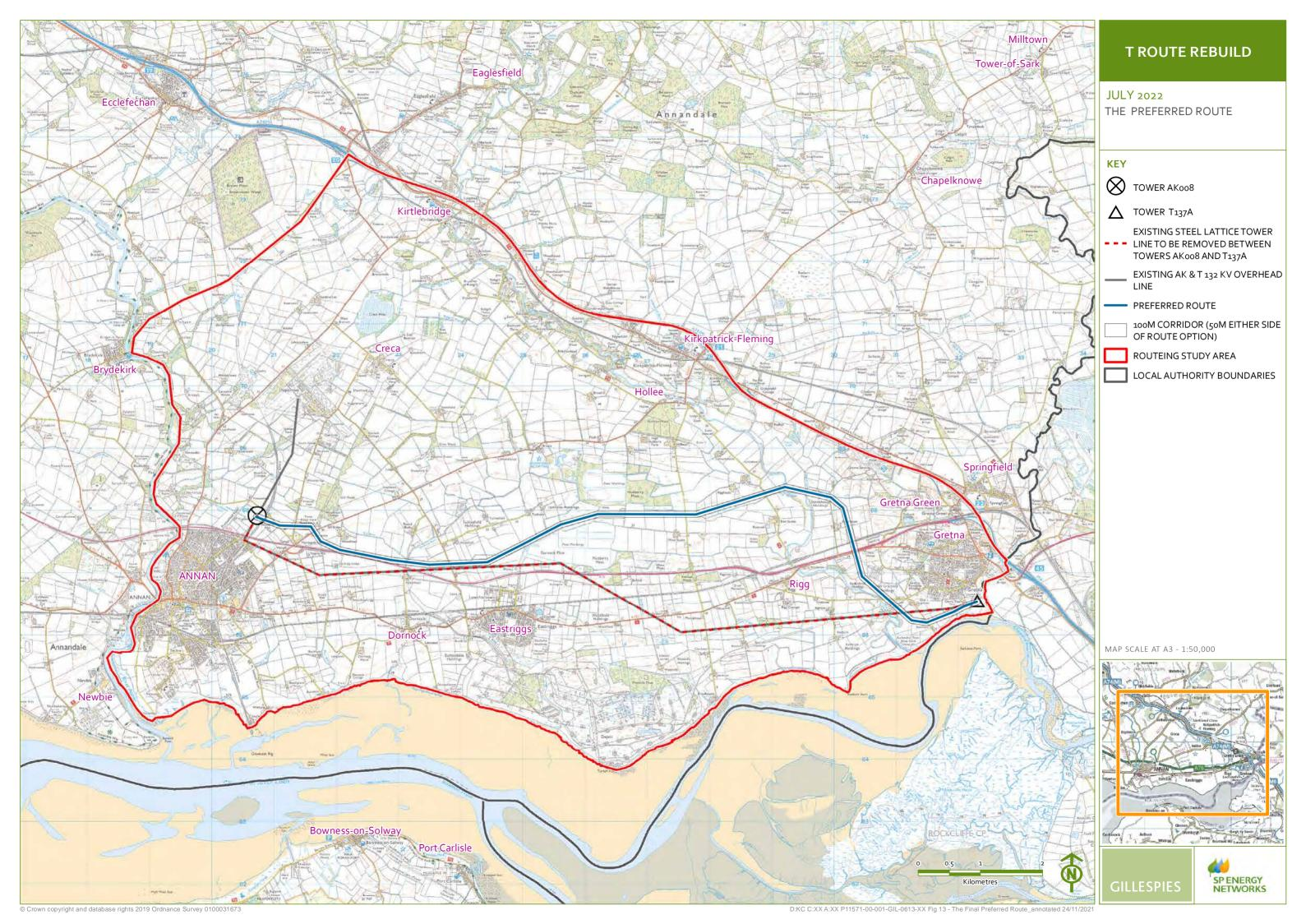
Yours faithfully

Lindsay Robinson Principal Landscape Architect
GILLESPIES LLP

Please note that I work part time Wednesday to Friday

5th Floor, Phoenix House, 3 South Parade, Leeds, LS1 5QX

www.gillespies.co.uk



Consultation - Have your Say

A copy of this information leaflet is being sent to all properties within 200m of the section of T Route which is to be dismantled and also those properties within 200m of the preferred route. The consultation will also be advertised in local newspapers and a printed poster explaining the project and the consultation will be displayed on public notice boards.

We would invite you to view the project website (address below) which will provide more information on the project including a Routeing Consultation Document which provides details of the initial stages of work undertaken to identify a preferred route alignment for the grid connection. This has involved the review of key environmental features of the study area, identification of alternative routes and analysis of route options.

https://www.spenergynetworks.co.uk/pages/trouterebuild.aspx

All responses received during the consultation period will be considered in combination with the findings of the Routeing and Consultation Document to enable SP Energy Networks to decide on the proposed route to be progressed to the Second Round of consultation and EIA (Environmental Impact Assessment) stage. An opportunity to comment formally to the Energy Consents Unit will follow at a later stage in the process following consultation by the Scottish Government once the application is submitted to them. Commenting informally at this stage does not remove the right or potential need to comment on the final application.

How do I get in touch?

The consultation will run for 30 days between 11th July and 9th August 2022 although information relating to the project will remain on the project website and available for download before and after these dates. You can get in touch by:

- Emailing us directly at TRoute@spenergynetworks.co.uk;
- By post, allowing 7 days for receipt and sending your comments to this address:

Brendan Tinney, T Route Rebuild, Land and Planning 55 Fullarton Drive Cambuslang, G32 8FA

T Route Rebuild Project



Consultation Information Leaflet

Project website: https://www.spenergynetworks.co.uk/pages/trouterebuild.aspx



The Project

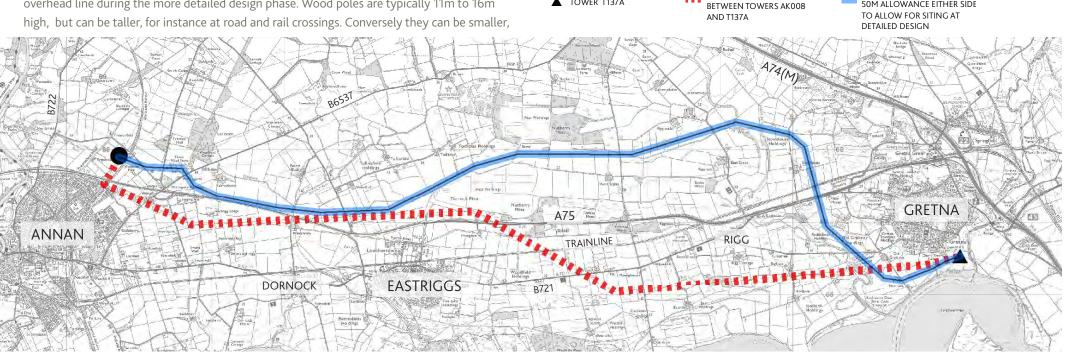
Due to the age of the overhead line, SP Energy Networks needs to rebuild approximately 13.5km of the existing 132kV, steel tower connection (known as 'T Route'), which currently extends between 'AK Route' north of Annan to the shared license boundary with National Grid Energy Transmission (NGET) in the Solway Firth, south east of Gretna. There are three main elements to the project which can be seen on the Figure below:

• The existing steel lattice tower line forming 'T Route' is shown below as a red dashed line. This section of overhead line will be rebuilt as a wood pole line on a different route between a point close to tower AK008 north of Annan and tower T137A, south of Gretna. The new overhead line will use single trident wood poles with two double 'H poles' required at the east and west ends of the route respectively. A preferred route has been established and is the subject of this consultation and is shown as a blue line in the figure below. A 50m allowance either side of the preferred route has been included to allow for siting of the overhead line during the more detailed design phase. Wood poles are typically 11m to 16m

- for instance where the spans are short. This is in comparison to the existing steel towers which are typically 20m tall.
- · Additionally, one new terminal steel lattice tower will be needed adjacent to the AK Route near Annan and two new towers will be required at the NGET boundary south of Gretna. These will be of a steel lattice construction fabricated from high tensile steel. As the new overhead line will be single circuit, only one side of the tower will carry conductors (wires).
- The existing 132kV steel lattice towers along the redundant section of the route (shown below as a red dashed line) will be dismantled, removed and the ground restored following construction of the replacement overhead line.

EXISTING STEEL LATTICE

TOWER LINE TO BE REMOVED



TOWER AK008

TOWER T137A



Typical Trident single wood pole



Typical double wood 'H



Single circuit steel lattice

Proposed Overhead Line Design

PREFERRED ROUTE FOR

OVERHEAD LINE USING

WOOD POLES. INCLUDES A

50M ALLOWANCE EITHER SIDE

Following considerable environmental planning, the route above has been selected as the preferred route in order to minimise effects on the environment and on people. We now want to hear from you. Involving local people in the project is extremely important to us so that we can identify any issues and address any concerns. We would therefore invite you to view the project website which contains more detail in relation to the project and preferred route and tells you how you can provide us with your feedback.

Email to community and parish councils on the first day of the consultation

Dear XXXXXXX,

FAO XXXXXX community council

To comply with the obligations of its transmission licence, SP Transmission plc (SPT), on behalf of SP Energy Networks intends to submit an application for consent under section 37 of the Electricity Act 1989 to rebuild approximately 13.5km of the existing 132kV overhead line (T Route), which currently extends between Tower No 8 (AK008) on the AK Route north of Annan to Tower T137A at the shared license boundary with National Grid Energy Transmission (NGET) in the Solway Firth, south of Gretna and as shown on the attached information poster.

To summarise the likely works:

- The existing steel lattice tower line forming the T Route will be rebuilt as a wood pole line between a point close to tower AK008 and tower T137A (please refer to the attached poster which shows the preferred option). The towers used will be single trident wood poles with two double 'H poles' required at the east and west wends of the route respectively. A preferred route has been established and is the subject of this consultation.
- Additionally, a new terminal steel lattice tower will be needed adjacent to the AK Route near Annan near tower AK008.
- Two new steel towers will be required at the NGET boundary south of Gretna on the same angle as the existing electric line near tower T137A.
- The existing 132kV steel lattice towers along the redundant section of the route will be dismantled, removed and the ground restored following construction of the replacement overhead line.

To help plan the route of this proposed connection, Gillespies have been appointed by SP Energy Networks to carry out a routeing study, assist with consultation and co-ordinate the production of an Environmental Impact Assessment.

The consultation will run for 30 days from the 11th July to the 9th August. The project website can be found at: https://www.spenergynetworks.co.uk/pages/trouterebuild.aspx

All the consultation documents can be downloaded from the website, including the Routeing and Consultation Documents (Volume I Main Report and Volume 2 the Technical Appendices and Figures).

We would welcome your consultation responses during the consultation period and would also like to offer a Microsoft Teams call at a time and date of your choosing to allow the community council to ask any questions you might have of the project team. If this is something you would be interested in, please confirm and provide suggested dates and times and we will look to coordinate this.

Contact details for the responses are included at the end of Volume 1 of the Routeing and Consultation Document and are as follows:

Email address: Troute@spenergynetworks.co.uk

By post to:
Brendan Tinney
T Route Rebuild
SP Energy Networks,
55 Fullarton Drive, Cambuslang,
Glasgow,
G32 8FA
Please note, it is important that consultation responses to the proposals are made through these channels rather than directly to Gillespies.
Please could your organisation acknowledge receipt of this email.
With many thanks for your kind assistance during the consultation period.
Regards,
Brendan Tinney.



Date: 19.05.22

Contact: Brendan

Tinney

Dear

Consultation on the T Route overhead line rebuild project - Landowner Update May 2022

We contacted you last year to explain that the routeing process is under way to find a new continuous overhead line route to replace the existing steel tower route between Annan and Gretna with a 132kv wood pole connection. We are now writing to confirm that the public consultation is due to start within the next few weeks and to make you aware that our consultants are likely to be in contact soon to arrange walkover surveys to gather environmental information. Should you have any queries on the above, please contact the project mailbox at trouterebuild@spenergynetworks.co.uk.

Attached is a plan showing the current preferred route (Figure 1) and the existing route. A number of route options were reviewed and compared to determine the preferred route. Feedback from the public consultation exercise will inform this preferred route further and will allow SPT Plc to make any necessary amendments to it prior to confirming it as the proposed route. The proposed route will then be subject to detailed surveys before being submitted to the Energy Consents Unit at the Scottish Government for Section 37 consent and deemed planning permission.

Next Steps

Based on the current project programme, detailed surveys of the proposed route are anticipated through 2022 and the application to the government is expected to be made in mid-2023. The Scottish Government will then undertake formal public consultation at that time, prior to making their decision.

The proposed route will be subject to an application to the Scottish Ministers for Section 37 consent under The Electricity Act 1989 and a request for deemed planning permission under Section 57 of the Town and Country Planning Act 1997. Further to this, the development will also be subject to an Environmental Impact Assessment (EIA) that will identify and assess the potential significant effects of the development on issues such as landscape and visual, ecology, ornithology, hydrology and cultural heritage interests within the study area.

This assessment will be detailed in the associated EIA Report (EIAR) which will be submitted in support of SPEN's Section 37 application for the overhead line which will be submitted to the Scottish Ministers in mid-2023. Once submitted, the Scottish Government will undertake a formal public consultation period during which those who wish to make representation on the project can do so directly to the Ministers. The Section 37 submission will be advertised in the local press however SPEN will contact you prior to this time in order to make you aware of when the formal

consultation period will take place and who to write to should you wish to make further representation.

Where the proposed route and/or existing steel tower route crosses land which is owned or tenanted by you, SPEN's land officer Steven McChristie will be in touch in due course to discuss wayleave/servitude rights.

In the meantime, should you require any further information on the Project, please do not hesitate to contact us using the details provided.

Yours sincerely

Brendan Tinney

Environmental Planning

SP Energy Networks





T ROUTE REBUILD PROJECT
CONSULTATION PRESENTATION BOARDS

JUNE 2022

01 WELCOME

THIS CONSULTATION

Thank you for visiting the project website for the T Route Rebuild Project.

These information boards along with a copy of the Routeing and Consultation Document, including all technical appendices and figures to support the report, are available to download from the project website:

https://www.spenergynetworks.co.uk/pages/trouterebuild.aspx

This consultation will run for 30 days between 11th July and 9th August 2022.

but all information will remain accessible on the project website after this date.

The purpose of this consultation is to:

- Explain the need for the T Route Rebuild Project;
- Explain the routeing process which has resulted in a number of route options;
- Explain which of those routes has been identified as a preferred route and why;
- View the preferred route;
- Explain the next steps and how you can provide feedback; and
- Identify any local issues or concerns that people wish to draw to our attention.



Photo 1: Tower T137A south of Gretna



02 INTRODUCTION

Due to the age of the overhead line, SP Energy Networks needs to rebuild approximately 13.5km of the existing 132kV, steel tower connection (known as 'T Route'), which currently extends between 'AK Route' north of Annan to the shared license boundary with National Grid Energy Transmission (NGET) in the Solway Firth, south east of Gretna. The existing steel tower route is shown on Figure 1.

There are three main elements to the project:

- The existing steel lattice tower line forming 'T Route'
 will be rebuilt as a wood pole line on a different route
 between a point close to tower AK008 and tower
 T137A. A preferred route has been established and is the
 subject of this consultation.
- Additionally, one new terminal steel lattice tower will be needed adjacent to the AK Route near Annan and two new towers will be required at the NGET boundary south of Gretna.
- The existing 132kV steel lattice towers along the redundant section of the route will be dismantled, removed and the ground restored following construction of the replacement overhead line.

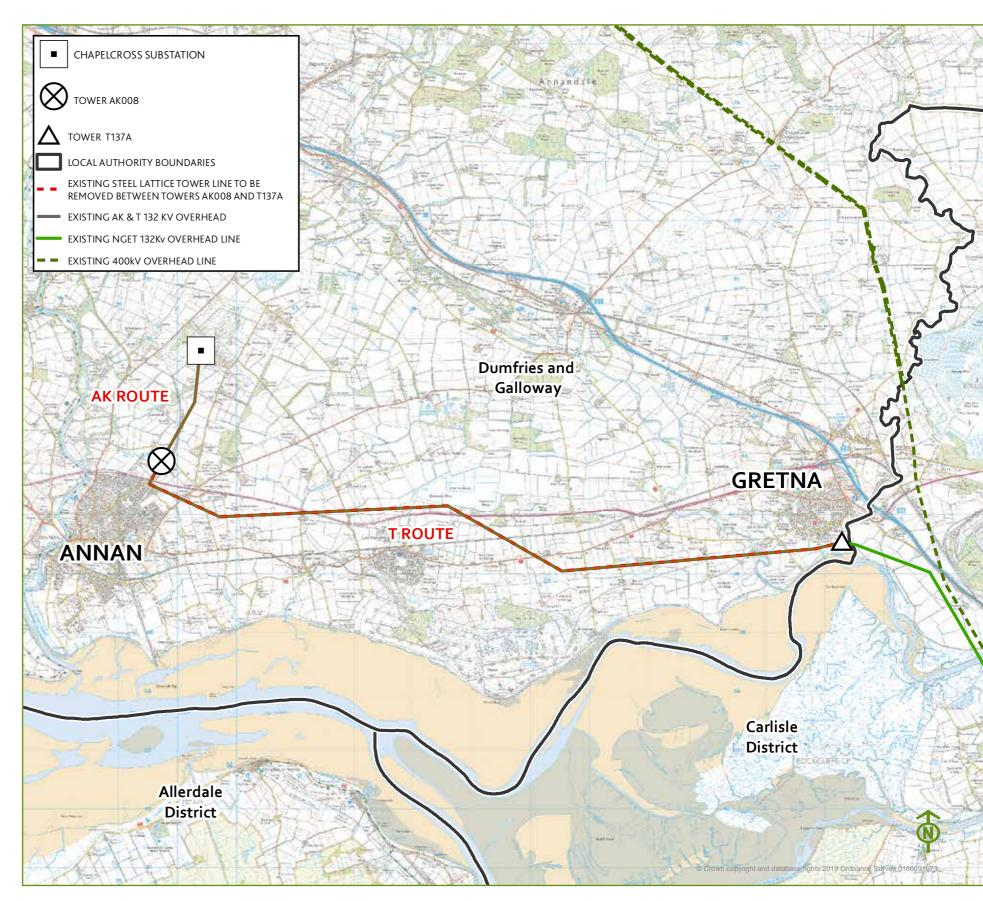


Figure 1: The existing AK and T Route Overhead Lines



03 NEED FOR THE PROJECT

WHY IS THE WORK NECESSARY?

The existing electricity transmission network in Dumfries and Galloway was developed between the 1930s and 1970s. As this area of the network is getting older, the need for maintenance work becomes more critical and more difficult, and there is an increased risk from unplanned outages (faults). The existing line is therefore in need of replacement to cope with the additional generation and ensure secure and reliable supplies to existing and future customers.

Towers on the AK Route remain in good condition and can be reused and hence it is proposed to re-conductor the section from Chapelcross substation to a point close to tower AK007 on the AK Route. From here, the route will be rebuilt on wood pole overhead line to Tower T137A in the Solway Firth on the Scotland/ England border.

The rebuild will comprise a new 132kV single circuit wood pole overhead line around 13.5km long. In addition to the removal of tower AK008 on the AK Route, a new terminal tower will also be required at the western end of the route adjacent to the AK Route. Two new towers will be required at the Gretna end of T Route to transition to the NGET connection, one of which will be a tension tower.



Photo 2: Existing steel towers of T Route

SP ENERGY NETWORKS

ABOUT SP ENERGY NETWORKS

Part of the ScottishPower Group of 'asset-owner' companies who hold the regulated assets and Electricity Transmission and Distribution Licenses of ScottishPower (SPT). SPT takes electricity generated from power stations, windfarms and various other utilities and transports it through the transmission network, which comprises over 4000km of overhead lines and 320km of underground cables. SPT also has 132 grid substations on the transmission network where the high voltage supply is reduced to a lower voltage for distribution to customers. SP Energy Networks operates, maintains and develops the transmission network and substations, ensuring homes and businesses in Southern and Central Scotland stay connected.

SP Energy Networks has a legal duty to keep its network up to date in order to safeguard electricity supplies.



04 UNDERGROUND CABLE CONSIDERATIONS

Statutory obligations and license obligations require SP Energy Networks to balance economic, technical and environmental factors when considering undergrounding. Following a review, the Government, Ofgem and the electricity industry, including SP Energy Networks, consider that, In most cases, an overhead line approach is the preferred method.

Whilst there are specific circumstances in which an undergrounding approach should be considered, underground cables do have several technical, environmental and economic disadvantages including:

- Higher cost to project and ultimately to the consumer and bill payer (broadly 3x that of the equivalent overhead line);
- The physical extent of land required to accommodate cables;
- The fault repair time;
- Difficulties associated with general maintenance;
- · Greater ground disturbance from excavating trenches; and
- The restriction of development and some types of planting within the cable corridor.



Photo 3: Construction site - laying underground cable

As a guide, SP Energy Networks would consider undergrounding a line under the following circumstances where no suitable route for an overhead line can be identified:

- Within a National Scenic Area or National Park;
- Within areas of local character and amenity not subject to a landscape or scenic designation which are considered to have no capacity to accommodate an overhead line;
- Where the likely visual impact on residential areas or areas of historic importance or other areas is very significant;
- Where the likely visual impact on a publicly accessible and recognised view or
 prospect visited and enjoyed by a large number of people is very significant. This
 could be within an area of importance for its scenic beauty, character, amenity
 or historical importance, that may include such features as listed buildings and
 conservation areas;
- Where from a review of the relevant environmental information it is concluded that the combination of likely adverse effects is very significant and that this cannot be satisfactorily avoided, reduced or offset; and/ or
- Where technical and/ or environmental constraints are such that no suitable overhead line route can be identified.

For the purposes of routeing the intention is to find an acceptable overhead line route. Consideration will only be given to undergrounding should one of the above situations arise.



05 UNDERGROND CABLE CONSTRUCTION




Figure 2 Construction of a 132kV line using underground cable

Typically, undergrounding of 132kV cables is by means of an open cut trench. Horizontal directional drilling is used as an alternative to this where a watercourse or road is crossed.

With an underground cable, the conductors are encased in insulated material and buried in a backfilled trench. A typical 132kV underground cable would require a number of cables laid in 200mm diameter ducts at an approximate depth of 1.4m. A permanent operational corridor, 10m wide, is required to accommodate this and an additional working area of similar width is needed during the construction. The 10m wide operational corridor would be secured by a servitude agreement with the landowner. It would become sterilised land for the lifetime of the underground cable, restricting anything being built or planted upon it which might prevent access to the cable.

Manhole covers at intervals of 500-600m enable access for routine maintenance along the connection. Where an underground cable section is located between overhead line poles, there would need to be terminal support poles which tend to be more visually intrusive.



06 WHAT WILL THE NEW INFRASTRUCTURE LOOK LIKE?

WOOD POLES

The new wood pole support structures will be mainly single poles of the 'trident' design (*Photo 4*). There will be two double pole structures (known as 'H pole' - see *Photo 5*) at the east and west ends of the route respectively in order to transition onto the steel lattice towers. Four double (H-poles) will therefore be required in total.

Wood poles are typically 11m to 16m high, but can be taller, for instance at road and rail crossings. Conversely they can be smaller, for instance where the spans are short.

Above-ground height can range between 9.1m and 21.1m, depending on factors such as obstacles and landform. Wood poles only rarely need concrete foundations and so construction methods are less intrusive than with steel infrastructure.

Wood poles have a dark brown appearance, which weathers to a silver/ grey colour over a period of approximately five years following installation. Wood used for the poles is selected from sustainable sources and is seasoned and pressure treated with a prescribed wood preservative.




Photo 4: Typical Trident Wood Pole



Photo 5: Typical H Pole


THREE STEEL LATTICE TOWERS

Three steel lattice towers will be required – two at the eastern end of the route and one at the western end. These will be of a steel lattice construction fabricated from high tensile steel. As the new overhead line will be single circuit, only one side of the tower will carry conductors (wires) as shown in *Photo 6*.



Photo 6:Single Circuit Steel Lattice Tower with conductors only on one side

OVERHEAD LINE SPAN LENGTHS




Spans normally vary from approximately 80 to 100m. Minimum safety clearance must be maintained under the conductors. The clearances are greater over roads.



Valleys allow the use of long spans but excessive spans may require the use of angle poles at either end.

Figure 3: Overhead Line Span Lengths



A short span at hilltops keeps pole heights down while maintaining clearances. A pole is only used on a summit when unavoidable.



07 METHODOLOGY

ROUTEING OBJECTIVE

The objective of route selection is to identify a technically feasible and economically viable overhead line route, between AK Route and the license boundary with NGET, which causes the least disturbance to the environment and to people who live, work and enjoy recreation within it and which takes opportunities to achieve no net loss of biodiversity as well as seeking to include biodiversity net gain where possible.

SP Energy Networks has created a method for overhead line routeing within its 'Approach to Routeing and Environmental Assessment' document which aims to carefully plan routes and limit disturbance to people and the environment in accordance with its statutory and licence duties. A reduction in visual intrusion can be achieved by routeing the line to fit the topography, by using landform and trees to provide screening and/ or background, and by routeing the line at a distance from settlements and roads. In addition, a well-routed line takes into account other environmental and technical considerations and avoids, wherever possible, the most sensitive and valued natural and man-made features.

Key features of the approach are that it:

- It is an iterative process;
- Incorporates feedback from stakeholders; and
- Utilises professional judgement and engagement with relevant stakeholders (including local communities) to create a balance between engineering requirements, economic viability, land use and the environment.

The environmental considerations include:

- Landscape and visual amenity;
- Biodiversity and geological conservation (including ornithology, woodlands/ trees and peat);
- · Historic environment (including archaeology); and
- · Hydrology and soils.

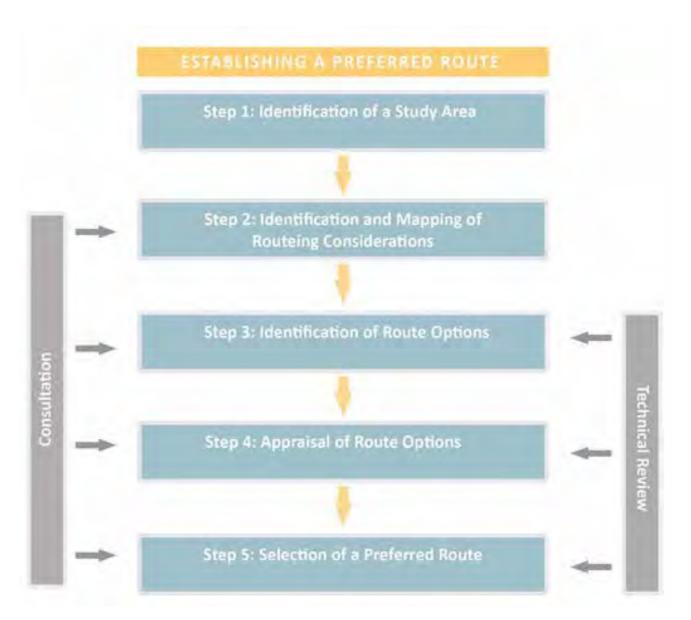


Figure 4 Key Steps in the identification of a preferred route for the T Route Rebuild

The step-by-step process for establishing a route is shown in *Figure 3*. Whilst presented as a linear process for simplicity, the approach is iterative and the steps may be re-visited several times. The outcome of each step is subject to a technical and, where relevant, consultation 'check' with key stakeholders and the public, prior to commencing the next step. Professional judgement is used to establish explicitly the balance between technical, economic and environmental factors.



08 ROUTEING CONSIDERATIONS

Once a routeing study area for the project was established, the main routeing considerations were mapped. This includes areas of highest environmental value, areas of historic interest, topography, landscape character and technical considerations such as slope, altitude and watercourses. This helped establish a number of 'route options' (steps 3 and 4 on *Figure 3*) and as shown on *Figure 4*.

As each route option was developed, its effect on the routeing considerations was recorded and assessed. Route options at this stage could be modified, rejected and re-appraised until the best performing options became apparent.

The main effect of overhead transmission lines is typically visual, whether on the visual component of landscape character or on the visual amenity people experience. The best way to limit adverse effects on landscape and visual amenity is through careful routeing in accordance with the Holford Rules.

The main routeing objectives (after avoiding, where possible, areas of highest environmental value) were as follows:

- · Avoid the higher ground, ridges and skylines;
- Follow the grain of the landscape, running within valleys, in parallel with woodland edges, field boundaries etc. wherever possible;
- Use woodland and topography as a backdrop to the line, or as a foreground screen;
- Minimise the number of crossings of linear features (e.g. roads and rivers),
 and when appropriate cross at a perpendicular angle;
- Minimise the exposure of the line over prominent ridges and skylines;
- · Avoid creating wirescape with existing infrastructure;
- Avoid residential areas as far as practicable, including individual properties which could be adversely affected, particularly by steel towers; and
- Other things being equal, prefer the shortest and/ or most direct alignment.

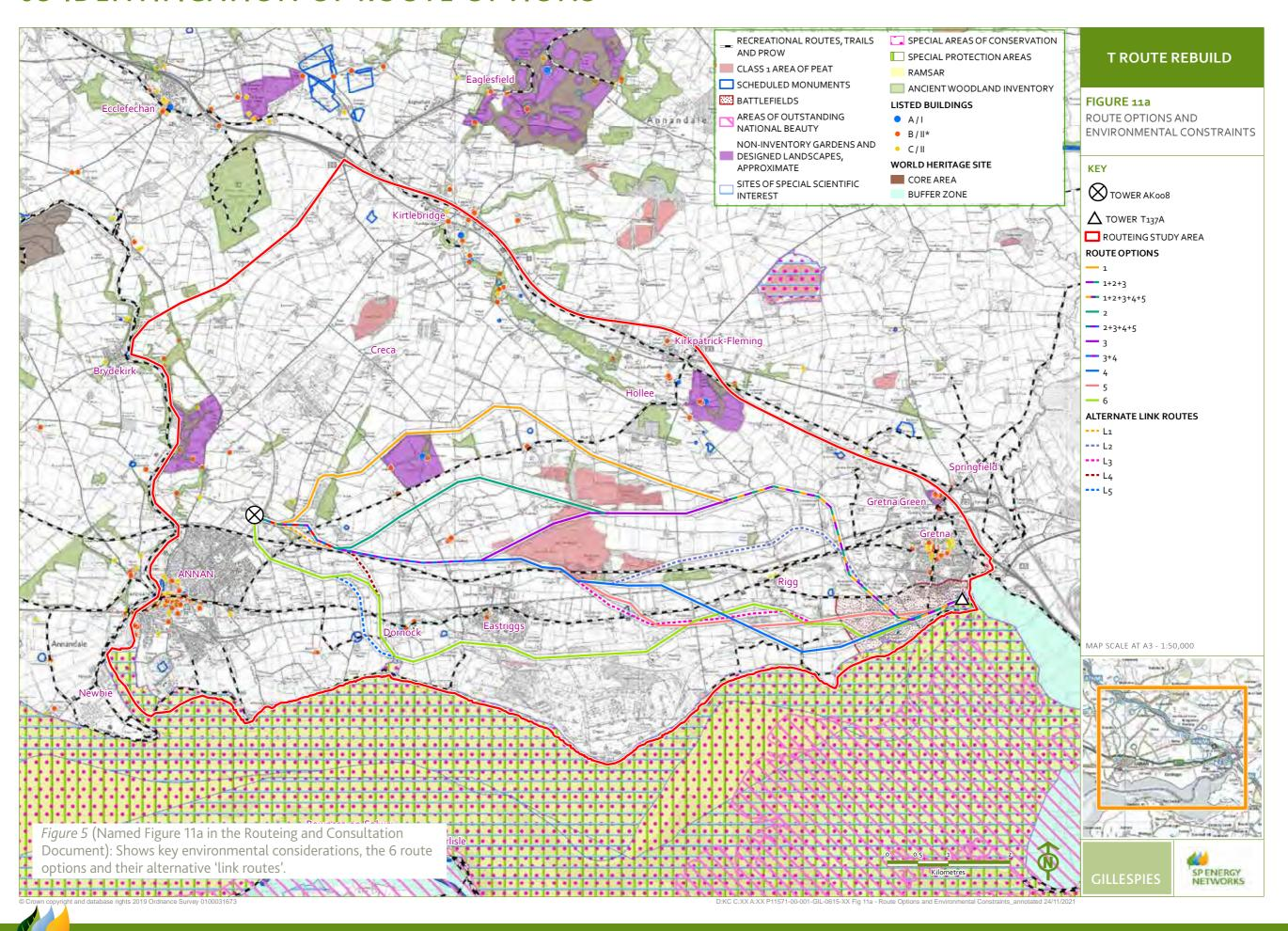
Six main routes were identified (numbered 1 to 6 from north to south) in addition to a series of alternate links between those routes. The identified routes and links are identified on *Figure 4* and *Figure 5* below.



Photo 7:Existing T Route south of Gretna

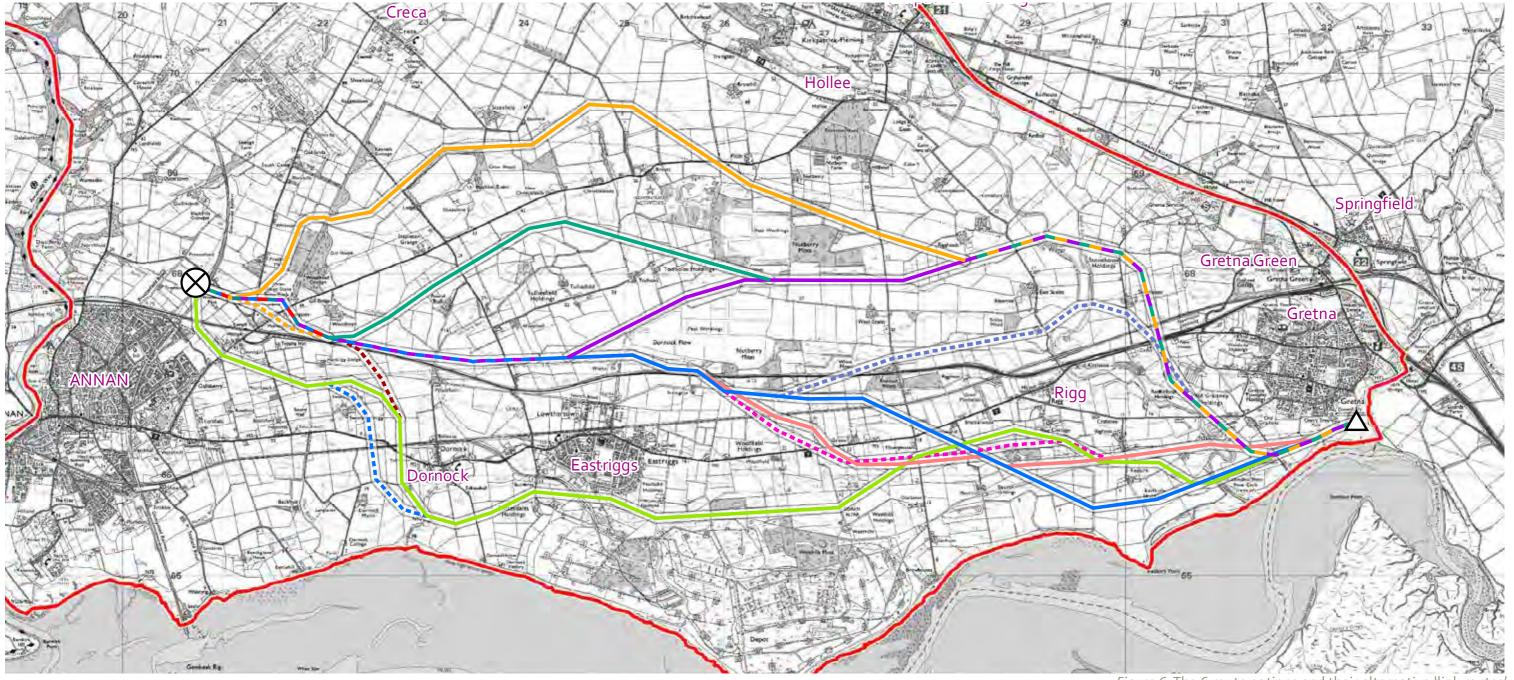


09 IDENTIFICATION OF ROUTE OPTIONS



10 THE ROUTE OPTIONS







11 APPRAISAL OF THE ROUTE OPTIONS

Having identified a series of route options, these are then appraised with the objective of examining each route in a comparable, documented and transparent way to identify a preferred route option.

Each route is appraised in terms of the following criteria:

- length of route;
- landscape and visual amenity;
- · biodiversity and geological conservation;
- historic environment;
- · hydrology and soils; and
- · technical constraints.

The appraisal process applied the professional judgement of ecologists, landscape experts and archaeologists to comment on biodiversity, landscape and visual impacts and historic environments respectively. Where expert professional judgement could be supported by data/ information in a quantitative format this was included.

The process sought to continue to reflect the overall routeing objective. It also sought to continue to reflect the Holford Rules, which are the generally accepted industry guidelines for the routeing of overhead transmission lines. The process also sought to draw out the distinctions between the routes to enable the relative strengths and weaknesses of each to be identified.



Photo 8: Routeing considerations included identifying feasible crossing points over the A75 and the Glasgow South Western Line railway.



Photo 9: Routeing considerations included limiting the length of route crossing areas of class 1 peat at Nutberry Moss.



12 SELECTION OF PREFERRED ROUTE

A full evaluation of route options can be found within the Routeing and Consultation Document. In summary, Routes 4, 5 and 6 were discounted on historic environment criteria due to their proximity to Scheduled Monuments or because they crossed more of the site of the Battle of Sark (included within Inventory of Historic Battlefields) than Routes 1, 2 and 3.

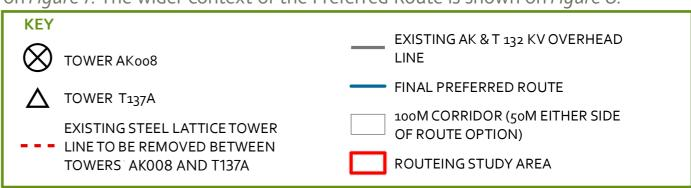
Routes 1 and 6, whilst entirely avoiding areas of Class 1 peat at Nutberry Moss, in doing so were the longest and required the most directional changes and so on balance were not preferred.

Route 6 had the most potential impact on residential visual amenity.

Routes 2 and 3 were left remaining as the most viable options having regard for all of the environmental criteria. These two routes were therefore taken forward for further consideration.

On balance, Route 3 was considered preferable. This is because it follows the A75 and the existing T Route for a longer distance and is therefore in a landscape

already influenced by infrastructure but which will also benefit from the dismantling of the existing steel lattice line and its replacement with a wood pole line. Route 3 also follows field boundaries more closely as it heads northeast in order to avoid the peat working area at Nutberry Moss. This is in contrast to Route 2 which is required to cross open countryside to the north-west of Nutberry Moss. Route 3 is also further away from properties at this section of the route and therefore less likely to result in significant effects on their visual amenity. Route 3 was therefore recommended as the preferred route and is shown on *Figure 7*. The wider context of the Preferred Route is shown on *Figure 8*.



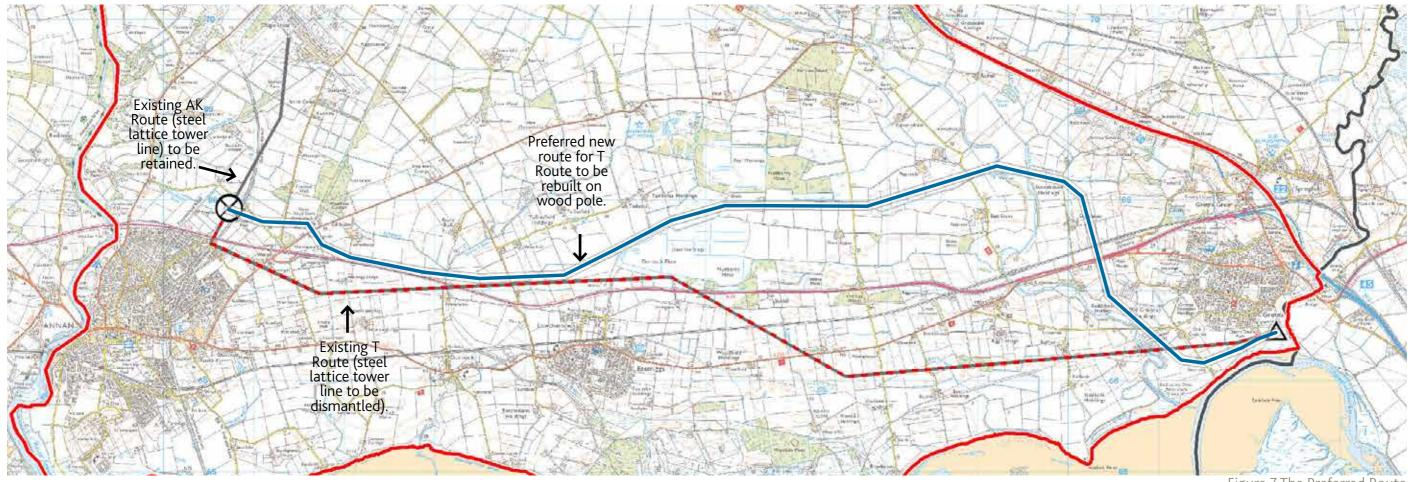
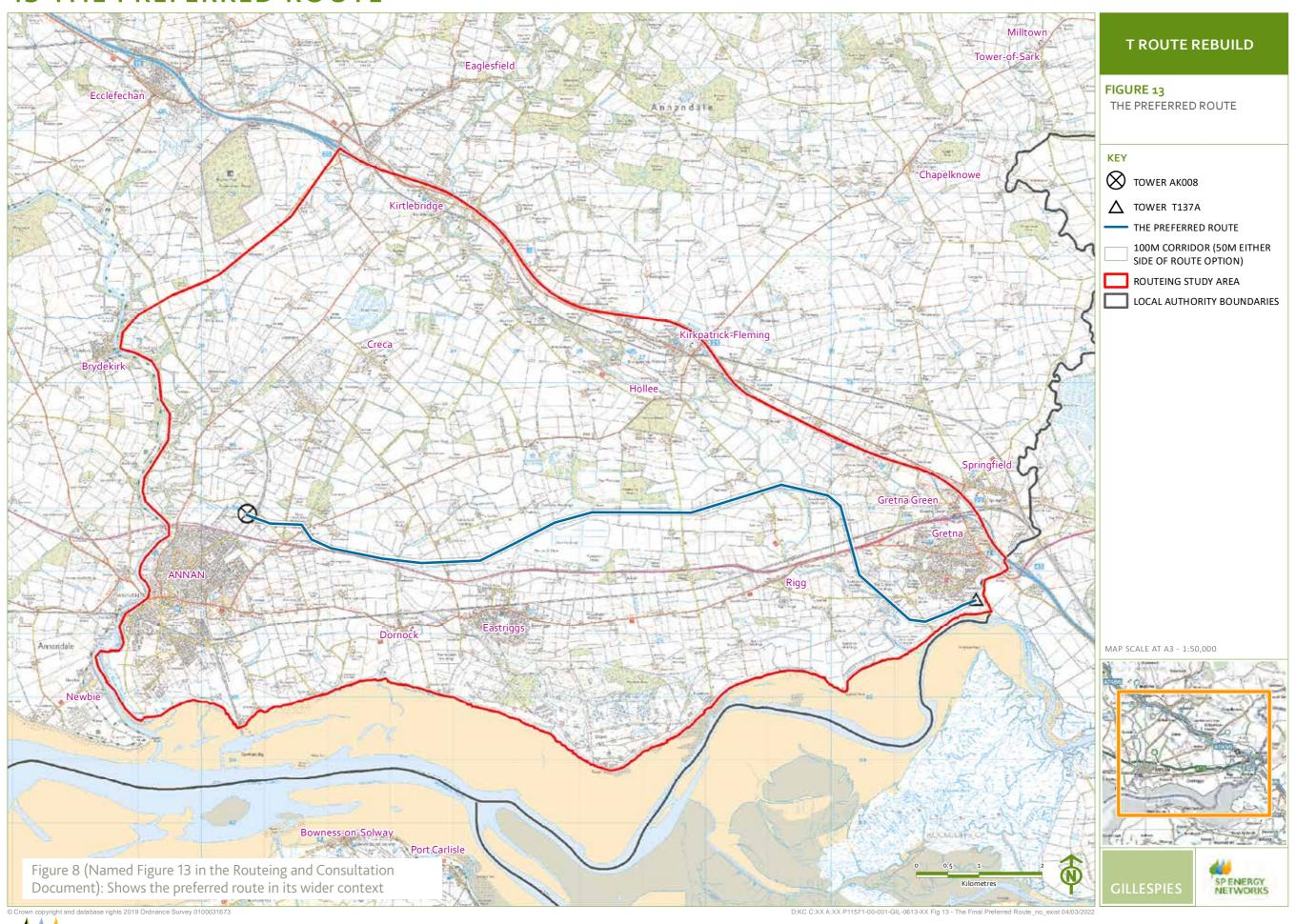




Figure 7 The Preferred Route

13 THE PREFERRED ROUTE



14 WHAT HAPPENS NEXT?

SP Energy Networks attaches great importance to early engagement with stakeholders and the public in advance of planning applications being made. This is to help it develop its projects in the best way and ensure that all parties with an interest in the T Route Rebuild Project continue to have access to up to date information and are given clear and easy ways in which to shape and inform the proposals as they develop during the pre-application stage.

Stakeholders and the general public will be consulted on both sides of the border - adopting a consistent approach to consultation in both countries to ensure that local communities are treated in the same way, despite the different governing bodies.

The responses received from the consultation process will be considered in combination with the findings of the Routeing and Consultation Document to enable SP Energy Networks to decide on the proposed route to be progressed to the Second Round of consultation and EIA (Environmental Impact Assessment) stage.

'Round Two Public Consultation' on the proposed route and detailed route alignment, is anticipated to be carried out later in 2022/ early 2023.

SP Energy Networks will be required to apply to Scottish Ministers for consent for the T Route Rebuild, in addition to applying for planning permission for the lines and associated works, including the removal of the existing steel lattice tower.

HOW DO I GET IN TOUCH?

The consultation period runs for 30 days between 11th July to 9th August 2022. People can comment in the following ways:

- By post, to the address opposite, allowing 7 days for receipt; and
- By email to TRoute@spenenergynetworks.co.uk.

Project Website:

https://www.spenergynetworks.co.uk/pages/trouterebuild.aspx

Email us at: TRoute@spenergynetworks.co.uk

Write to us at:

Brendan Tinney
T Route Rebuild
Land and Planning
55 Fullarton Drive
Cambuslang
G32 8FA

As part of the consultation, we would be grateful for your views on the following:

- The preferred route for the connection;
- Any of the alternative route options considered during the routeing process; and
- Any other issues, suggestions or feedback you would like SPEN to consider.

Please note that comments made at this stage are informal and are made to allow SPEN to determine whether changes to the route are necessary. An opportunity to comment formally to the Energy Consents Unit will follow at a later stage in the process following consultation by the Scottish Government once the application is submitted to them. Commenting at this stage does not remove the right or the potential need to comment on the final application once it is made to the Scottish Ministers.





CONSULTATION INFORMATION

THE CONSULTATION - HAVE YOUR SAY

Due to the age of the overhead line, SP Energy Networks needs to rebuild approximately 13.5km of the existing 132kV, steel tower connection (known as 'T Route'), which currently extends between 'AK Route' north of Annan to the shared license boundary with National Grid Energy Transmission (NGET) in the Solway Firth, south east of Gretna.

Usually we would hold public exhibitions and face to face consultation events. Unfortunately, due to the Coronavirus pandemic, temporary regulations have come into effect (Miscellaneous Temporary Modifications) (Coronavirus) (Scotland) Regulations 2020 and The Coronavirus (Scotland) Acts (Amendment of Expiry Dates) Regulations 2022 which means that this is not currently possible.

SP Energy Networks is therefore undertaking a 'virtual consultation' where the consultation material can be viewed online at the website website and we would welcome your views. The consultation is running between the 11th July and 9th August 2022. You will find more information and details of how to get in touch below.

Project website:

https://www.spenergynetworks.co.uk/pages/trouterebuild.aspx

THE PROJECT

There are three main elements to the project which can be seen on Figure 1 below:

- The existing steel lattice tower line forming 'T Route' will be rebuilt as a wood pole line on a different route between a point close to tower AK008 north of Annan and tower T137A, south of Gretna. The towers used will be single trident wood poles with two double 'H poles' required at the east and west ends of the route respectively. A preferred route has been established and is the subject of this consultation.
- Additionally, one new terminal steel lattice tower will be needed adjacent to the AK Route near Annan and two new towers will be required at the NGET boundary south of Gretna.
- The existing 132kV steel lattice towers along the redundant section of the route will be dismantled, removed and the ground restored following construction of the replacement overhead line.



Existing steel lattice tower line forming the T Route



Single circuit steel lattice tower



Typical Trident single wood pole Typical double wood 'H Pole'



THE PREFERRED ROUTE

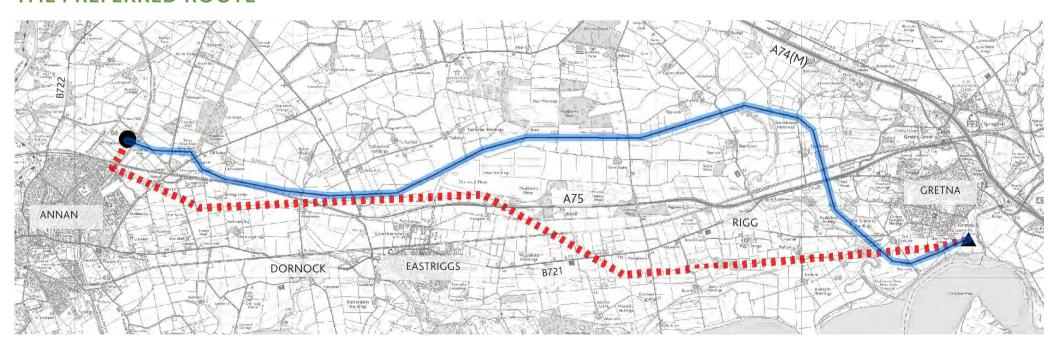


Figure 1 The Preferred Route



EXISTING STEEL LATTICE TOWER LINE TO BE REMOVED **BETWEEN TOWERS AK008** AND T137A

PREFERRED ROUTE FOR OVERHEAD LINE USING WOOD POLES. INCLUDES A 50M ALLOWANCE EITHER SIDE TO ALLOW FOR SITING AT **DETAILED DESIGN**

https://www.spenergynetworks.co.uk/pages/trouterebuild.aspx

Cambuslang G32 8FA

From:

Tinney, Brendan < Btinney@spenergynetworks.co.uk >

Sent:

08 July 2022 16:28

To: Cc: canonbieanddcc@gmail.com Wylie, Colin; Lindsay Robinson

Subject:

Consultation for removal of steel tower overhead line and replacement wood pole overhead line.

Attachments:

Poster.pdf

Dear Carol Midwood,

FAO Canonbie and District community council

To comply with the obligations of its transmission licence, SP Transmission plc (SPT), on behalf of SP Energy Networks intends to submit an application for consent under section 37 of the Electricity Act 1989 to rebuild approximately 13.5km of the existing 132kV overhead line (T Route), which currently extends between Tower No 8 (AK008) on the AK Route north of Annan to Tower T137A at the shared license boundary with National Grid Energy Transmission (NGET) in the Solway Firth, south of Gretna and as shown on the attached information poster.

To summarise the likely works:

- The existing steel lattice tower line forming the T Route will be rebuilt as a wood pole line between a point close to tower AK008 and tower T137A (please refer to the attached poster which shows the preferred option). The towers used will be single trident wood poles with two double 'H poles' required at the east and west wends of the route respectively. A preferred route has been established and is the subject of this consultation.
- Additionally, a new terminal steel lattice tower will be needed adjacent to the AK Route near Annan near tower AK008.
- Two new steel towers will be required at the NGET boundary south of Gretna on the same angle as the existing electric line near tower T137A.
- The existing 132kV steel lattice towers along the redundant section of the route will be dismantled, removed and the ground restored following construction of the replacement overhead line.

To help plan the route of this proposed connection, Gillespies have been appointed by SP Energy Networks to carry out a routeing study, assist with consultation and co-ordinate the production of an Environmental Impact Assessment.

The consultation will run for 30 days from the 11th July to the 9th August. The project website can be found at: https://www.spenergynetworks.co.uk/pages/trouterebuild.aspx

All the consultation documents can be downloaded from the website, including the Routeing and Consultation Documents (Volume I Main Report and Volume 2 the Technical Appendices and Figures).

We would welcome your consultation responses during the consultation period and would also like to offer a Microsoft Teams call at a time and date of your choosing to allow the community council to ask any questions you might have of the project team. If this is something you would be interested in, please confirm and provide suggested dates and times and we will look to coordinate this.

Contact details for the responses are included at the end of Volume 1 of the Routeing and Consultation Document and are as follows:

Emails address: Troute@spenergynetworks.co.uk

By post to: Brendan Tinney T Route Rebuild SP Energy Networks, 55 Fullarton Drive, Cambuslang, Glasgow, G32 8FA

Please note, it is important that consultation responses to the proposals are made through these channels rather than directly to Gillespies.

Please could your organisation acknowledge receipt of this email.

With many thanks for your kind assistance during the consultation period.

Regards, Brendan Tinney.



Brendan Tinney | Environmental Planner | Land & Planning Tel: 0141 614 1629 | Int: 41629 | Mob: 07753 624 975

PRINCIPAL PARTNER FOR COP26









Central and Southern Scotland Connections 0845 270 0783 General enquiries 0330 10 10 444 Cheshire, Merseyside, North Wales & North Shropshire Connections 0845 270 0783 General enquiries 0330 10 10 444



Internal Use

Please consider the environment before printing this email.

Please consider the environment before printing this email.

If you have received this message in error, please notify the sender and immediately delete this message and any attachment hereto and/or copy hereof, as such message contains confidential information intended solely for the individual or entity to whom it is addressed. The use or disclosure of such information to third parties is prohibited by law and may give rise to civil or criminal liability.

The views presented in this message are solely those of the author(s) and do not necessarily represent the opinion of Scottish Power Energy Networks Holdings Ltd. or any company of its group. Neither Scottish Power Energy Networks Holdings Ltd. nor any company of its group guarantees the integrity, security or proper receipt of this message. Likewise, neither Scottish Power Energy Networks Holdings Ltd. nor any company of its group accepts any liability whatsoever for any possible damages arising from, or in connection with, data interception, software viruses or manipulation by third parties.

From:

Tinney, Brendan < Btinney@spenergynetworks.co.uk >

Sent:

08 July 2022 16:25

To: Cc: yvonne.panczak@gmail.com Wylie, Colin; Lindsay Robinson

Subject:

Consultation for removal of steel tower overhead line and replacement wood pole overhead line.

Attachments:

Poster.pdf

Dear Yvonne Panczak,

FAO Cummertrees and Cummertrees West Community Council

To comply with the obligations of its transmission licence, SP Transmission plc (SPT), on behalf of SP Energy Networks intends to submit an application for consent under section 37 of the Electricity Act 1989 to rebuild approximately 13.5km of the existing 132kV overhead line (T Route), which currently extends between Tower No 8 (AK008) on the AK Route north of Annan to Tower T137A at the shared license boundary with National Grid Energy Transmission (NGET) in the Solway Firth, south of Gretna and as shown on the attached information poster.

To summarise the likely works:

- The existing steel lattice tower line forming the T Route will be rebuilt as a wood pole line between a point close to tower AK008 and tower T137A (please refer to the attached poster which shows the preferred option). The towers used will be single trident wood poles with two double 'H poles' required at the east and west wends of the route respectively. A preferred route has been established and is the subject of this consultation.
- Additionally, a new terminal steel lattice tower will be needed adjacent to the AK Route near Annan near tower AK008.
- Two new steel towers will be required at the NGET boundary south of Gretna on the same angle as the existing electric line near tower T137A.
- The existing 132kV steel lattice towers along the redundant section of the route will be dismantled, removed and the ground restored following construction of the replacement overhead line.

To help plan the route of this proposed connection, Gillespies have been appointed by SP Energy Networks to carry out a routeing study, assist with consultation and co-ordinate the production of an Environmental Impact Assessment.

The consultation will run for 30 days from the 11th July to the 9th August. The project website can be found at: https://www.spenergynetworks.co.uk/pages/trouterebuild.aspx

All the consultation documents can be downloaded from the website, including the Routeing and Consultation Documents (Volume I Main Report and Volume 2 the Technical Appendices and Figures).

We would welcome your consultation responses during the consultation period and would also like to offer a Microsoft Teams call at a time and date of your choosing to allow the community council to ask any questions you might have of the project team. If this is something you would be interested in, please confirm and provide suggested dates and times and we will look to coordinate this.

Contact details for the responses are included at the end of Volume 1 of the Routeing and Consultation Document and are as follows:

Emails address: <u>Troute@spenergynetworks.co.uk</u>

By post to: Brendan Tinney T Route Rebuild SP Energy Networks, 55 Fullarton Drive, Cambuslang, Glasgow, G32 8FA

Please note, it is important that consultation responses to the proposals are made through these channels rather than directly to Gillespies.

Please could your organisation acknowledge receipt of this email.

With many thanks for your kind assistance during the consultation period.

Regards, Brendan Tinney.



Brendan Tinney | Environmental Planner | Land & Planning Tel: 0141 614 1629 | Int: 41629 | Mob: 07753 624 975

PRINCIPAL PARTNER FOR COP26









Central and Southern Scotland Connections 0845 270 0783 General enquiries 0330 10 10 4444 Cheshire, Merseyside, North Wales & North Shropshire Connections 0845 270 0783 General enquiries 0330 10 10 444



Internal Use

Please consider the environment before printing this email.

Please consider the environment before printing this email.

If you have received this message in error, please notify the sender and immediately delete this message and any attachment hereto and/or copy hereof, as such message contains confidential information intended solely for the individual or entity to whom it is addressed. The use or disclosure of such information to third parties is prohibited by law and may give rise to civil or criminal liability.

The views presented in this message are solely those of the author(s) and do not necessarily represent the opinion of Scottish Power Energy Networks Holdings Ltd. or any company of its group. Neither Scottish Power Energy Networks Holdings Ltd. nor any company of its group guarantees the integrity, security or proper receipt of this message. Likewise, neither Scottish Power Energy Networks Holdings Ltd. nor any company of its group accepts any liability whatsoever for any possible damages arising from, or in connection with, data interception, software viruses or manipulation by third parties.

From:

Tinney, Brendan < Btinney@spenergynetworks.co.uk >

Sent:

08 July 2022 16:33

To:

amandatranter@hotmail.co.uk Wylie, Colin; Lindsay Robinson

Cc: Subject:

Consultation for removal of steel tower overhead line and replacement wood pole overhead line.

Attachments:

Poster.pdf

Dear Amanda Tranter,

FAO Gretna and Rigg community council

To comply with the obligations of its transmission licence, SP Transmission plc (SPT), on behalf of SP Energy Networks intends to submit an application for consent under section 37 of the Electricity Act 1989 to rebuild approximately 13.5km of the existing 132kV overhead line (T Route), which currently extends between Tower No 8 (AK008) on the AK Route north of Annan to Tower T137A at the shared license boundary with National Grid Energy Transmission (NGET) in the Solway Firth, south of Gretna and as shown on the attached information poster.

To summarise the likely works:

- The existing steel lattice tower line forming the T Route will be rebuilt as a wood pole line between a point close to tower AK008 and tower T137A (please refer to the attached poster which shows the preferred option). The towers used will be single trident wood poles with two double 'H poles' required at the east and west wends of the route respectively. A preferred route has been established and is the subject of this consultation.
- Additionally, a new terminal steel lattice tower will be needed adjacent to the AK Route near Annan near tower AK008.
- Two new steel towers will be required at the NGET boundary south of Gretna on the same angle as the existing electric line near tower T137A.
- The existing 132kV steel lattice towers along the redundant section of the route will be dismantled, removed and the ground restored following construction of the replacement overhead line.

To help plan the route of this proposed connection, Gillespies have been appointed by SP Energy Networks to carry out a routeing study, assist with consultation and co-ordinate the production of an Environmental Impact Assessment.

The consultation will run for 30 days from the 11th July to the 9th August. The project website can be found at: https://www.spenergynetworks.co.uk/pages/trouterebuild.aspx

All the consultation documents can be downloaded from the website, including the Routeing and Consultation Documents (Volume I Main Report and Volume 2 the Technical Appendices and Figures).

We would welcome your consultation responses during the consultation period and would also like to offer a Microsoft Teams call at a time and date of your choosing to allow the community council to ask any questions you might have of the project team. If this is something you would be interested in, please confirm and provide suggested dates and times and we will look to coordinate this.

Contact details for the responses are included at the end of Volume 1 of the Routeing and Consultation Document and are as follows:

Emails address: Troute@spenergynetworks.co.uk

By post to: Brendan Tinney T Route Rebuild

SP Energy Networks, 55 Fullarton Drive, Cambuslang, Glasgow,

Internal Use

Please consider the environment before printing this email.

If you have received this message in error, please notify the sender and immediately delete this message and any attachment hereto and/or copy hereof, as such message contains confidential information intended solely for the individual or entity to whom it is addressed. The use or disclosure of such information to third parties is prohibited by law and may give rise to civil or criminal liability.

The views presented in this message are solely those of the author(s) and do not necessarily represent the opinion of Scottish Power Energy Networks Holdings Ltd. or any company of its group. Neither Scottish Power Energy Networks Holdings Ltd. nor any company of its group guarantees the integrity, security or proper receipt of this message. Likewise, neither Scottish Power Energy Networks Holdings Ltd. nor any company of its group accepts any liability whatsoever for any possible damages arising from, or in connection with, data interception, software viruses or manipulation by third parties.

Regards, Brendan Tinney.



Brendan Tinney | Environmental Planner | Land & Planning Tel: 0141 614 1629 | Int: 41629 | Mob: 07753 624 975

PRINCIPAL PARTNER FOR COP26









Central and Southern Scotland Connections 0845 270 0783 General enquiries 0330 10 10 444 Cheshire, Merseyside, North Wales & North Shropshire Connections 0845 270 0783 General enquiries 0330 10 10 444



Internal Use

Please consider the environment before printing this email.

If you have received this message in error, please notify the sender and immediately delete this message and any attachment hereto and/or copy hereof, as such message contains confidential information intended solely for the individual or entity to whom it is addressed. The use or disclosure of such information to third parties is prohibited by law and may give rise to civil or criminal liability.

information to third parties is prohibited by law and may give rise to civil or criminal liability.

The views presented in this message are solely those of the author(s) and do not necessarily represent the opinion of Scottish Power Energy Networks Holdings Ltd. or any company of its group. Neither Scottish Power Energy Networks Holdings Ltd. nor any company of its group guarantees the integrity, security or proper receipt of this message. Likewise, neither Scottish Power Energy Networks Holdings Ltd. nor any company of its group accepts any liability whatsoever for any possible damages arising from, or in connection with, data interception, software viruses or manipulation by third parties.

From:

Tinney, Brendan < Btinney@spenergynetworks.co.uk >

Sent:

08 July 2022 16:43

To: Cc: amanda.craig2@btinternet.com Wylie, Colin; Lindsay Robinson

Subject:

Consultation for removal of steel tower overhead line and replacement wood pole overhead line.

Attachments:

Poster.pdf

Dear Amanda Craig,

FAO Hoddom and Ecclefechan community council

To comply with the obligations of its transmission licence, SP Transmission plc (SPT), on behalf of SP Energy Networks intends to submit an application for consent under section 37 of the Electricity Act 1989 to rebuild approximately 13.5km of the existing 132kV overhead line (T Route), which currently extends between Tower No 8 (AK008) on the AK Route north of Annan to Tower T137A at the shared license boundary with National Grid Energy Transmission (NGET) in the Solway Firth, south of Gretna and as shown on the attached information poster.

To summarise the likely works:

- The existing steel lattice tower line forming the T Route will be rebuilt as a wood pole line between a point close to tower AK008 and tower T137A (please refer to the attached poster which shows the preferred option). The towers used will be single trident wood poles with two double 'H poles' required at the east and west wends of the route respectively. A preferred route has been established and is the subject of this consultation.
- Additionally, a new terminal steel lattice tower will be needed adjacent to the AK Route near Annan near tower AK008.
- Two new steel towers will be required at the NGET boundary south of Gretna on the same angle as the existing electric line near tower T137A.
- The existing 132kV steel lattice towers along the redundant section of the route will be dismantled, removed and the ground restored following construction of the replacement overhead line.

To help plan the route of this proposed connection, Gillespies have been appointed by SP Energy Networks to carry out a routeing study, assist with consultation and co-ordinate the production of an Environmental Impact Assessment.

The consultation will run for 30 days from the 11th July to the 9th August. The project website can be found at: https://www.spenergynetworks.co.uk/pages/trouterebuild.aspx

All the consultation documents can be downloaded from the website, including the Routeing and Consultation Documents (Volume I Main Report and Volume 2 the Technical Appendices and Figures).

We would welcome your consultation responses during the consultation period and would also like to offer a Microsoft Teams call at a time and date of your choosing to allow the community council to ask any questions you might have of the project team. If this is something you would be interested in, please confirm and provide suggested dates and times and we will look to coordinate this.

Contact details for the responses are included at the end of Volume 1 of the Routeing and Consultation Document and are as follows:

Emails address: Troute@spenergynetworks.co.uk

By post to: Brendan Tinney T Route Rebuild SP Energy Networks, 55 Fullarton Drive, Cambuslang, Glasgow, G32 8FA

Please note, it is important that consultation responses to the proposals are made through these channels rather than directly to Gillespies.

Please could your organisation acknowledge receipt of this email.

With many thanks for your kind assistance during the consultation period.

Regards, Brendan Tinney.



Brendan Tinney | Environmental Planner | Land & Planning Tel: 0141 614 1629 | Int: 41629 | Mob: 07753 624 975

PRINCIPAL PARTNER FOR COP26









Central and Southern Scotland Connections 0845 270 0783 General enquiries 0330 10 10 444 Cheshire, Merseyside, North Wales & North Shropshire Connections 0845 270 0783 General enquiries 0330 10 10 4444



Internal Use

Please consider the environment before printing this email.

If you have received this message in error, please notify the sender and immediately delete this message and any attachment hereto and/or copy hereof, as such message contains confidential information intended solely for the individual or entity to whom it is addressed. The use or disclosure of such information to third parties is prohibited by law and may give rise to civil or criminal liability.

The views presented in this message are solely those of the author(s) and do not necessarily represent the opinion of Scottish Power Energy Networks Holdings Ltd. or any company of its group. Neither Scottish Power Energy Networks Holdings Ltd. nor any company of its group guarantees the integrity, security or proper receipt of this message. Likewise, neither Scottish Power Energy Networks Holdings Ltd. nor any company of its group accepts any liability whatsoever for any possible damages arising from, or in connection with, data interception, software viruses or manipulation by third parties.

From:

Tinney, Brendan < Btinney@spenergynetworks.co.uk >

Sent:

08 July 2022 16:38

To: Cc: buckleyellen902@gmail.com Wylie, Colin; Lindsay Robinson

Subject:

Consultation for removal of steel tower overhead line and replacement wood pole overhead line.

Attachments:

Poster.pdf

Dear Mike Buckley,

FAO Kirkpatrick Fleming and District community council

To comply with the obligations of its transmission licence, SP Transmission plc (SPT), on behalf of SP Energy Networks intends to submit an application for consent under section 37 of the Electricity Act 1989 to rebuild approximately 13.5km of the existing 132kV overhead line (T Route), which currently extends between Tower No 8 (AK008) on the AK Route north of Annan to Tower T137A at the shared license boundary with National Grid Energy Transmission (NGET) in the Solway Firth, south of Gretna and as shown on the attached information poster.

To summarise the likely works:

- The existing steel lattice tower line forming the T Route will be rebuilt as a wood pole line between a point close to tower AK008 and tower T137A (please refer to the attached poster which shows the preferred option). The towers used will be single trident wood poles with two double 'H poles' required at the east and west wends of the route respectively. A preferred route has been established and is the subject of this consultation.
- Additionally, a new terminal steel lattice tower will be needed adjacent to the AK Route near Annan near tower AK008.
- Two new steel towers will be required at the NGET boundary south of Gretna on the same angle as the existing electric line near tower T137A.
- The existing 132kV steel lattice towers along the redundant section of the route will be dismantled, removed and the ground restored following construction of the replacement overhead line.

To help plan the route of this proposed connection, Gillespies have been appointed by SP Energy Networks to carry out a routeing study, assist with consultation and co-ordinate the production of an Environmental Impact Assessment.

The consultation will run for 30 days from the 11th July to the 9th August. The project website can be found at: https://www.spenergynetworks.co.uk/pages/trouterebuild.aspx

All the consultation documents can be downloaded from the website, including the Routeing and Consultation Documents (Volume I Main Report and Volume 2 the Technical Appendices and Figures).

We would welcome your consultation responses during the consultation period and would also like to offer a Microsoft Teams call at a time and date of your choosing to allow the community council to ask any questions you might have of the project team. If this is something you would be interested in, please confirm and provide suggested dates and times and we will look to coordinate this.

Contact details for the responses are included at the end of Volume 1 of the Routeing and Consultation Document and are as follows:

Emails address: Troute@spenergynetworks.co.uk

By post to: Brendan Tinney T Route Rebuild SP Energy Networks, 55 Fullarton Drive, Cambuslang, Glasgow, G32 8FA

Please note, it is important that consultation responses to the proposals are made through these channels rather than directly to Gillespies.

Please could your organisation acknowledge receipt of this email.

With many thanks for your kind assistance during the consultation period.

Regards, Brendan Tinney.



Brendan Tinney | Environmental Planner | Land & Planning Tel: 0141 614 1629 | Int: 41629 | Mob: 07753 624 975

PRINCIPAL PARTNER FOR COP26









Central and Southern Scotland Connections 0845 270 0783 General enquiries 0330 10 10 444 Cheshire, Merseyside, North Wales & North Shropshire Connections 0845 270 0783 General enquiries 0330 10 10 444



Internal Use

Please consider the environment before printing this email.

Please consider the environment before printing this email.

If you have received this message in error, please notify the sender and immediately delete this message and any attachment hereto and/or copy hereof, as such message contains confidential information intended solely for the individual or entity to whom it is addressed. The use or disclosure of such information to third parties is prohibited by law and may give rise to civil or criminal liability.

The views presented in this message are solely those of the author(s) and do not necessarily represent the opinion of Scottish Power Energy Networks Holdings Ltd. or any company of its group. Neither Scottish Power Energy Networks Holdings Ltd. nor any company of its group guarantees the integrity, security or proper receipt of this message. Likewise, neither Scottish Power Energy Networks Holdings Ltd. nor any company of its group accepts any liability whatsoever for any possible damages arising from, or in connection with, data interception, software viruses or manipulation by third parties.

From:

Tinney, Brendan < Btinney@spenergynetworks.co.uk >

Sent:

08 July 2022 16:41

To:

eiirving44@gmail.com

Cc:

Wylie, Colin; Lindsay Robinson

Subject:

Consultation for removal of steel tower overhead line and replacement wood pole overhead line.

Attachments:

Poster.pdf

Dear Elaine Irving,

FAO Kirtle and Eaglesfield community council

To comply with the obligations of its transmission licence, SP Transmission plc (SPT), on behalf of SP Energy Networks intends to submit an application for consent under section 37 of the Electricity Act 1989 to rebuild approximately 13.5km of the existing 132kV overhead line (T Route), which currently extends between Tower No 8 (AK008) on the AK Route north of Annan to Tower T137A at the shared license boundary with National Grid Energy Transmission (NGET) in the Solway Firth, south of Gretna and as shown on the attached information poster.

To summarise the likely works:

- The existing steel lattice tower line forming the T Route will be rebuilt as a wood pole line between a point close to tower AK008 and tower T137A (please refer to the attached poster which shows the preferred option). The towers used will be single trident wood poles with two double 'H poles' required at the east and west wends of the route respectively. A preferred route has been established and is the subject of this consultation.
- Additionally, a new terminal steel lattice tower will be needed adjacent to the AK Route near Annan near tower AK008.
- Two new steel towers will be required at the NGET boundary south of Gretna on the same angle as the existing electric line near tower T137A.
- The existing 132kV steel lattice towers along the redundant section of the route will be dismantled, removed and the ground restored following construction of the replacement overhead line.

To help plan the route of this proposed connection, Gillespies have been appointed by SP Energy Networks to carry out a routeing study, assist with consultation and co-ordinate the production of an Environmental Impact Assessment.

The consultation will run for 30 days from the 11th July to the 9th August. The project website can be found at: https://www.spenergynetworks.co.uk/pages/trouterebuild.aspx

All the consultation documents can be downloaded from the website, including the Routeing and Consultation Documents (Volume I Main Report and Volume 2 the Technical Appendices and Figures).

We would welcome your consultation responses during the consultation period and would also like to offer a Microsoft Teams call at a time and date of your choosing to allow the community council to ask any questions you might have of the project team. If this is something you would be interested in, please confirm and provide suggested dates and times and we will look to coordinate this.

Contact details for the responses are included at the end of Volume 1 of the Routeing and Consultation Document and are as follows:

Emails address: Troute@spenergynetworks.co.uk

By post to: Brendan Tinney T Route Rebuild SP Energy Networks, 55 Fullarton Drive, Cambuslang, Glasgow, G32 8FA

Please note, it is important that consultation responses to the proposals are made through these channels rather than directly to Gillespies.

Please could your organisation acknowledge receipt of this email.

With many thanks for your kind assistance during the consultation period.

Regards, Brendan Tinney.



Brendan Tinney | Environmental Planner | Land & Planning Tel: 0141 614 1629 | Int: 41629 | Mob: 07753 624 975

PRINCIPAL PARTNER FOR COP26









Central and Southern Scotland Connections 0845 270 0783 General enquiries 0330 10 10 4444 Cheshire, Merseyside, North Wales & North Shropshire Connections 0845 270 0783 General enquiries 0330 10 10 444



Internal Use

Please consider the environment before printing this email.

Please consider the environment before printing this email.

If you have received this message in error, please notify the sender and immediately delete this message and any attachment hereto and/or copy hereof, as such message contains confidential information intended solely for the individual or entity to whom it is addressed. The use or disclosure of such information to third parties is prohibited by law and may give rise to civil or criminal liability.

The views presented in this message are solely those of the author(s) and do not necessarily represent the opinion of Scottish Power Energy Networks Holdings Ltd. or any company of its group. Neither Scottish Power Energy Networks Holdings Ltd. nor any company of its group guarantees the integrity, security or proper receipt of this message. Likewise, neither Scottish Power Energy Networks Holdings Ltd. nor any company of its group accepts any liability whatsoever for any possible damages arising from, or in connection with, data interception, software viruses or manipulation by third parties.

From:

Tinney, Brendan < Btinney@spenergynetworks.co.uk >

Sent:

08 July 2022 16:31

To:

Wylie, Colin; Lindsay Robinson

Subject:

FW: Consultation for removal of steel tower overhead line and replacement wood pole overhead

line.

Attachments:

Poster.pdf

Sorry, didn't CC you.

Internal Use

From: Tinney, Brendan Sent: 08 July 2022 16:30

To: 'm.stewart703@btinternet.com' <m.stewart703@btinternet.com>

Subject: Consultation for removal of steel tower overhead line and replacement wood pole overhead line.

Dear Marion Stewart,

FAO Royal Burgh of Annan community council

To comply with the obligations of its transmission licence, SP Transmission plc (SPT), on behalf of SP Energy Networks intends to submit an application for consent under section 37 of the Electricity Act 1989 to rebuild approximately 13.5km of the existing 132kV overhead line (T Route), which currently extends between Tower No 8 (AK008) on the AK Route north of Annan to Tower T137A at the shared license boundary with National Grid Energy Transmission (NGET) in the Solway Firth, south of Gretna and as shown on the attached information poster.

To summarise the likely works:

- The existing steel lattice tower line forming the T Route will be rebuilt as a wood pole line between a point close to tower AK008 and tower T137A (please refer to the attached poster which shows the preferred option). The towers used will be single trident wood poles with two double 'H poles' required at the east and west wends of the route respectively. A preferred route has been established and is the subject of this consultation.
- Additionally, a new terminal steel lattice tower will be needed adjacent to the AK Route near Annan near tower AK008.
- Two new steel towers will be required at the NGET boundary south of Gretna on the same angle as the existing electric line near tower T137A.
- The existing 132kV steel lattice towers along the redundant section of the route will be dismantled, removed and the ground restored following construction of the replacement overhead line.

To help plan the route of this proposed connection, Gillespies have been appointed by SP Energy Networks to carry out a routeing study, assist with consultation and co-ordinate the production of an Environmental Impact Assessment.

The consultation will run for 30 days from the 11th July to the 9th August. The project website can be found at: https://www.spenergynetworks.co.uk/pages/trouterebuild.aspx

All the consultation documents can be downloaded from the website, including the Routeing and Consultation Documents (Volume I Main Report and Volume 2 the Technical Appendices and Figures).

We would welcome your consultation responses during the consultation period and would also like to offer a Microsoft Teams call at a time and date of your choosing to allow the community council to ask any questions you

might have of the project team. If this is something you would be interested in, please confirm and provide suggested dates and times and we will look to coordinate this.

Contact details for the responses are included at the end of Volume 1 of the Routeing and Consultation Document and are as follows:

Emails address: <u>Troute@spenergynetworks.co.uk</u>

By post to:
Brendan Tinney
T Route Rebuild
SP Energy Networks,
55 Fullarton Drive, Cambuslang,
Glasgow,
G32 8FA

Please note, it is important that consultation responses to the proposals are made through these channels rather than directly to Gillespies.

Please could your organisation acknowledge receipt of this email.

With many thanks for your kind assistance during the consultation period.

Regards, Brendan Tinney.



Brendan Tinney | Environmental Planner | Land & Planning Tel: 0141 614 1629 | Int: 41629 | Mob: 07753 624 975

PRINCIPAL PARTNER FOR COP26









Central and Southern Scotland Connections 0845 270 0783 General enquiries 0330 10 10 444 Cheshire, Merseyside, North Wales & North Shropshire Connections 0845 270 0783 General enquiries 0330 10 10 4444



Internal Use

Please consider the environment before printing this email.

Please consider the environment before printing this email.

If you have received this message in error, please notify the sender and immediately delete this message and any attachment hereto and/or copy hereof, as such message contains confidential information intended solely for the individual or entity to whom it is addressed. The use or disclosure of such information to third parties is prohibited by law and may give rise to civil or criminal liability.

The views presented in this message are solely those of the author(s) and do not necessarily represent the opinion of Scottish Power Energy Networks Holdings Ltd. or any company of its group. Neither Scottish Power Energy Networks Holdings Ltd. nor any company of its group guarantees the integrity, security or proper receipt of this message. Likewise, neither Scottish Power Energy Networks Holdings Ltd. nor any company of its group accepts any liability whatsoever for any possible damages arising from, or in connection with, data interception, software viruses or manipulation by third parties.

On 8 Jul 2022, at 16:35, Tinney, Brendan < Btinney@spenergynetworks.co.uk > wrote:

Dear Callum Mitchell,

FAO Springfield and Gretna Green community council

To comply with the obligations of its transmission licence, SP Transmission plc (SPT), on behalf of SP Energy Networks intends to submit an application for consent under section 37 of the Electricity Act 1989 to rebuild approximately 13.5km of the existing 132kV overhead line (T Route), which currently extends between Tower No 8 (AK008) on the AK Route north of Annan to Tower T137A at the shared license boundary with National Grid Energy Transmission (NGET) in the Solway Firth, south of Gretna and as shown on the attached information poster.

To summarise the likely works:

- The existing steel lattice tower line forming the T Route will be rebuilt as a wood pole line between a point close to tower AK008 and tower T137A (please refer to the attached poster which shows the preferred option). The towers used will be single trident wood poles with two double 'H poles' required at the east and west wends of the route respectively. A preferred route has been established and is the subject of this consultation.
- Additionally, a new terminal steel lattice tower will be needed adjacent to the AK Route near Annan near tower AK008.
- Two new steel towers will be required at the NGET boundary south of Gretna on the same angle as the existing electric line near tower T137A.
- The existing 132kV steel lattice towers along the redundant section of the route will be dismantled, removed and the ground restored following construction of the replacement overhead line.

To help plan the route of this proposed connection, Gillespies have been appointed by SP Energy Networks to carry out a routeing study, assist with consultation and co-ordinate the production of an Environmental Impact Assessment.

The consultation will run for 30 days from the 11th July to the 9th August. The project website can be found at:

https://www.spenergynetworks.co.uk/pages/trouterebuild.aspx

All the consultation documents can be downloaded from the website, including the Routeing and Consultation Documents (Volume I Main Report and Volume 2 the Technical Appendices and Figures).

We would welcome your consultation responses during the consultation period and would also like to offer a Microsoft Teams call at a time and date of your choosing to allow the community council to ask any questions you might have of the project team. If this is something you would be interested in, please confirm and provide suggested dates and times and we will look to coordinate this.

Contact details for the responses are included at the end of Volume 1 of the Routeing and Consultation Document and are as follows: Emails address: Troute@spenergynetworks.co.uk

By post to:
Brendan Tinney
T Route Rebuild
SP Energy Networks,
55 Fullarton Drive, Cambuslang,
Glasgow,
G32 8FA

Please note, it is important that consultation responses to the proposals are made through these channels rather than directly to Gillespies.

Please could your organisation acknowledge receipt of this email.

With many thanks for your kind assistance during the consultation period.

Regards, Brendan Tinney.



Internal Use

Please consider the environment before printing this email.

If you have received this message in error, please notify the sender and immediately delete this message and any attachment hereto and/or copy h such message contains confidential information intended solely for the individual or entity to whom it is addressed. The use or disclosure of such information to third parties is prohibited by law and may give rise to civil or criminal liability.

The views presented in this message are solely those of the author(s) and do not necessarily represent the opinion of Scottish Power Energy Netw Holdings Ltd. or any company of its group. Neither Scottish Power Energy Networks Holdings Ltd. nor any company of its group guarantees the int security or proper receipt of this message. Likewise, neither Scottish Power Energy Networks Holdings Ltd. nor any company of its group accepts a liability whatsoever for any possible damages arising from, or in connection with, data interception, software viruses or manipulation by third parties

Allerdale

From: Planning Section ABC <planning@allerdale.gov.uk>

Sent: 21 October 2021 10:31
To: Lindsay Robinson

Subject: Automatic reply: T Route Rebuild Project - proposed viewpoint locations for LVIA

Follow Up Flag: Follow up Flag Status: Flagged

Thank you for your email which has been received by Allerdale Borough Council's Development Management Team.

If you are commenting on a planning application please be aware that all representations are made available for public inspection under the provisions of the Access to Information Act 1986. It is our usual practice to publish all comments on the Council's website. This is not a live system therefore your comments will not appear immediately on the website. The submitted details will be forwarded for the attention of the case officer who will, if necessary, contact you if clarity is needed on any of the matters raised.

You can use our website to check the progress of the application and view the Council's decision.

COVID 19 NOTICE

Please be aware that due to COVID-19, I am involved in providing essential services during this unprecedented national situation. During this period we are experiencing significant pressures and need to prioritise services for the most vulnerable in our communities; as such it may take longer for me to respond to any enquiries. Any email enquiries will be prioritised and the most urgent dealt with quickly.

Allerdale Borough Council
Allerdale House, Workington, Cumbria, CA14 3YJ

Follow us on:

Web: https://www.allerdale.gov.uk Twitter: https://twitter.com/allerdale

Facebook: https://www.facebook.com/Allerdale/

Download our new app, **myAllerdale**, from the <u>Google Play</u>, <u>Apple</u> and <u>Microsoft</u> stores. Report problems, find information and access our services. Or see our website for details: https://www.allerdale.gov.uk/en/contact-us/

EMAIL DISCLAIMER

The views expressed in this document are those of the individual and are not necessarily the same as the Council's.

This electronic transmission is only intended for the individual or entity to which it is addressed and may contain information that is privileged, confidential and exempt from disclosure. If you are not the intended recipient or employee or agents responsible for delivering the message to the intended recipient you are hereby notified that any dissemination, distribution or copying of this communication and its attachments is strictly prohibited. If you have received this communication in error please notify us by telephone and return the original communication and attachments to us at the e-mail address above. The Council is not responsible for any changes made to this message after it has been sent.

The information contained in this email, and any response to it, may be subject to disclosure as required by law including under the Freedom of Information Act 2000. Unless the information requested is exempt from disclosure, we cannot guarantee that we will not provide all or part of this email to a third party making a request for information.

This footnote also confirms that this email message has been swept for the presence of computer viruses.

BT

From: radionetworkprotection@bt.com

Sent: 05 August 2022 16:06

To: troute@spenergynetworks.co.uk; radionetworkprotection@bt.com

Cc: Lindsay Robinson

Subject: RE: **WID11909** Consultation for removal of steel tower overhead line and replacement wood

pole overhead line.

Thanks for your reply.

We will reassess o confirm when the co-ordinates are available later in the year.

Thanks

Lisa Smith Radio Planner

Networks



This email contains information from BT that might be privileged or confidential. And it's only meant for the person above. If that's not you, we're sorry - we must have sent it to you by mistake. Please email us to let us know, and don't copy or forward it to anyone else. Thanks.

We monitor our email systems and may record all our emails.

British Telecommunications plc R/O: 1 Braham Street, London E1 8EE Registered in England: No 1800000

British Telecommunications plc is authorised and regulated by Financial Conduct Authority for the provision of consumer credit

From: T Route Project <troute@spenergynetworks.co.uk>

Sent: 02 August 2022 13:46

To: radionetworkprotection < radionetworkprotection@bt.com>

Cc: Lindsay Robinson <Lindsay.Robinson@gillespies.co.uk>; T Route Project <troute@spenergynetworks.co.uk> **Subject:** RE: **WID11909** Consultation for removal of steel tower overhead line and replacement wood pole overhead line.

You don't often get email from troute@spenergynetworks.co.uk. Learn why this is important

Dear Debra,

Thank you for your email. At this stage there are no agreed pole or tower positions, although these will be plotted following conclusion of the public consultation exercise on the preferred route and review of feedback. For information though, as stated in the published Routeing and Consultation Document:

'While Trident wood pole structures have a typical standard height above ground of 11m to 16m (this includes the steel work and insulators to support the conductors or wires), individual pole heights are determined to meet statutory clearance requirements. For example, pole heights may be increased where circumstances dictate, e.g. road and rail crossings. Conversely, pole sizes may be reduced where there are short spans or localised changes in landform. Trident wood poles are typically 10 m - 22 m long. Once foundation depth (2.5 m) is subtracted and insulator height (1.6 m) included, the range of pole heights above ground is 9.1 m - 21.1 m.'

'The section of overhead line between poles is known as the 'span', with the distance between them known as the 'span length'. Span length is dependent on the same criteria as line height. On average, the span length for wood pole lines is 80 – 110m.'

'Tower height is used to regulate the statutory clearances required for conductor height, which is determined by the voltage of the overhead line (the higher the voltage, the greater the required safety clearance) and the span length required between towers. **The average height for 132kV towers ranges between 20m and 30m.'**

I hope the above information is of use. A second round of consultation will likely follow later in 2022, primarily as a reporting mechanism on any changes following review of feedback from the first consultation. Pole and tower locations will be shown at this stage and any final comments can be considered at this stage.

Kind regards, Brendan Tinney.



Brendan Tinney | Environmental Planner | Land & Planning Tel: 0141 614 1629 | Int: 41629 | Mob: 07753 624 975

PRINCIPAL PARTNER FOR COP26









Central and Southern Scotland Connections 0845 270 0783 General enquiries 0330 10 10 444 Cheshire, Merseyside, North Wales & North Shropshire Connections 0845 270 0783 General enquiries 0330 10 10 4444



From: Lindsay Robinson < Lindsay.Robinson@gillespies.co.uk >

Sent: 27 July 2022 13:56

To: T Route Project <troute@spenergynetworks.co.uk>

Subject: FW: **WID11909** Consultation for removal of steel tower overhead line and replacement wood pole

overhead line.

EXTERNAL SENDER: Be cautious, especially with links and attachments. Report phishing if suspicious.

Hi Brendan

Please see below consultation response received from BT. Can I leave you to reply?

Kind regards

Lindsay Robinson Principal Landscape Architect **GILLESPIES LLP**

Office 0113 2470550

Please note that I work part time Wednesday to Friday.

5th Floor, Phoenix House, 3 South Parade, Leeds, LS1 5QX.

www.gillespies.co.uk







From: radionetworkprotection@bt.com <radionetworkprotection@bt.com>

Sent: 27 July 2022 13:44

To: Lindsay Robinson < Lindsay.Robinson@gillespies.co.uk >

Cc: <u>radionetworkprotection@bt.com</u>

Subject: **WID11909** Consultation for removal of steel tower overhead line and replacement wood pole overhead line.



OUR REF: WID11909

Thank you for your email dated 11/07/2022.

We have studied this OHL proposal to rebuild approximately 13.5km of the existing 132kV overhead line (T Route) using the co-ordinates listed below taken from the T-Route Rebuild Preferred Route option with respect to EMC and related problems to BT point-to-point microwave radio links.

The initial review is that the Project indicated should not cause interference to BT's current and presently planned radio network.

Area covered includes:

320757, 568137

324669, 567939

328139, 568222

329144, 568162

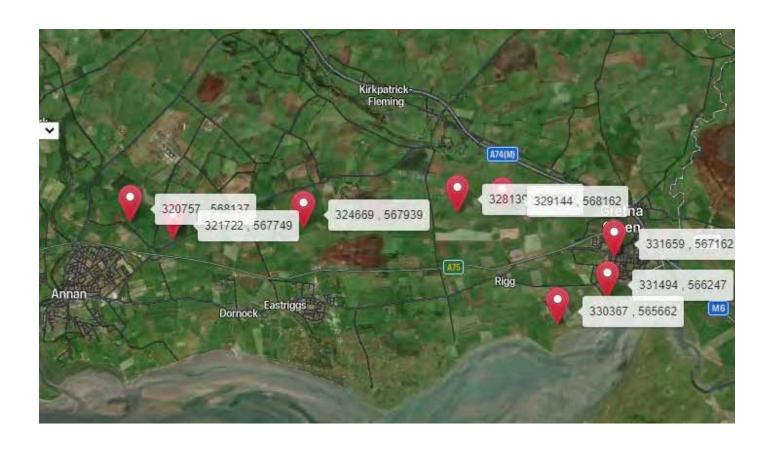
331659, 567162

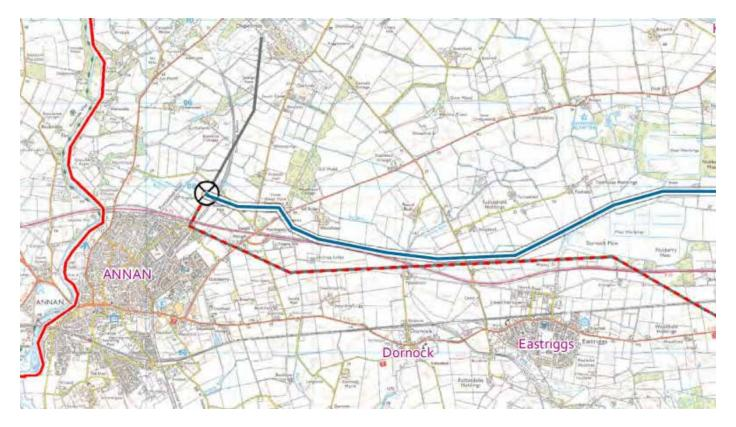
331494, 566247

330367, 565662

321722, 567749

Please confirm exact location co-ordinates for structures at height so that we can provide a more accurate response if required as the co-ordinates shown have been mapped to show area coverage.





Please direct all queries to radionetworkprotection@bt.com

Debra Baldwin

Radio Planner Networks - Engineering Services Radio Planning

T: +44 331 6241096 M: +44 7483 912588



This email contains information from BT that might be privileged or confidential. And it's only meant for the person above. If that's not you, we're sorry - we must have sent it to you by mistake. Please email us to let us know, and don't copy or forward it to anyone else. Thanks.

We monitor our email systems and may record all our emails.

British Telecommunications plc

R/O : One Braham, 1 Braham Street, London E1 8EE

Registered in England: No 1800000

From: Lindsay Robinson < Lindsay.Robinson@gillespies.co.uk >

Sent: 11 July 2022 13:25

To: radionetworkprotection < radionetworkprotection@bt.com>

Subject: **WID11909** Consultation for removal of steel tower overhead line and replacement wood pole

overhead line.

You don't often get email from lindsay.robinson@gillespies.co.uk. Learn why this is important

Dear Sir/ Madam

To comply with the obligations of its transmission licence, SP Transmission plc (SPT), on behalf of SP Energy Networks intend the Electricity Act 1989 to rebuild approximately 13.5km of the existing 132kV overhead line (T Route), which currently exte Annan to Tower T137A at the shared license boundary with National Grid Energy Transmission (NGET) in the Solway Firth, so Route Re-build The Preferred Route July 2022

To summarise the likely works:

• The existing steel lattice tower line forming the T Route will be rebuilt as a wood pole line between a point close to plan for details which shows a preferred option). The towers used will be single trident wood poles with two double 'H poles respectively. A preferred route has been established and is the subject of this consultation.

- Additionally, a new terminal steel lattice tower will be needed adjacent to the AK Route near Annan near tower AKO
- Two new steel towers will be required at the NGET boundary south of Gretna on the same angle as the existing elec
- The existing 132kV steel lattice towers along the redundant section of the route will be dismantled, removed and th replacement overhead line.

To help plan the route of this proposed connection, Gillespies have been appointed by SP Energy Networks to carry out a ro production of an Environmental Impact Assessment.

The consultation will run for 30 days from the **11**th **July** to the **9**th **August** The project website can be found at https://www.spenergynetworks.co.uk/pages/trouterebuild.aspx

All the consultation documents can be downloaded from the website, including the Routeing and Consultation Documents (Volume I Main Report and Volume 2 the Technical Appendices and Figures).

We would welcome your consultation responses during the consultation period. Contact details for the responses are included at the end of Volume 1 of the Routeing and Consultation Document and are as follows:

Emails address: Troute@spenergynetworks.co.uk

By post to:
Brendan Tinney
T Route Rebuild
SP Energy Networks,
55 Fullarton Drive, Cambuslang,
Glasgow,
G32 8FA

Please note, it is important that consultation responses to the proposals are made through these channels rather than directly to Gillespies.

Please could your organisation acknowledge receipt of this email.

With many thanks for your kind assistance during the consultation period.

Yours faithfully

Lindsay Robinson
Principal Landscape Architect
GILLESPIES LLP

Office 0113 2470550

Please note that I work part time Wednesday to Friday.

5th Floor, Phoenix House, 3 South Parade, Leeds, LS1 5QX.

www.gillespies.co.uk







Registered office: Westgate House, 44 Hale Road, Hale, Cheshire, WA14 2EX T: +44 (0)161 928 7715 Partnership Number: OC303988 VAT Number: 260

This message is intended only for the individual(s) named. If you are not a named addressee you should delete the email from your system and you should not disseminate it. Email cannot be guaranteed as secure or error-free. Gillespies LLP does not accept liability for any errors or omissions in email and these contents do not give rise to any binding legal obligation upon Gillespies LLP unless confirmed on business notepaper. The company email is swept for viruses but Gillespies LLP cannot accept responsibility for any loss or damage arising from the use of this email or attachments.



Please consider the environment before printing this email

Please consider the environment before printing this email.

If you have received this message in error, please notify the sender and immediately delete this message and any attachment hereto and/or copy hereof, as such message contains confidential information intended solely for the individual or entity to whom it is addressed. The use or disclosure of such information to third parties is prohibited by law and may give rise to civil or criminal liability.

The views presented in this message are solely those of the author(s) and do not necessarily represent the opinion of Scottish Power, Ltd. or any company of its group. Neither Scottish Power, Ltd. nor any company of its group guarantees the integrity, security or proper receipt of this message. Likewise, neither Scottish Power, Ltd. nor any company of its group accepts any liability whatsoever for any possible damages arising from, or in connection with, data interception, software viruses or manipulation by third parties.

Environment Agency

From: Enquiries, Unit <enquiries@environment-agency.gov.uk>

Sent: 21 July 2022 12:40
To: Lindsay Robinson

Subject: 220721/SW02 RE: Consultation for removal of steel tower overhead line and replacement wood

pole overhead line.

Good afternoon Lindsay,

Your project appears to be in Scotland which is covered by the Scottish Envirnmental Protection Agency.

The EA only deal with matters in England.

Kind Regards

Steve Whittingslow

Customer Service Adviser National Customer Contact Centre - Part of National Operations Services Environment Agency

Tel: 03708 506 506

■ Web Site: www.gov.uk/environment-agency

So how did we do ...?

Our National Customer Contact Centre relies on customer feedback, so we really value your thoughts on how we are doing. We will always make changes where we can to improve our service. This will only take three minutes to complete:

http://www.smartsurvey.co.uk/s/NCCCcustomer/

Click an icon to keep in touch with us:-





From: Lindsay Robinson < Lindsay.Robinson@gillespies.co.uk>

Sent: 11 July 2022 11:57

To: Enquiries, Unit <enquiries@environment-agency.gov.uk>

Subject: Consultation for removal of steel tower overhead line and replacement wood pole overhead line.

You don't often get email from lindsay.robinson@gillespies.co.uk. Learn why this is important

Dear Sir/ Madam

To comply with the obligations of its transmission licence, SP Transmission plc (SPT), on behalf of SP Energy Networks intend the Electricity Act 1989 to rebuild approximately 13.5km of the existing 132kV overhead line (T Route), which currently exte Annan to Tower T137A at the shared license boundary with National Grid Energy Transmission (NGET) in the Solway Firth, so Route Re-build_The Preferred Route_July 2022

To summarise the likely works:

- The existing steel lattice tower line forming the T Route will be rebuilt as a wood pole line between a point close to plan for details which shows a preferred option). The towers used will be single trident wood poles with two double 'H poles respectively. A preferred route has been established and is the subject of this consultation.
- Additionally, a new terminal steel lattice tower will be needed adjacent to the AK Route near Annan near tower AKO
- Two new steel towers will be required at the NGET boundary south of Gretna on the same angle as the existing elec
- The existing 132kV steel lattice towers along the redundant section of the route will be dismantled, removed and th replacement overhead line.

To help plan the route of this proposed connection, Gillespies have been appointed by SP Energy Networks to carry out a ro production of an Environmental Impact Assessment.

The consultation will run for 30 days from the **11**th **July** to the **9**th **August** The project website can be found at https://www.spenergynetworks.co.uk/pages/trouterebuild.aspx

All the consultation documents can be downloaded from the website, including the Routeing and Consultation Documents (Volume I Main Report and Volume 2 the Technical Appendices and Figures).

We would welcome your consultation responses during the consultation period. Contact details for the responses are included at the end of Volume 1 of the Routeing and Consultation Document and are as follows:

Emails address: <u>Troute@spenergynetworks.co.uk</u>

By post to:
Brendan Tinney
T Route Rebuild
SP Energy Networks,
55 Fullarton Drive, Cambuslang,
Glasgow,
G32 8FA

Please note, it is important that consultation responses to the proposals are made through these channels rather than directly to Gillespies.

Please could your organisation acknowledge receipt of this email.

With many thanks for your kind assistance during the consultation period.

Yours faithfully

Lindsay Robinson
Principal Landscape Architect
GILLESPIES LLP

Please note that I work part time Wednesday to Friday.

5th Floor, Phoenix House, 3 South Parade, Leeds, LS1 5QX.

www.gillespies.co.uk





Registered office: Westgate House, 44 Hale Road, Hale, Cheshire, WA14 2EX T: +44 (0)161 928 7715 Partnership Number: OC303988 VAT Number: 260 037 887

This message is intended only for the individual(s) named. If you are not a named addressee you should delete the email from your system and you should not disseminate it. Email cannot be guaranteed as secure or error-free. Gillespies LLP does not accept liability for any errors or omissions in email and these contents do not give rise to any binding legal obligation upon Gillespies LLP unless confirmed on business notepaper. The company email is swept for viruses but Gillespies LLP cannot accept responsibility for any loss or damage arising from the use of this email or attachments.



Please consider the environment before printing this email

Information in this message may be confidential and may be legally privileged. If you have received this message by mistake, please notify the sender immediately, delete it and do not copy it to anyone else. We have checked this email and its attachments for viruses. But you should still check any attachment before opening it. We may have to make this message and any reply to it public if asked to under the Freedom of Information Act, Data Protection Act or for litigation. Email messages and attachments sent to or from any Environment Agency address may also be accessed by someone other than the sender or recipient, for business purposes.

Forestry and Land Scotland

From: Emma.Kidston@forestryandland.gov.scot

Sent: 26 July 2022 15:58

To: Lindsay Robinson; Julie.Maxwell@forestryandland.gov.scot

Subject: RE: Consultation for removal of steel tower overhead line and replacement wood pole overhead

line.

Hi Lindsay,

Thanks for your email.

Having reviewed the attached plan, it appears that neither the existing or the proposed T Route overhead lines are located on land owned by Forestry and Land Scotland (The Scottish Ministers).

If you have any queries in relation to this, please do not hesitate to contact me.

Kind regards,

Emma Kidston | Forest Liaison Officer - Estates

Forestry and Land Scotland, South Region, Weavers Court, Forest Mill, Selkirk, TD7 5NY m: +44 (0) 7780004293 e: emma.kidston@forestryandland.gov.scot

Upcoming Planned Leave: 6th - 22nd August



Callitearachd agus Fearann Alba



Forestry and Land Scotland is an executive agency of the Scottish Government Consider the environment. Please don't print this e-mail unless you really need to.

From: Lindsay Robinson < Lindsay.Robinson@gillespies.co.uk>

Sent: 11 July 2022 13:34

To: Kidston E (Emma) < Emma. Kidston@forestryandland.gov.scot>; Maxwell J (Julie)

<Julie.Maxwell@forestryandland.gov.scot>

Subject: Consultation for removal of steel tower overhead line and replacement wood pole overhead line.

Dear Emma, Julie

To comply with the obligations of its transmission licence, SP Transmission plc (SPT), on behalf of SP Energy Networks intend the Electricity Act 1989 to rebuild approximately 13.5km of the existing 132kV overhead line (T Route), which currently exte Annan to Tower T137A at the shared license boundary with National Grid Energy Transmission (NGET) in the Solway Firth, so *Route Re-build_The Preferred Route_July 2022*

To summarise the likely works:

- The existing steel lattice tower line forming the T Route will be rebuilt as a wood pole line between a point close to plan for details which shows a preferred option). The towers used will be single trident wood poles with two double 'H poles respectively. A preferred route has been established and is the subject of this consultation.
- Additionally, a new terminal steel lattice tower will be needed adjacent to the AK Route near Annan near tower AKO
- Two new steel towers will be required at the NGET boundary south of Gretna on the same angle as the existing elec
- The existing 132kV steel lattice towers along the redundant section of the route will be dismantled, removed and th replacement overhead line.

To help plan the route of this proposed connection, Gillespies have been appointed by SP Energy Networks to carry out a ro production of an Environmental Impact Assessment.

The consultation will run for 30 days from the **11**th **July** to the **9**th **August** The project website can be found at https://www.spenergynetworks.co.uk/pages/trouterebuild.aspx

All the consultation documents can be downloaded from the website, including the Routeing and Consultation Documents (Volume I Main Report and Volume 2 the Technical Appendices and Figures).

We would welcome your consultation responses during the consultation period. Contact details for the responses

are included at the end of Volume 1 of the Routeing and Consultation Document and are as follows:

Emails address: Troute@spenergynetworks.co.uk

By post to:
Brendan Tinney
T Route Rebuild
SP Energy Networks,
55 Fullarton Drive, Cambuslang,
Glasgow,
G32 8FA

Please note, it is important that consultation responses to the proposals are made through these channels rather

than directly to Gillespies.

Please could your organisation acknowledge receipt of this email.

With many thanks for your kind assistance during the consultation period.

Yours faithfully

Lindsay Robinson
Principal Landscape Architect
GILLESPIES LLP

Office 0113 2470550

Please note that I work part time Wednesday to Friday.

5th Floor, Phoenix House, 3 South Parade, Leeds, LS1 5QX.

Registered office: Westgate House, 44 Hale Road, Hale, Cheshire, WA14 2EX T: +44 (0)161 928 7715 Partnership Number: OC303988 VAT Number: 260 037 887

This message is intended only for the individual(s) named. If you are not a named addressee you should delete the email from your system and you should not disseminate it. Email cannot be guaranteed as secure or error-free. Gillespies LLP does not accept liability for any errors or omissions in email and these contents do not give rise to any binding legal obligation upon Gillespies LLP unless confirmed on business notepaper. The company email is swept for viruses but Gillespies LLP cannot accept responsibility for any loss or damage arising from the use of this email or attachments



Please consider the environment before printing this email

This email has been received from an external party and has been swept for the presence of computer viruses. **********************************

This e-mail (and any files or other attachments transmitted with it) may contain confidential or privileged information and is intended solely for the attention of the addressee(s). Unauthorised use, disclosure, storage, copying or distribution of any part of this e-mail is not permitted. If you are not the intended recipient please destroy the email, remove any copies from your system and inform the sender immediately by return.

Communications with the Scottish Government and Forestry and Land Scotland may be monitored or recorded in order to secure the effective operation of the system and for other lawful purposes. The views or opinions contained within this e-mail may not necessarily reflect those of the Scottish Government or Forestry and Land Scotland.

********************************** ********



By email to:

Troute@spenergynetworks.co.uk

Brendan Tinney T Route Rebuild SP Energy Networks (Glasgow) Longmore House Salisbury Place Edinburgh EH9 1SH

sarah.hannon-bland@hes.scot

T: 0131 668 858

Our case ID: 300059635

09 August 2022

Dear Brendan Tinney

The Electricity Act 1989, Section 37 Application Removal of steel tower overhead line and replacement wood pole overhead line, between Tower No 8 (AK008) on the AK Route north of Annan to Tower T137A

Thank you for your email of 11 July 2022, which invited our pre-application comments on the above project. This letter contains our comments for our historic environment interests. Our remit is World Heritage Sites, scheduled monuments and their setting, category A-listed buildings and their setting, and gardens and designed landscapes (GDLs) and historic battlefields in their respective inventories.

Dumfries and Galloway archaeology and conservation services will also be able to offer advice on matters including unscheduled archaeology and category B and C-listed buildings.

Proposed Development

We understand that you are inviting us to comment on the proposals by SP Transmission plc (on behalf of SP Energy Networks), on route options for a replacement 132kV transmission overhead line (OHL) of approximately 13.5km (T Route), between Tower T137A south of Gretna, and Tower No 8 (AK008) on the AK Route, north of Annan.

We understand that the new OHL will consist of wood pole support structures of the 'Trident' design with a UPAS conductor and fibre optic cable which will be single wood poles, except at the ends of the route where two H-poles will be required to transition into the steel lattice towers. Two new steel lattice towers are understood to be proposed at the eastern end of the scheme near Gretna and one is proposed north of Annan. Following this, the existing steel lattice tower line from T093 to T137A, and Tower AK08 will be decommissioned and removed.



The works will involve excavation for wood pole and steel lattice tower foundations, construction of temporary access tracks, watercourse crossings, temporary construction compounds/laydown areas, hardstanding working areas at wood poles/towers, widening of existing routes and tree felling. The methodology for decommissioning is also proposed to include excavation of existing lattice tower foundations to a minimum depth of 1m.

We note that the project is still at an early stage and that detailed assessments of the routes and environmental constraints have not yet been carried out. We have reviewed the proposed route options provided against our remit and have provided comments on each of the route options in the attached annex. At this stage our comments are necessarily provisional, and we would welcome the opportunity to provide further detailed advice as the project progresses.

We hope that you find this response helpful, please do not hesitate to contact us if you wish to discuss any aspect in further detail at any point. The officer managing this case is Sarah Hannon-Bland and she can be contacted by phone on 0131 668 8873 or by email on sarah.hannon-bland@hes.scot.

Yours sincerely

Historic Environment Scotland



Annex

General comments

We have reviewed the consultation documents and supporting information provided. Our comments below have identified the assets within our remit which appear most likely to receive impacts from the Preferred Route and alternative routes.

Inventory Battlefields

Battle Of Sark (BTL 40)

The existing OHL passes through this Inventory historic battlefield. It enters the east edge of the battlefield near the north bank of the River Esk, where Northumberland's forces were recorded to have been pushed back into the high tide and drowned. The route continues west across the flat, low-lying ground between the River Sark and the Kirtle Water, north of the Lochmaben Stone (SM 3378) and English encampment, and through the fields around Old Graitney where much of the fighting occurred. The OHL then crosses the Kirtle Water and field west of the watercourse, across which English troops attempted to flee, and here associated archaeological remains may be buried within or under alluvial flood deposits from the River Esk.

All proposed route options will pass through this Inventory battlefield. As set out in the HES <u>Managing Change guidance on Historic Battlefields</u>, we would expect the consultants to follow a three-stage process for assessing impacts:

- (1) identify the current baseline
- (2) assess how the site will be affected by the proposed development
- (3) identify ways to avoid, reduce or compensate for negative impacts

To be in line with national planning policy, any adverse impacts on Inventory historic battlefields should be minimised. The main impacts from the proposals are likely to be direct, for example, alteration to the special qualities of the battlefield, such as damage to archaeological or other physical remains or features. The assessment should consider the archaeological significance of any area where ground disturbance is likely in relation to the overall battlefield. If the level of impact cannot be identified from desk-based assessment, the developer should ensure that this is assessed through appropriate survey or evaluation. If mitigation is required to address impacts, appropriate survey, excavation or recording should be proposed.

The developer should consult Dumfries and Galloway archaeological advisors about the details of any evaluation or mitigation fieldwork that may be necessary to define/protect/record remains relating to the Inventory battlefield.



Potential direct impacts

There are a number of historic environment assets in the vicinity of the proposed development which have been designated as being of national importance. We have provided further information regarding these assets, potential impacts, and mitigation below.

Scheduled monuments are protected under the Ancient Monuments and Archaeological Areas Act 1979 and in light of this, all works associated with the proposal must avoid direct impacts on these sites and contractors involved in the works should be made aware of this.

Potential impacts on the setting of assets

Potential impacts on the setting of heritage assets should be assessed using our <u>Managing Change guidance note on Setting</u> and any adverse impacts should be mitigated in line with that guidance. Mitigation measures to avoid or reduce impacts could include considering how to reduce the visual impact of the OHL towers by locating OHL towers sensitively and re-locating them, where necessary, away from heritage assets.

Specific comments on the proposed routes

Preferred Route

There are no scheduled monuments located within the route corridor, however there are a number of monuments in the vicinity of this route option:

- Lochmaben Stone, Standing Stone & Stone (SM 3378) is located on the edge of a raised area of sands and gravels at the confluence of the River Esk, Sark and Kirtle Water. This glacial erratic was used in the medieval period as a meeting place and border marker in the Scottish Marches and is associated with the Battle of Sark (BTL 40). The stone is also thought to have formerly been part of a prehistoric stone circle, and its site has expansive views to the south and southwest from the site out across the channel of the River Esk and Solway Firth which forms an important part of its setting and significance. The existing OHL can be seen in views to the north from this asset. The Preferred Route corridor may appear less prominent in views towards this monument from the south and removal of the existing OHL may have a positive impact on the setting of this monument.
- Redkirkmill, Enclosure 50m Wsw Of (SM 12086) is located on low-lying land to
 the south-west of the Kirtle Water and to the north of the existing OHL. This
 settlement enclosure, likely to be Iron Age in date, survives largely as belowground remains but in part as a slight earthwork. The existing OHL can be seen in



views to the south from this asset towards the Solway Firth. The Preferred Route corridor would move the OHL out of these views to the south and away to the north-east, which may have a positive impact on the setting of this monument.

• The Bracken, Enclosed Settlement And Droveway 370m Wsw Of (SM 11994) is located on a low ridge of a south-west facing slope above the former river floodplain of the Kirtle Water. This enclosed settlement and ditched droveway of probable Iron Age date survives both as below-ground remains and as two substantial earth and stone banks with separating ditch and entranceways. Evidence of Neolithic and Bronze Age activity has also been recorded on this site which indicates the location has long been an important and persistent place for human settlement activity. The site occupies a prominent position with wide views to the south and west which contribute to the understanding and appreciation of this monument as a defended settlement with views along the river valley and towards the Solway Firth.

The setting of the monument includes another existing lattice tower OHL to the north-west in views west along the droveway line and Kirtle Water. The Preferred Route corridor will introduce new infrastructure into views to the south from the monument within the flat open landscape, crossing this view to almost meet the existing OHL in the west. The cable and wood pole towers are likely to be visible in outward views from the monument looking towards the Solway Firth and across to Kirtle Water. The proposed OHL will have an adverse impact on the monument's setting as it will impact upon the immediate character of the landscape, however, we are content that the severity of this impact is not such that it raises issues of national importance.

• Calvertsholm, Settlement 110m N Of (SM 12128) is located to the west of Kirtle Water in a low-lying situation close to the river. The monument comprises an enclosed settlement and associated droveway, likely of Iron Age date. Just to the north are two prehistoric burial cairns at Calvertsholm Cottages (SM 11947 and SM 11950) and the associated settlement droveway passes the cairn (SM 11947) and appears to respect the earlier burial monument. The key elements of the settling of the settlement comprise the flat open former river floodplain which provides fertile agricultural land for the former settlement and existing farm, and the burial cairns on raised ground to the north. Views to the south of this monument take in an existing OHL and the proposed OHL route would be located to the south of this, therefore due to the distance of the proposed new OHL and the presence of existing infrastructure, it is unlikely that a replacement OHL within this corridor would raise issues of national interest for the setting of this monument.



- Calvertsholm Cottages, Cairn 315m Wnw Of (SM 11947) and Calvertsholm Cottages, Cairn 320m Nnw Of (SM 11950) are located on an area of raised ground overlooking the Kirtle Water to the east, with some longer distance views south towards the Solway Firth. These burial monuments likely date to the Early Bronze Age and form part of group of monuments in the area along the Kirtle Water. Views to the south of this monument take in an existing OHL and the proposed OHL route would be located to the south of this, therefore due to the distance of the proposed new OHL from these monuments and the presence of existing infrastructure, it is also unlikely that a replacement OHL within this corridor would raise issues of national interest for the setting of these monuments.
- Broats, enclosure 250m N of (SM 4087) is located on the lower slopes of a small hill east of the Dornock Burn, overlooking low-lying land with long distance views towards the Solway Firth. This settlement enclosure, likely to be Iron Age in date, survives largely as below-ground remains but in part as a slight earthwork. The site is presently crossed by another existing lattice tower OHL and the field in which is it located is enclosed by trees and hedgerow. The existing lattice tower OHL and two other existing wood pole OHL routes appear in longer views south towards the Solway Firth, therefore it is considered however that the level of impact to the setting of this monument would be similar to baseline conditions, following decommission and removal of the existing lattice tower OHL. Therefore, it is unlikely that a replacement OHL within this corridor would raise issues of national interest for the setting of this monument
- Woodhead, Enclosure 200m Ne Of (SM 4090) is located to the north of the farmstead of Woodhead on a slope above the Gill Burn. The enclosure is likely of prehistoric date and survives as below-ground remains. The site has clear views south towards the Solway Firth and the existing OHL can be seen in longer views to the south. The proposed route corridor will bring the new OHL closer to the monument along the line of the existing A75 road embankment to the south. It is considered however that the level of impact to the setting of this monument would be similar to baseline conditions. Therefore, it is unlikely that a replacement OHL within this corridor would raise issues of national interest for the setting of this monument.

Routes 1 and 2

This route follows the Preferred Route in the east, however there are several scheduled monuments in closer proximity to this route corridor. Impacts on their setting should be assessed and mitigation considered:

- Calvertsholm, Settlement 110m N Of (SM 12128)
- Calvertsholm Cottages, Cairn 315m Wnw Of (SM 11947)



- Calvertsholm Cottages, Cairn 320m Nnw Of (SM 11950)
- Broats, enclosure 250m N of (SM 4087)
- Woodfield, Enclosure 295m Ne Of (SM 12029)
- Woodhead, Enclosure 200m Ne Of (SM 4090)

There is also the potential for impacts on the setting of **Stapleton Tower (LB 3782)** to the south of Route 1. These impacts should be assessed, and mitigation considered.

Route 3

• This is the Preferred Route. Please see the comments previously provided.

Route 4

- Lochmaben Stone, Standing Stone & Stone (SM 3378) is located in close
 proximity to this route option which crosses the Battle of Sark (BTL 40) just north
 of this scheduled monument. Any assessment should consider the potential
 impact on views towards the OHL, as well as views towards the monument with
 the OHL appearing in the same view.
- The scheduled monuments known as Woodfield, Enclosure 295m Ne Of (SM 12029) and Woodhead, Enclosure 200m Ne Of (SM 4090) are located in the vicinity of this route corridor. Impacts on their setting should be assessed and mitigation considered.

Route 5

- This route corridor largely follows the existing OHL, including to the north-east of the scheduled monument known as Woodfield, Enclosure 295m Ne Of (SM 12029), where the route deviates slightly to accommodate the scheduled area. Direct impacts on the monument must be avoided and impacts on its setting should be assessed and mitigation considered.
- Woodhead, Enclosure 200m Ne Of (SM 4090) is located in the vicinity of this
 route corridor. Impacts on its setting should be assessed and mitigation
 considered.

Route 6

 Lochmaben Stone, Standing Stone & Stone (SM 3378) is located in close proximity to this route option which crosses the Battle of Sark (BTL 40) just north of this scheduled monument. Any assessment should consider the potential



impact on views towards the OHL, as well as views towards the monument with the OHL appearing in the same view.

- Westhills, Altar Stone 35m N Of (SM 11980) is located in the vicinity of this route
 option. It comprises a Roman altar stone occupying a locally prominent position,
 which overlooks the eastern Solway Firth. Impacts on its setting should be
 assessed and mitigation considered.
- The scheduled monuments known as Burnbrae, enclosure 270m W of (SM 12189) and Gleningle, enclosure 80m NE of (SM 12001) are located in the vicinity of this route corridor. These assets are settlement enclosures, likely to be Iron Age in date, and survive as below-ground remains situated on areas of slightly raised ground with views to the south towards the Solway Firth. This route corridor would be located to the south of SM 12189 and east of SM 12001. Impacts on their setting should be assessed and mitigation considered.
- There is also the potential for impacts on the setting of Dornock Village, Dornock House, Old Farmhouse and Steading, Including Detached Tall West Block (LB 3792) to the south of this route corridor. These impacts should be assessed, and mitigation considered.

Mitigation

If the Preferred Route is progressed, then mitigation by design will be required to ensure that the impacts on the setting of scheduled monuments are no worse than the impacts resulting from the current OHL. Mitigation to reduce impacts on the Battle of Sark (BTL 40) may also be necessary, due to machine movement, watercourse crossings, access tracks and works to tower foundations.

There may be potential for direct impacts on monuments, in particular Woodfield, Enclosure 295m Ne Of (SM 12029), during the construction and use of temporary access tracks. The monument should be marked out and signposted to protect the scheduled area from accidental damage during any access track construction and decommissioning works. Given that the site of the existing lattice tower north-east of SM 12029 is located less than 30m from the scheduled area, additional fencing (such as Heras fencing) may help protect the monument during any decommissioning works, including excavation around the concrete lattice tower foundations. The tower must be felled outside and away from the scheduled area. All workers in the area should also be briefed about the presence, sensitivity, and legal protection of the monument (SM 12029).



We would be happy to discuss potential mitigation options as the development progresses and recommend that further discussion with ourselves is carried out as early as possible to allow us to provide constructive advice at a useful stage in the process.

Summary

Overall, we consider that Preferred Route option (Route 3) raises the least concern for our interests. The potential for impacts on the setting of scheduled monuments should be addressed during the assessment, scheme design, and consideration of any necessary mitigation.

Routes 1, 2, and 6 have greater potential for adverse impacts on the setting of more scheduled monuments than Route 3.

Routes 4 and 5 have greater potential for adverse impacts on the setting of scheduled monuments, due to the close proximity of Lochmaben Stone, Standing Stone & Stone (SM 3378) to Route 4 and Woodfield, Enclosure 295m Ne Of (SM 12029), to Route 5.

We recommend that further consultation is undertaken with us to discuss the potential effects of the proposals and potential mitigation for those impacts as the design of the project progresses.

Historic Environment Scotland 09 August 2022

MoD - RAF

From: DES ADEWS-RSP Safeguarding (MULTIUSER) < DESADEWS-RSPSafeguarding@mod.gov.uk>

Sent: 12 July 2022 14:05
To: Lindsay Robinson

Subject: 20220712-REPLY Consultation for removal of steel tower overhead line and replacement wood

pole overhead line.

Attachments: T_Route_Rebuild_The_Preferred_Route_July_2022.pdf; RE: 20220711-POWERLINE PROPOSAL-

Consultation for removal of steel tower overhead line and replacement wood pole overhead line.

OFFICIAL-SENSITIVE

Good Afternoon,

Thank you for supplying the grid references.

The assessor has no concerns with this application.

Regards

Moira

Moira Wilson RSP Safeguarding e-mail DESADEWS-RSPSafeguarding(MULTIUSER)@mod.gov.uk RAF Henlow Tel. 03001514817

From: Lindsay Robinson <Lindsay.Robinson@gillespies.co.uk>

Sent: 11 July 2022 14:05

To: DES ADEWS-RSP Safeguarding (MULTIUSER) < DESADEWS-RSPSafeguarding@mod.gov.uk>

Subject: Consultation for removal of steel tower overhead line and replacement wood pole overhead line.

Dear Sir/ Madam

To comply with the obligations of its transmission licence, SP Transmission plc (SPT), on behalf of SP Energy Networks intend the Electricity Act 1989 to rebuild approximately 13.5km of the existing 132kV overhead line (T Route), which currently exte Annan to Tower T137A at the shared license boundary with National Grid Energy Transmission (NGET) in the Solway Firth, so *Route Re-build_The Preferred Route_July 2022*

To summarise the likely works:

- The existing steel lattice tower line forming the T Route will be rebuilt as a wood pole line between a point close to plan for details which shows a preferred option). The towers used will be single trident wood poles with two double 'H poles respectively. A preferred route has been established and is the subject of this consultation.
- Additionally, a new terminal steel lattice tower will be needed adjacent to the AK Route near Annan near tower AKO

- Two new steel towers will be required at the NGET boundary south of Gretna on the same angle as the existing elec
- The existing 132kV steel lattice towers along the redundant section of the route will be dismantled, removed and th replacement overhead line.

To help plan the route of this proposed connection, Gillespies have been appointed by SP Energy Networks to carry out a ro production of an Environmental Impact Assessment.

The consultation will run for 30 days from the 11th July to the 9th August The project website can be found at https://www.spenergynetworks.co.uk/pages/trouterebuild.aspx

All the consultation documents can be downloaded from the website, including the Routeing and Consultation Documents (Volume I Main Report and Volume 2 the Technical Appendices and Figures).

We would welcome your consultation responses during the consultation period. Contact details for the responses are included at the end of Volume 1 of the Routeing and Consultation Document and are as follows:

Emails address: Troute@spenergynetworks.co.uk

By post to: **Brendan Tinney** T Route Rebuild SP Energy Networks, 55 Fullarton Drive, Cambuslang, Glasgow, G32 8FA

Please note, it is important that consultation responses to the proposals are made through these channels rather than directly to Gillespies.

Please could your organisation acknowledge receipt of this email.

With many thanks for your kind assistance during the consultation period.

Yours faithfully

Lindsay Robinson Principal Landscape Architect **GILLESPIES LLP**

Office 0113 2470550

Please note that I work part time Wednesday to Friday.

5th Floor, Phoenix House, 3 South Parade, Leeds, LS1 5QX.

www.gillespies.co.uk







Registered office: Westgate House, 44 Hale Road, Hale, Cheshire, WA14 2EX T: +44 (0)161 928 7715 Partnership Number: OC303988 VAT Number: 260

This message is intended only for the individual(s) named. If you are not a named addressee you should delete the email from your system and you should not disseminate it. Email cannot be guaranteed as secure or error-free. Gillespies LLP does not accept liability for any errors or omissions in email and these contents do not give rise to any binding legal obligation upon Gillespies LLP unless confirmed on business notepaper. The company email is swept for viruses but Gillespies LLP cannot accept responsibility for any loss or damage arising from the use of this email or attachments.



Please consider the environment before printing this email

National Trust

From: N.CustomerEnquiries < N.CustomerEnquiries@nationaltrust.org.uk >

Sent: 26 July 2022 09:45 **To:** Lindsay Robinson

Subject: FW: Consultation for removal of steel tower overhead line and replacement wood pole overhead

line.

Dear Lindsay

We acknowledge receipt of your email below.

With thanks, Jane



Jane Elliott Business Services Co-ordinator

National Trust Newcastle Hub Nationaltrust.org.uk

From: Lindsay Robinson < Lindsay.Robinson@gillespies.co.uk >

Sent: 11 July 2022 14:24

To: N.CustomerEnquiries < N.CustomerEnquiries@nationaltrust.org.uk >

Subject: Consultation for removal of steel tower overhead line and replacement wood pole overhead line.

Caution, this email originates outside of National Trust.

Dear Sir/ Madam

To comply with the obligations of its transmission licence, SP Transmission plc (SPT), on behalf of SP Energy Networks intend the Electricity Act 1989 to rebuild approximately 13.5km of the existing 132kV overhead line (T Route), which currently exte Annan to Tower T137A at the shared license boundary with National Grid Energy Transmission (NGET) in the Solway Firth, so Route Re-build_The Preferred Route_July 2022

To summarise the likely works:

- The existing steel lattice tower line forming the T Route will be rebuilt as a wood pole line between a point close to plan for details which shows a preferred option). The towers used will be single trident wood poles with two double 'H poles respectively. A preferred route has been established and is the subject of this consultation.
- Additionally, a new terminal steel lattice tower will be needed adjacent to the AK Route near Annan near tower AKO
- Two new steel towers will be required at the NGET boundary south of Gretna on the same angle as the existing elec
- The existing 132kV steel lattice towers along the redundant section of the route will be dismantled, removed and the replacement overhead line.

To help plan the route of this proposed connection, Gillespies have been appointed by SP Energy Networks to carry out a ro production of an Environmental Impact Assessment.

The consultation will run for 30 days from the 11th July to the 9th August The project website can be found at https://www.spenergynetworks.co.uk/pages/trouterebuild.aspx

All the consultation documents can be downloaded from the website, including the Routeing and Consultation Documents (Volume I Main Report and Volume 2 the Technical Appendices and Figures).

We would welcome your consultation responses during the consultation period. Contact details for the responses are included at the end of Volume 1 of the Routeing and Consultation Document and are as follows:

Emails address: Troute@spenergynetworks.co.uk

By post to: **Brendan Tinney** T Route Rebuild SP Energy Networks, 55 Fullarton Drive, Cambuslang, Glasgow, G32 8FA

Please note, it is important that consultation responses to the proposals are made through these channels rather

than directly to Gillespies.

Please could your organisation acknowledge receipt of this email.

With many thanks for your kind assistance during the consultation period.

Yours faithfully

Lindsay Robinson Principal Landscape Architect **GILLESPIES LLP**

Office 0113 2470550

Please note that I work part time Wednesday to Friday.

5th Floor, Phoenix House, 3 South Parade, Leeds, LS1 5QX.

www.gillespies.co.uk







Registered office: Westgate House, 44 Hale Road, Hale, Cheshire, WA14 2EX T: +44 (0)161 928 7715 Partnership Number: OC303988 VAT Number: 260

This message is intended only for the individual(s) named. If you are not a named addressee you should delete the email from your system and you should not disseminate it. Email cannot be guaranteed as secure or error-free. Gillespies LLP does not accept liability for any errors or omissions in email and these contents do not give rise to any binding legal obligation upon Gillespies LLP unless confirmed on business notepaper. The company email is swept for viruses but Gillespies LLP cannot accept responsibility for any loss or damage arising from the use of this email or attachments.



Please consider the environment before printing this email

-- The National Trust is a registered charity no. 205846. Our registered office is Heelis, Kemble Drive, Swindon, Wiltshire SN2 2NA. The views expressed in this email are personal and may not necessarily reflect those of the National Trust unless explicitly stated otherwise. This email and any files transmitted with it are confidential and intended solely for the use of the individual or entity to whom they are addressed. If you have received this email in error, please notify me immediately. If you are not the intended recipient of this email, you should not copy it for

any purpose, or disclose its contents to any other person. Senders and recipients of email should be aware that, under the Data Protection Act 2018, the contents may have to be disclosed. The National Trust has scanned this email for security issues. However the National Trust cannot accept liability for any form of malware that may be in this email and we recommend that you check all emails with an appropriate security tool.

NATS

ROSSL Sacha
Troute@spenergynetworks.co.uk
NATS Safeguarding: Lindsay Robinson
RE: Consultation for removal of steel tower overhead line and replacement wood pole overhead line. [SG33737]
21 July 2022 15:23:56
Image004.ong

From: To: Cc: Subject: Date: Attachments:

Dear Sirs,

NATS operates no infrastructure in the vicinity of the proposed installation. Accordingly it had no comments to make on the consultation.

Regards S. Rossi NATS Safeguarding Office



Sacha Rossi ATC Systems Safeguarding Engineer

E: sacha.rossi@nats.co.uk

4000 Parkway, Whiteley, Fareham, Hants PO15 7FL www.nats.co.uk







NatureScot

From: Michelle Stamp < Michelle.Stamp@nature.scot>

Sent: 22 July 2022 11:47

To: T Route Project <troute@spenergynetworks.co.uk>

Subject: RE: Consultation for removal of steel tower overhead line and replacement wood pole overhead line.

EXTERNAL SENDER: Be cautious, especially with links and attachments. Report phishing if suspicious.

Dear Lindsay,

Consultation for removal of steel tower overhead line and replacement wood pole overhead line.

Thank you for your e-mail of 11 July 2022 seeking clarification of NatureScot's current position on the above development further to our response dated 25 February 2022.

Having reviewed the proposed route drawings we have the following comments to make.

Solway Firth Special Protection Area (SPA)

The proposed overhead line rebuild, at the closest point, would be within approximately 500m of the Solway Firth SPA. The Solway Firth SPA supports a range of non-breeding and migratory bird species, further details of which can be found on the SiteLink section of our website at: https://sitelink.nature.scot/site/10487

The status of the SPA means that the requirements of the Conservation (Natural Habitats, &c.) Regulations 1994 as amended (the "Habitats Regulations") apply or, for reserved matters, The Conservation of Habitats and Species Regulations 2017. Further information on the legislative requirements of European sites can be found at: https://www.nature.scot/professional-advice/planning-and-development/environmental-assessment/habitats-regulations-appraisal-hra

Upper Solway Flats and Marshes Site of Special Scientific Interest (SSSI)

The proposed overhead line rebuild, at the closest point, would also be within approximately 400m of the Upper Solway Flats and Marshes SSSI, which is notified for a range of ornithology interests, geology interests, natterjack toads and coastal mudflats, see SiteLink for further details: https://sitelink.nature.scot/site/1583

Our advice is that several of the SSSI bird species could use the arable fields/grassed areas of the proposed rebuild route for roosting/foraging, however it's likely that any negative effects on these birds interests could be avoided by careful timing of construction works to avoid sensitive periods. However, we will be able to advise further once the above recommended ornithology survey work has been completed.

We do not consider that the geology, mudflat or natterjack toad interests of the SSSI will be adversely affected by these proposals.

We note that you have undertaken desk studies to identify areas used by bird species that constitute the qualifying interests of the SPA and that further ornithological field surveys of the preferred route will be undertaken for foraging, roosting and nesting areas within the wider area.

We also note that the preferred route avoids the Solway Firth Goose Management scheme and that woodland was avoided where possible.

We would wish to be advised of any modifications or amendments to this application which may be relevant to our interests.

If you have any queries regarding the above please don't hesitate to get in touch.

Kind Regards

Michelle

Michelle Stamp | Operations Officer - South

NatureScot | Andersons Chambers, Market Street, Galashiels, TD1 3AF | 07901311010 nature.scot | @nature_scot | Scotland's Nature Agency | Buidheann Nàdair na h-Alba

I work Wednesday and Friday

From: Lindsay Robinson < Lindsay.Robinson@gillespies.co.uk>

Sent: 11 July 2022 10:23

To: SOUTHERN_SCOTLAND < SOUTHERN_SCOTLAND@nature.scot >

Subject: Consultation for removal of steel tower overhead line and replacement wood pole overhead line.

Dear Sir/ Madam

To comply with the obligations of its transmission licence, SP Transmission plc (SPT), on behalf of SP Energy Networks intends to submit an application for consent under section 37 of the Electricity Act 1989 to rebuild approximately 13.5km of the existing 132kV overhead line (T Route), which currently extends between Tower No 8 (AK008) on the AK Route north of Annan to Tower T137A at the shared license boundary with National Grid Energy Transmission (NGET) in the Solway Firth, south of Gretna and as shown on the attached plan: T – Route Re-build_The Preferred Route_July 2022

To summarise the likely works:

- The existing steel lattice tower line forming the T Route will be rebuilt as a wood pole line between a point close to tower AK008 and tower T137A (please refer to the attached plan for details which shows a preferred option). The towers used will be single trident wood poles with two double 'H poles' required at the east and west ends of the route respectively. A preferred route has been established and is the subject of this consultation
- Additionally, a new terminal steel lattice tower will be needed adjacent to the AK Route near Annan near tower AK008.
- Two new steel towers will be required at the NGET boundary south of Gretna on the same angle as the existing electric line near tower T137A.
- The existing 132kV steel lattice towers along the redundant section of the route will be dismantled, removed and the ground restored following construction of the replacement overhead line

To help plan the route of this proposed connection, Gillespies have been appointed by SP Energy Networks to carry out a routeing study, assist with consultation and co-ordinate the production of an Environmental Impact Assessment.

The consultation will run for 30 days from the 11th July to the 9th August The project website can be found at https://www.spenergynetworks.co.uk/pages/trouterebuild.aspx

All the consultation documents can be downloaded from the website, including the Routeing and Consultation Documents (Volume I Main Report and Volume 2 the Technical Appendices and Figures).

We would welcome your consultation responses during the consultation period. Contact details for the responses are included at the end of Volume 1 of the Routeing and Consultation Document and are as

Emails address: Troute@spenergynetworks.co.uk

By post to: Brendan Tinney T Route Rebuild SP Energy Networks. 55 Fullarton Drive, Cambuslang, Glasgow G32 8FA

Please note, it is important that consultation responses to the proposals are made through these channels rather than directly to Gillespies

Please could your organisation acknowledge receipt of this email.

With many thanks for your kind assistance during the consultation period

Yours faithfully

Lindsav Robinson

Principal Landscape Architect

GILLESPIES LLP

Office 0113 2470550

Please note that I work part time Wednesday to Friday.

5th Floor, Phoenix House, 3 South Parade, Leeds, LS1 5QX

www.gillespies.co.uk

egistered office: Westgate House, 44 Hale Road, Hale, Cheshire, WA14 2EX T: +44 (0)161 928 7715 Partnership Number: OC303988 VAT Number: 260 037 887

nate it. Email cannot be guaranteed as secure or error-free. Gillespies LLP does not accept liability for any This message is intended only for the individual(s) named. If you are not a named addressee you should delete the email from your system and you should not disseminate it. Email cannot be guaranteed as secure or error-free. Gillespies errors or omissions in email and these contents do not give rise to any binding legal obligation upon Gillespies LLP unless confirmed on business notepaper. The company email is swept for viruses but Gillespies LLP cannot accept response. from the use of this email or attachments.



Please consider the environment before printing this email

This email and any files transmitted with it are confidential and intended solely for the use of the individual or entity to whom they are addressed. If you have received this email in error please notify the system manager or the Please note that for business purposes, outgoing and incoming emails from and to NatureScot may be monitored.

Tha am post-dealain seo agus fiosrachadh sam bith na chois dìomhair agus airson an neach no buidheann ainmichte a- mhàin. Mas e gun d' fhuair sibh am post-dealain seo le mearachd, cuiribh fios dhan manaidsear-siostaim no

rna am pos-eucaram seo agus riostacinaun sam omi na chois dioinnan agus anson an neach no duidheann am annichte a' innain. Mas e guir d'innain sion neach- sgrìobhaidh. Thoiribh an aire airson adhbharan gnothaich, 's dòcha gun tèid sùil a chumail air puist-dealain a' tighinn a-steach agus a' dol a- mach bho NatureScot.

Please consider the environment before printing this email.

If you have received this message in error, please notify the sender and immediately delete this message and any attachment hereto and/or copy hereof, as such mes to whom it is addressed. The use or disclosure of such information to third parties is prohibited by law and may give rise to civil or criminal liability.

The views presented in this message are solely those of the author(s) and do not necessarily represent the opinion of Scotlish Power, Ltd. or any company of its group. Neither Scotlish Power, Ltd. nor any company of its group guarantees the integrity, security or proper receipt of this message. Likewise, neither Scotlish Power, Ltd. nor any company of its group accepts any liability whatsoever for any possible damages arising from, or in connection with, data interception, software viruses or manipulation by third parties.

Network Rail

From: Cheri Cunningham < Cheri.Cunningham@networkrail.co.uk > on behalf of Asset Protection

Scotland <AssetProtectionScotland@networkrail.co.uk>

Sent: 11 August 2022 09:31
To: Lindsay Robinson

Subject: 308: Consultation for removal of steel tower overhead line and replacement wood pole overhead

line.

Attachments: Asset Protection Guidance Document v 22.pdf; Development-enquiry-questionnaire.doc

Good Morning Lindsay,

Thanks for contacting Asset Protection Scotland regarding your proposed works. Please accept our sincerest apologies for the delay in getting back to you.

Please note Network Rail have a statutory obligation to ensure the safe availability of train paths and take an active interest in any adjacent operations which may have the potential to impact on the safe operation of the railway. As such, it will be necessary for you/ your contractor to design and carry out works on this site in accordance with Network Rail's attached guidance document "Requirements for Construction Work on or Near Railway Operational Land by Outside Parties".

In order to further assist us with responding specifically to your enquiry can you please complete and return the attached development questionnaire with as much detail as possible.

A member of our team will respond to you directly with advice on the specific requirements needed in relation to your proposed works. We would like to advise that all our departments within Asset Protection are experiencing a large increase in enquiries which is causing a huge back log; your patience is greatly appreciated.

Best Regards,



From: Lindsay Robinson <Lindsay.Robinson@gillespies.co.uk>

Sent: 11 July 2022 14:09

To: Asset Protection Scotland <assetProtectionScotland@networkrail.co.uk>

Subject: Consultation for removal of steel tower overhead line and replacement wood pole overhead line.

You don't often get email from lindsay.robinson@gillespies.co.uk. Learn why this is important

Dear Sir/ Madam

To comply with the obligations of its transmission licence, SP Transmission plc (SPT), on behalf of SP Energy Networks intend the Electricity Act 1989 to rebuild approximately 13.5km of the existing 132kV overhead line (T Route), which currently exte Annan to Tower T137A at the shared license boundary with National Grid Energy Transmission (NGET) in the Solway Firth, so Route Re-build The Preferred Route July 2022

To summarise the likely works:

- The existing steel lattice tower line forming the T Route will be rebuilt as a wood pole line between a point close to plan for details which shows a preferred option). The towers used will be single trident wood poles with two double 'H poles respectively. A preferred route has been established and is the subject of this consultation.
- Additionally, a new terminal steel lattice tower will be needed adjacent to the AK Route near Annan near tower AKO
- Two new steel towers will be required at the NGET boundary south of Gretna on the same angle as the existing elec
- The existing 132kV steel lattice towers along the redundant section of the route will be dismantled, removed and th replacement overhead line.

To help plan the route of this proposed connection, Gillespies have been appointed by SP Energy Networks to carry out a ro production of an Environmental Impact Assessment.

The consultation will run for 30 days from the **11**th **July** to the **9**th **August** The project website can be found at https://www.spenergynetworks.co.uk/pages/trouterebuild.aspx

All the consultation documents can be downloaded from the website, including the Routeing and Consultation Documents (Volume I Main Report and Volume 2 the Technical Appendices and Figures).

We would welcome your consultation responses during the consultation period. Contact details for the responses are included at the end of Volume 1 of the Routeing and Consultation Document and are as follows:

Emails address: Troute@spenergynetworks.co.uk

By post to:
Brendan Tinney
T Route Rebuild
SP Energy Networks,
55 Fullarton Drive, Cambuslang,
Glasgow,
G32 8FA

Please note, it is important that consultation responses to the proposals are made through these channels rather than directly to Gillespies.

Please could your organisation acknowledge receipt of this email.

With many thanks for your kind assistance during the consultation period.

Yours faithfully

Lindsay Robinson
Principal Landscape Architect
GILLESPIES LLP

Office 0113 2470550

Please note that I work part time Wednesday to Friday.

5th Floor, Phoenix House, 3 South Parade, Leeds, LS1 5QX.

www.gillespies.co.uk







Registered office: Westgate House, 44 Hale Road, Hale, Cheshire, WA14 2EX T: +44 (0)161 928 7715 Partnership Number: OC303988 VAT Number: 260 037 887

This message is intended only for the individual(s) named. If you are not a named addressee you should delete the email from your system and you should not disseminate it. Email cannot be guaranteed as secure or error-free. Gillespies LLP does not accept liability for any errors or omissions in email and these contents do not give rise to any binding legal obligation upon Gillespies LLP unless confirmed on business notepaper. The company email is swept for viruses but Gillespies LLP cannot accept responsibility for any loss or damage arising from the use of this email or attachments.



Please consider the environment before printing this email

The content of this email (and any attachment) is confidential. It may also be legally privileged or otherwise protected from disclosure.
This email should not be used by anyone who is not an original intended recipient, nor may it be copied or disclosed to anyone who is not an original intended recipient.
If you have received this email by mistake, please notify us by emailing the sender, and then delete the email and any copies from your system.
Liability cannot be accepted for statements made which are clearly the sender's own and not made on behalf of Network Rail.
Network Rail Infrastructure Limited registered in England and Wales No. 2904587, registered office Network Rail, 2nd Floor, One Eversholt Street, London, NW1 2DN.

Scottish Government ECU

From: casehandling.service@gov.scot

Sent: 12 July 2022 14:58 **To:** Lindsay Robinson

Subject: Your Recent Enquiry with Scottish Government and partner agencies

Categories: Filed by Newforma

Our Reference: 202200310817

Dear Lindsay Robinson,

Thank you for your correspondence sent on 11/07/2022. Your query will be passed to the relevant area for consideration and has been given a reference number of 202200310817. Please quote this number in all correspondence. The Scottish Government aim to respond, where necessary, as quickly as possible and within the stated timescale as indicated on our website (http://www.gov.scot/about/contact-information/how-to-request-information/).

Yours sincerely MiCase

Correspondence system for SG and partner agencies



FACE



CROWDS



CLEAN



METRES



SELF-

The Scottish Government takes your privacy seriously. You may have written to us because you have a question or want to make a complaint. Our privacy notice (https://beta.gov.scot/publications/contacting-the-scottish-government-handling-your-data), available on our website, sets out how we use your personal data, and your rights when communicating with us. It is made under Article 13 of the General Data Protection Regulation (GDPR).

SEPA

From: Planning SW <planning.sw@sepa.org.uk>

Sent: 24 August 2022 11:44

To: T Route Project <troute@spenergynetworks.co.uk>

Subject: Consultation for removal of steel tower overhead line and replacement wood pole

overhead line - SEPA Response

EXTERNAL SENDER: Be cautious, especially with links and attachments. Report phishing if suspicious.

OFFICIAL

Dear Brendan,

I apologise for the delay in responding. We note that you (SP Energy Networks) propose to undertake an EIA without submitting a screening request. Once this proposal reaches the scoping stage, we will be formally consulted by the Energy Consents Unit in our capacity as an EIA consultation authority. We will provide a tailored response that will help inform the scope of the EIA Report. Our standard responses for certain types of development provide a useful overview of the environmental impacts that may need to be addressed through the EIA process. Whilst we do not have one for energy transmission infrastructure aspects of our response templates for windfarms and hydro schemes are likely to be applicable. These can be accessed at the planning advice for developers section of our website. I trust that these will be of use as you consider emerging route options and locations for substations.

Kind regards,

Jonathan

Jonathan Werritty

Senior Planning Officer / Planning Officer - SW Team

Scottish Environment Protection Agency | Silvan House | 231 Corstorphine Road | Edinburgh | EH12 7AT

<u>Disclaimer</u>

The information contained in this email and any attachments may be confidential and is intended solely for the use of the intended recipients.

Access, copying and re-use of the information in it by any other is not authorised, If you are not the intended recipient please notify us immediately by return email at postmaster@sepa.org.uk.

Registered office: Strathallan House, Castle Business Park, Stirling, FK9 4TZ. Under the Regulation of Investigatory Powers Act 2000, the email system at SEPA may be subject to monitoring from time to time.

OFFICIAL

Please consider the environment before printing this email.

If you have received this message in error, please notify the sender and immediately delete this message and any attachment hereto and/or copy hereof, as such message contains confidential information intended solely for the individual or entity to whom it is addressed. The use or disclosure of such information to third parties is prohibited by law and may give rise to civil or criminal liability.

The views presented in this message are solely those of the author(s) and do not necessarily represent the opinion of Scottish Power, Ltd. or any company of its group. Neither Scottish Power, Ltd. nor any company of its group guarantees the integrity, security or proper receipt of this message. Likewise, neither Scottish Power, Ltd. nor any company of its group accepts any liability whatsoever for any possible damages arising from, or in connection with, data interception, software viruses or manipulation by third parties.

West Scotland Archaeology Service

From: O'Hare, Martin (NRS) < Martin.OHare@glasgow.gov.uk>

Sent: 20 July 2022 09:12 **To:** Lindsay Robinson

Subject: RE: Consultation for removal of steel tower overhead line and replacement wood pole overhead

line. (OFFICIAL)

Follow Up Flag: Follow up Flag Status: Flagged

OFFICIAL

Hello Lindsay,

I was on leave all last week so I don't know whether either Hugh or Paul has replied already. In case they haven't, I'd say that the whole line appears to be in Dumfries and Galloway, which isn't one of our member Councils, and as such, we wouldn't be in a position to comment on the proposal. Instead, you'd need to contact Andy Nicholson, D&G's in-house archaeological advisor.

Regards,

Martin



Martin O'Hare Historic Environment Records Officer West of Scotland Archaeology Service 231 George Street, Glasgow, G1 1RX

Tel: 0141 287 8333

email: Martin.O'Hare@wosas.glasgow.gov.uk

From: Lindsay Robinson [mailto:Lindsay.Robinson@gillespies.co.uk]

Sent: 11 July 2022 14:12

To: McBrien, Hugh (NRS) <Hugh.McBrien@glasgow.gov.uk>; Robins, Paul (NRS) <Paul.Robins@glasgow.gov.uk>;

O'Hare, Martin (NRS) < Martin. OHare@glasgow.gov.uk>

Subject: Consultation for removal of steel tower overhead line and replacement wood pole overhead line.

Dear Hugh, Paul, Martin

To comply with the obligations of its transmission licence, SP Transmission plc (SPT), on behalf of SP Energy Networks intend the Electricity Act 1989 to rebuild approximately 13.5km of the existing 132kV overhead line (T Route), which currently exte Annan to Tower T137A at the shared license boundary with National Grid Energy Transmission (NGET) in the Solway Firth, so Route Re-build_The Preferred Route_July 2022

To summarise the likely works:

- The existing steel lattice tower line forming the T Route will be rebuilt as a wood pole line between a point close to plan for details which shows a preferred option). The towers used will be single trident wood poles with two double 'H poles respectively. A preferred route has been established and is the subject of this consultation.
- Additionally, a new terminal steel lattice tower will be needed adjacent to the AK Route near Annan near tower AKO
- Two new steel towers will be required at the NGET boundary south of Gretna on the same angle as the existing elec
- The existing 132kV steel lattice towers along the redundant section of the route will be dismantled, removed and th replacement overhead line.

To help plan the route of this proposed connection, Gillespies have been appointed by SP Energy Networks to carry out a ro production of an Environmental Impact Assessment.

The consultation will run for 30 days from the **11**th **July** to the **9**th **August** The project website can be found at https://www.spenergynetworks.co.uk/pages/trouterebuild.aspx

All the consultation documents can be downloaded from the website, including the Routeing and Consultation Documents (Volume I Main Report and Volume 2 the Technical Appendices and Figures).

We would welcome your consultation responses during the consultation period. Contact details for the responses are included at the end of Volume 1 of the Routeing and Consultation Document and are as follows:

Emails address: Troute@spenergynetworks.co.uk

By post to:
Brendan Tinney
T Route Rebuild
SP Energy Networks,
55 Fullarton Drive, Cambuslang,
Glasgow,
G32 8FA

Please note, it is important that consultation responses to the proposals are made through these channels rather than directly to Gillespies.

Please could your organisation acknowledge receipt of this email.

With many thanks for your kind assistance during the consultation period.

Yours sincerely

Lindsay Robinson
Principal Landscape Architect
GILLESPIES LLP

Office 0113 2470550

Please note that I work part time Wednesday to Friday.

5th Floor, Phoenix House, 3 South Parade, Leeds, LS1 5QX.



037 887

This message is intended only for the individual(s) named. If you are not a named addressee you should delete the email from your system and you should not disseminate it. Email cannot be guaranteed as secure or error-free. Gillespies LLP does not accept liability for any errors or omissions in email and these contents do not give rise to any binding legal obligation upon Gillespies LLP unless confirmed on business notepaper. The company email is swept for viruses but Gillespies LLP cannot accept responsibility for any loss or damage arising from the use of this email or attachments.



Please consider the environment before printing this email

OFFICIAL

Glasgow - proud host of the 26th UN Climate Change Conference (COP26) - UK2021.

Please print responsibly and, if you do, recycle appropriately.

Disclaimer:

This email is from Glasgow City Council or one of its Arm's Length Organisations (ALEOs). Views expressed in this message do not necessarily reflect those of the council, or ALEO, who will not necessarily be bound by its contents. If you are not the intended recipient of this email (and any attachment), please inform the sender by return email and destroy all copies. Unauthorised access, use, disclosure, storage or copying is not permitted. Please be aware that communication by internet email is not secure as messages can be intercepted and read by someone else. We therefore strongly advise you not to email any information which, if disclosed to someone else, would be likely to cause you distress. If you have an enquiry of this nature then please write to us using the postal system. If you choose to email this information to us there can be no guarantee of privacy. Any email, including its content, may be monitored and used by the council, or ALEO, for reasons of security and for monitoring internal compliance with the office policy on staff use. Email monitoring or blocking software is also used. Please be aware that you have a responsibility to make sure that any email you write or forward is within the bounds of the law. Glasgow City Council, or ALEOs, cannot guarantee that this message or any attachment is virus free or has not been intercepted and amended. You should perform your own virus checks.

Protective Marking

We are using protective marking software to mark all our electronic and paper information based on its content, and the level of security it needs when being shared, handled and stored. You should be aware of what these marks mean for you when information is shared with you:

- 1. **OFFICIAL SENSITIVE** (plus one of four sub categories: Personal Data, Commercial, Operational, Senior Management) this is information regarding the business of the council or of an individual which is considered to be sensitive. In some instances an email of this category may be marked as PRIVATE
- OFFICIAL this is information relating to the business of the council and is considered not to be particularly sensitive
- 3. NOT OFFICIAL this is not information about the business of the council.

For more information about the Glasgow City Council Protective Marking Policy please visit https://glasgow.gov.uk/protectivemarking

For further information and to view the council's Privacy Statement(s), please click on link below: www.glasgow.gov.uk/privacy