

### Figure 10.4.11: Terrestrial Protected Species

### Overhead line infrastructure

■ Glenlee to Tongland (steel lattice

## Access to proposed towers

- --- Existing access
- New access
- Timber extraction spur

Working area

# Terrestrial Protected Species Survey

Study area

## Camera/feeding station results

- Pine marten
- Pine marten and red squirrel
- ⊗ No species seen

## Pine marten field sign

# Red squirrel field sign

- Sighting
- Foraging remains

# Forestry and Land Scotland data

# Red squirrel field sign

Sighting

## Pine marten field sign

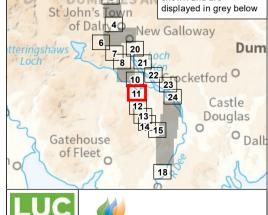


Historic sighting

DUMI 2 ES

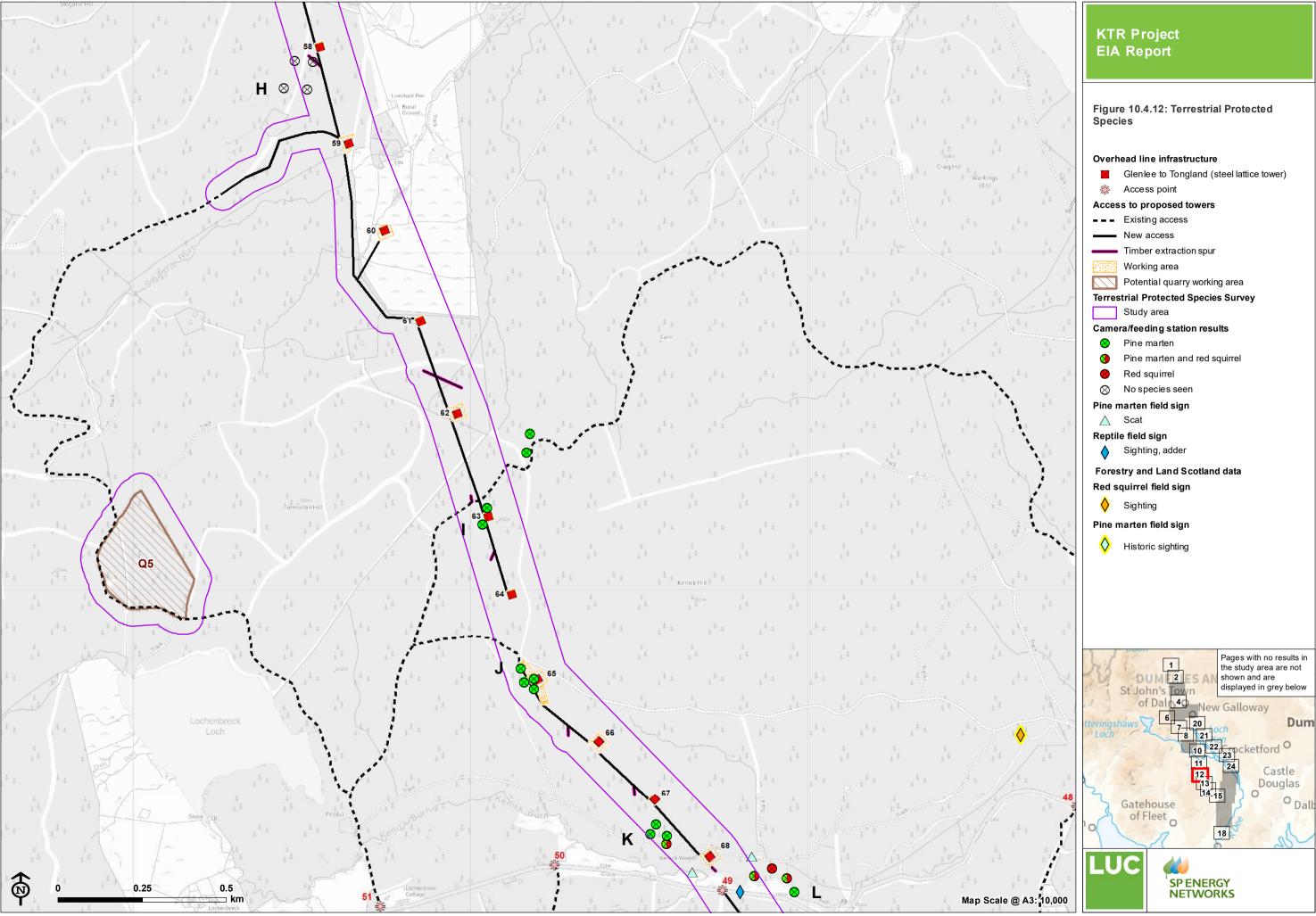
Live trap

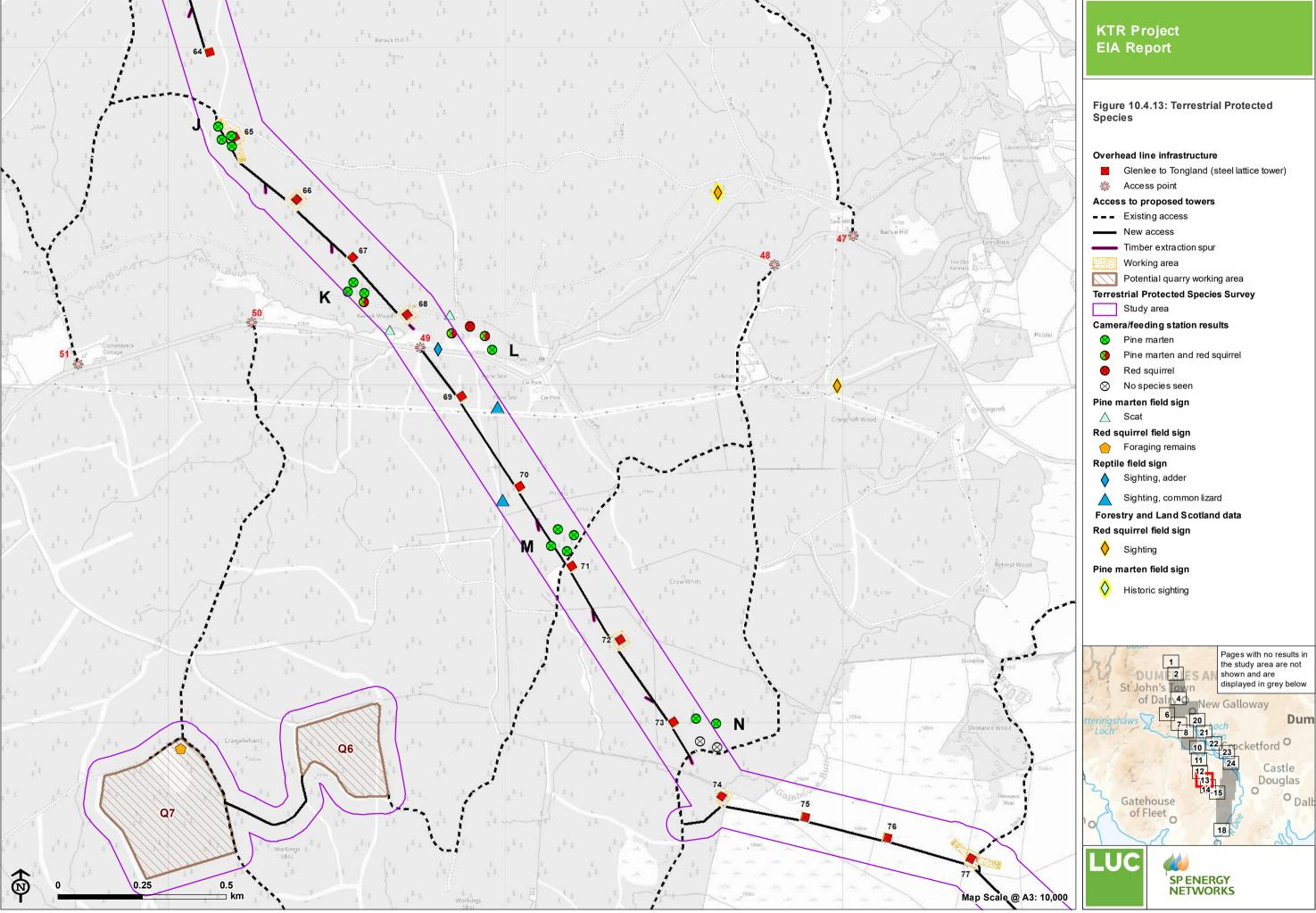
 $\triangle$ Scat

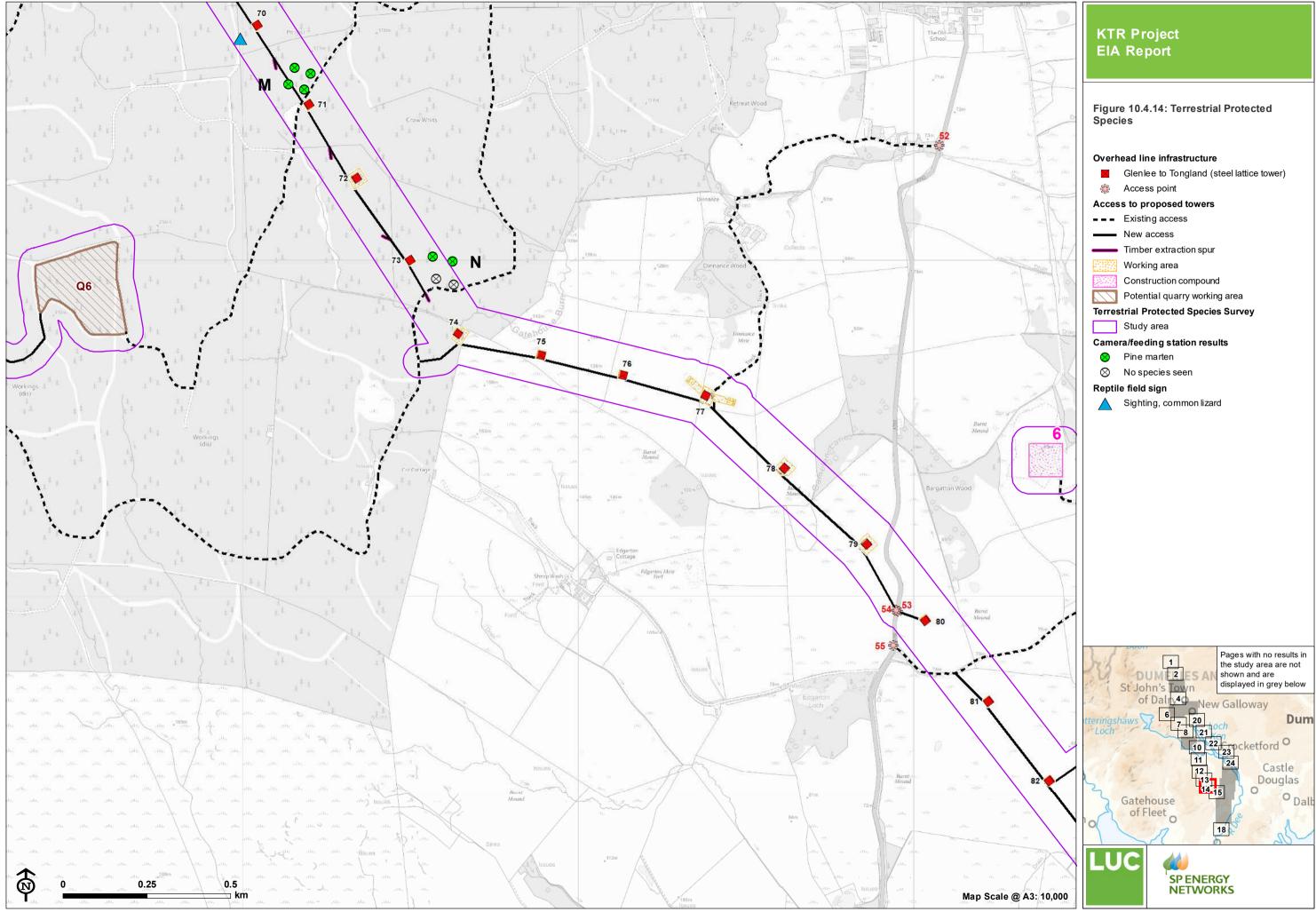


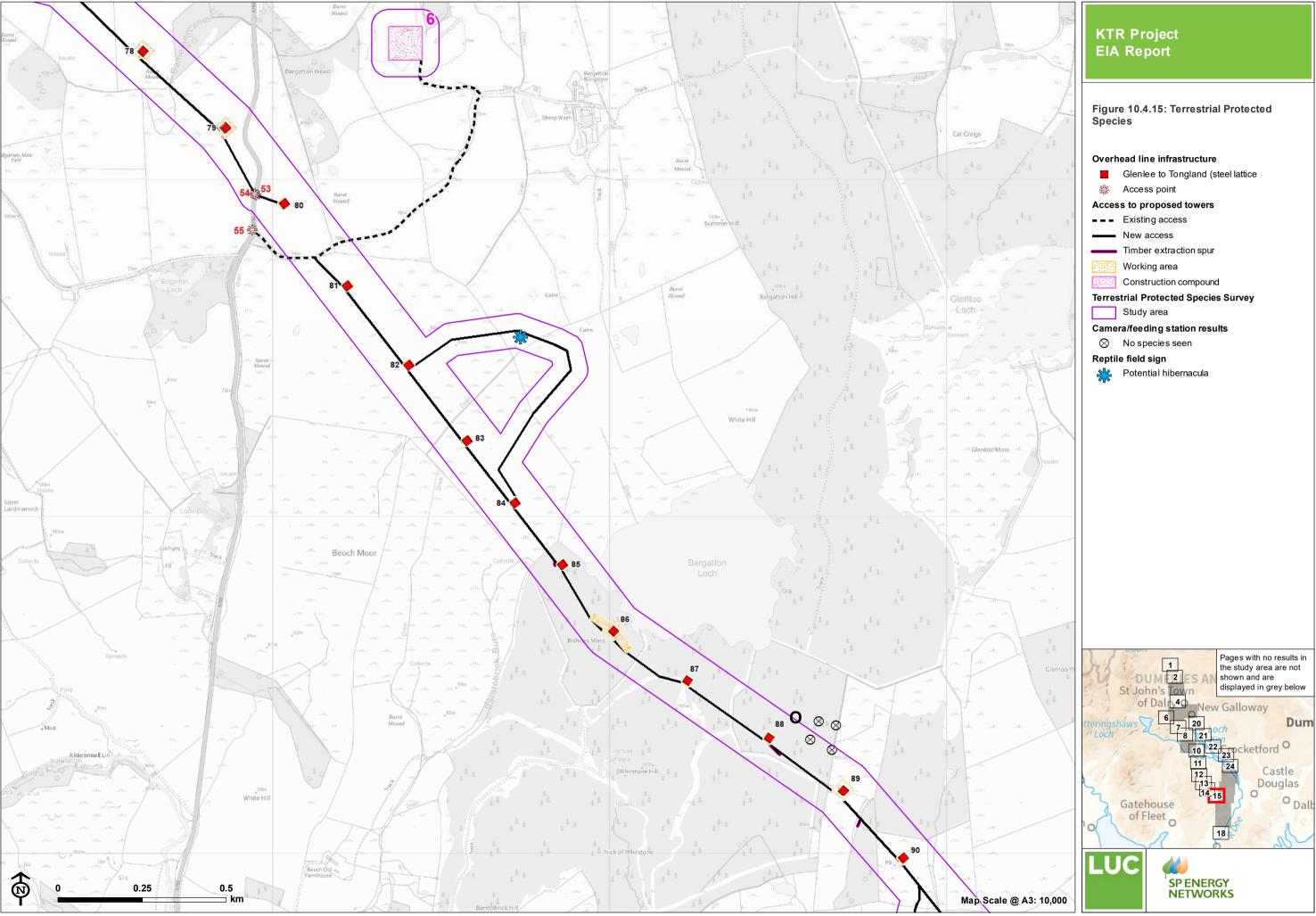
Pages with no results in the study area are not shown and are

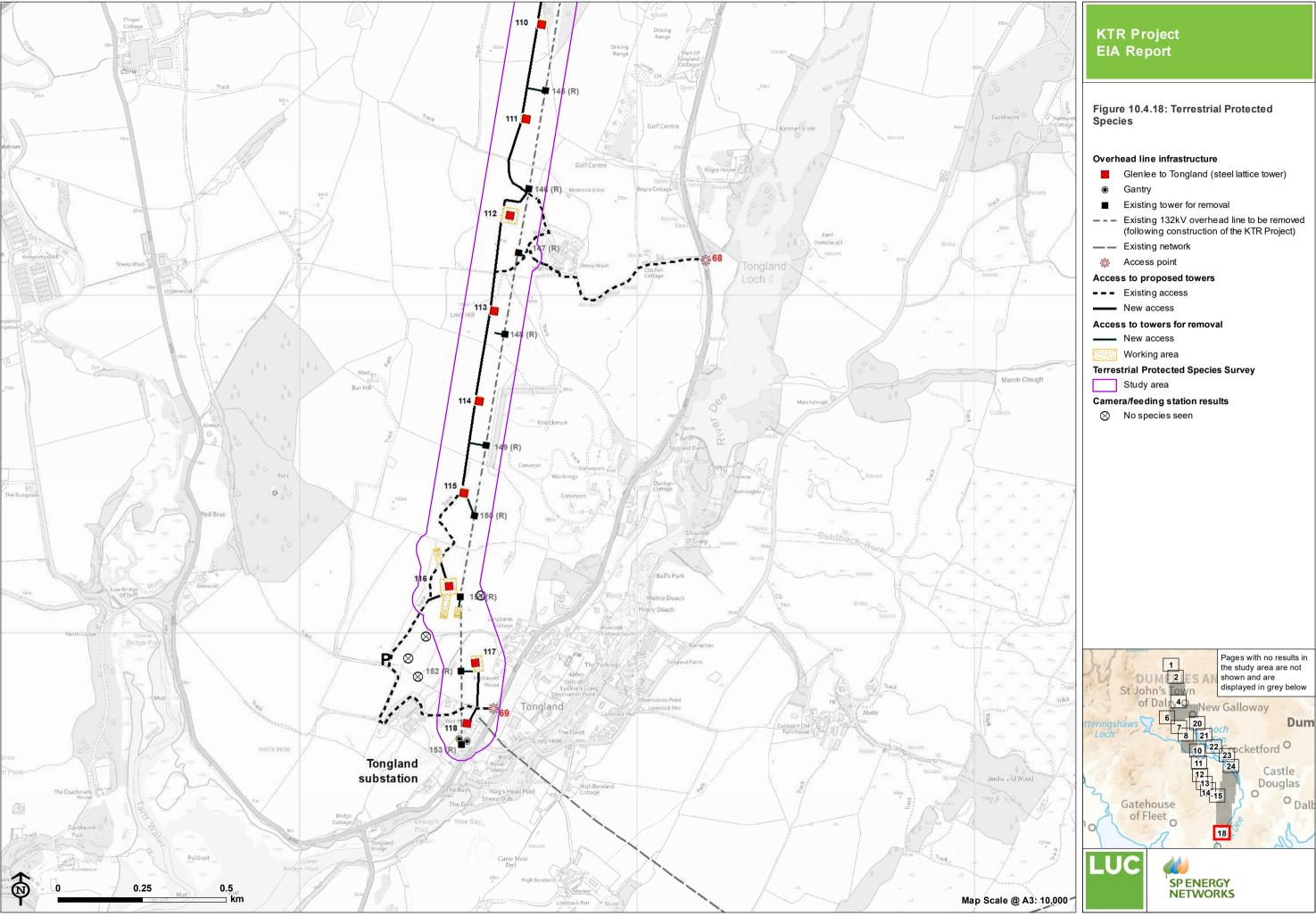
displayed in grey below

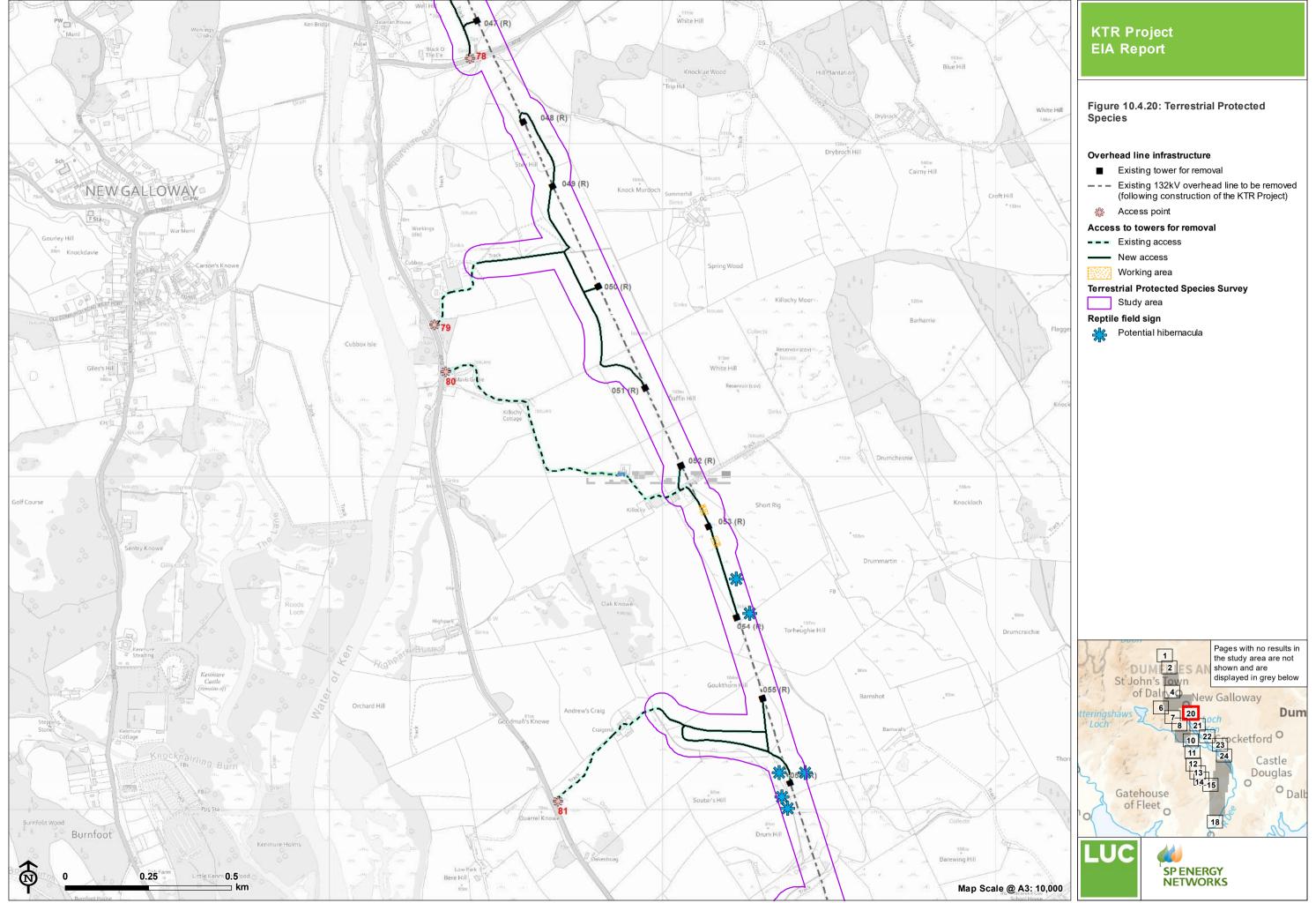


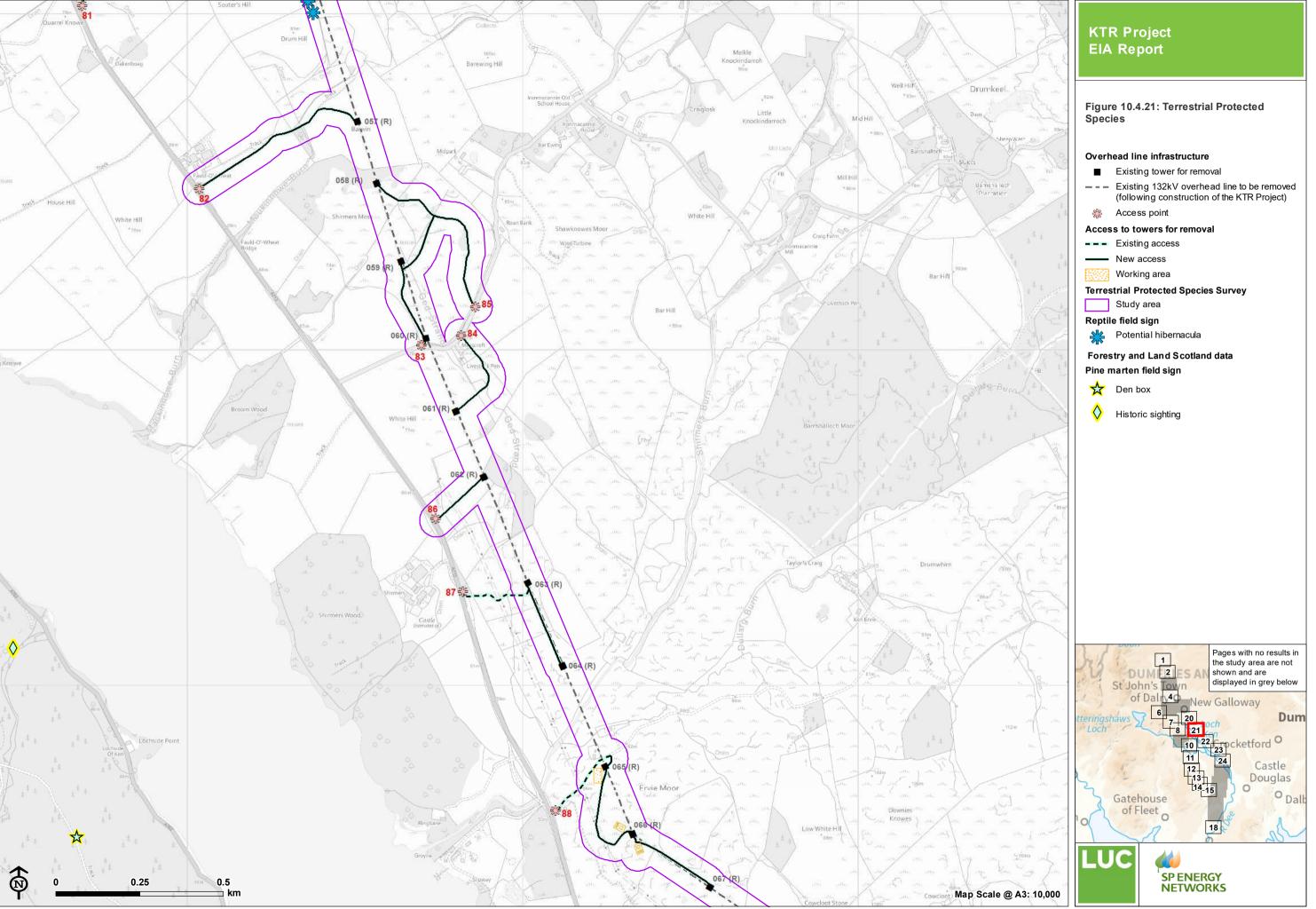


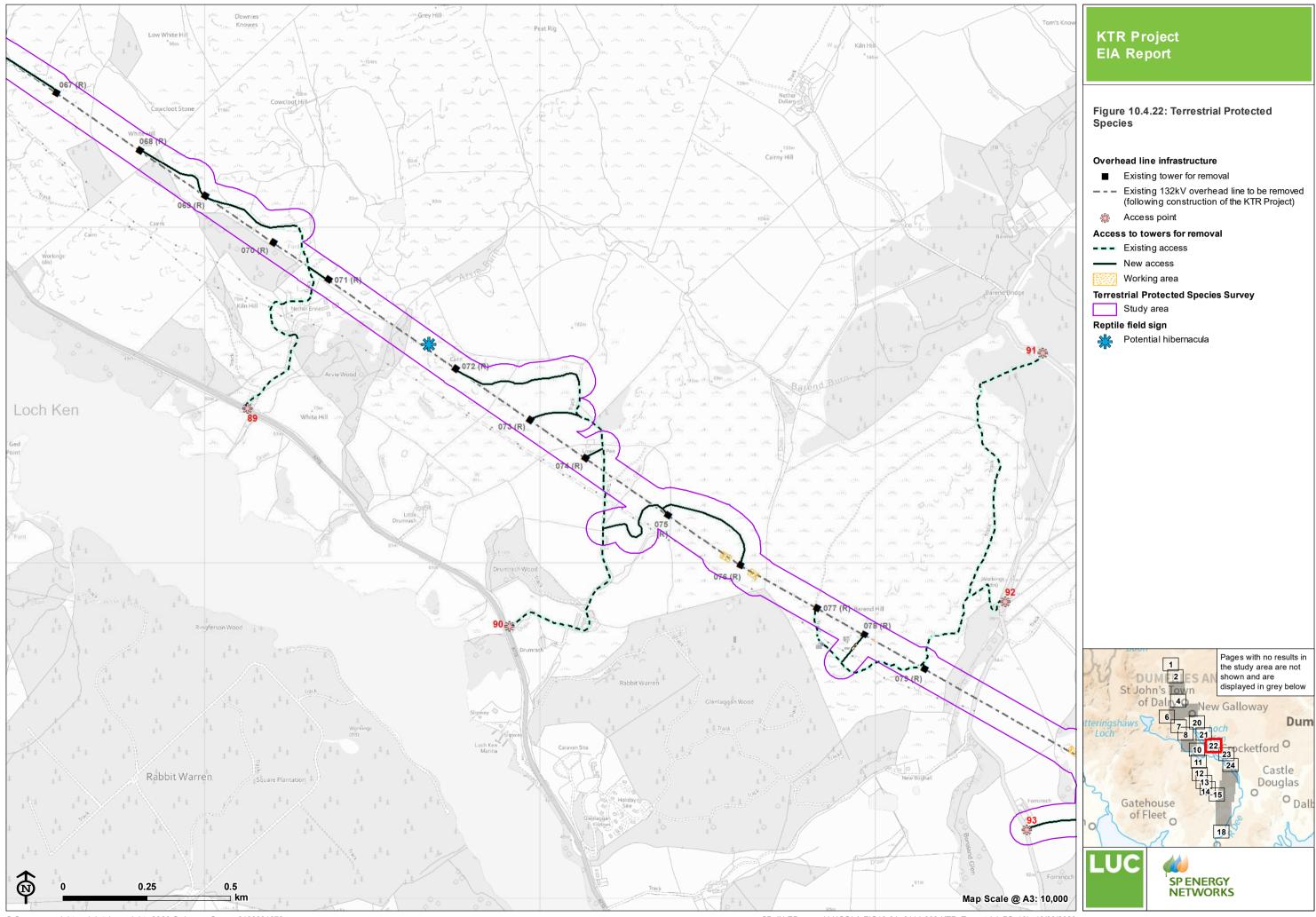


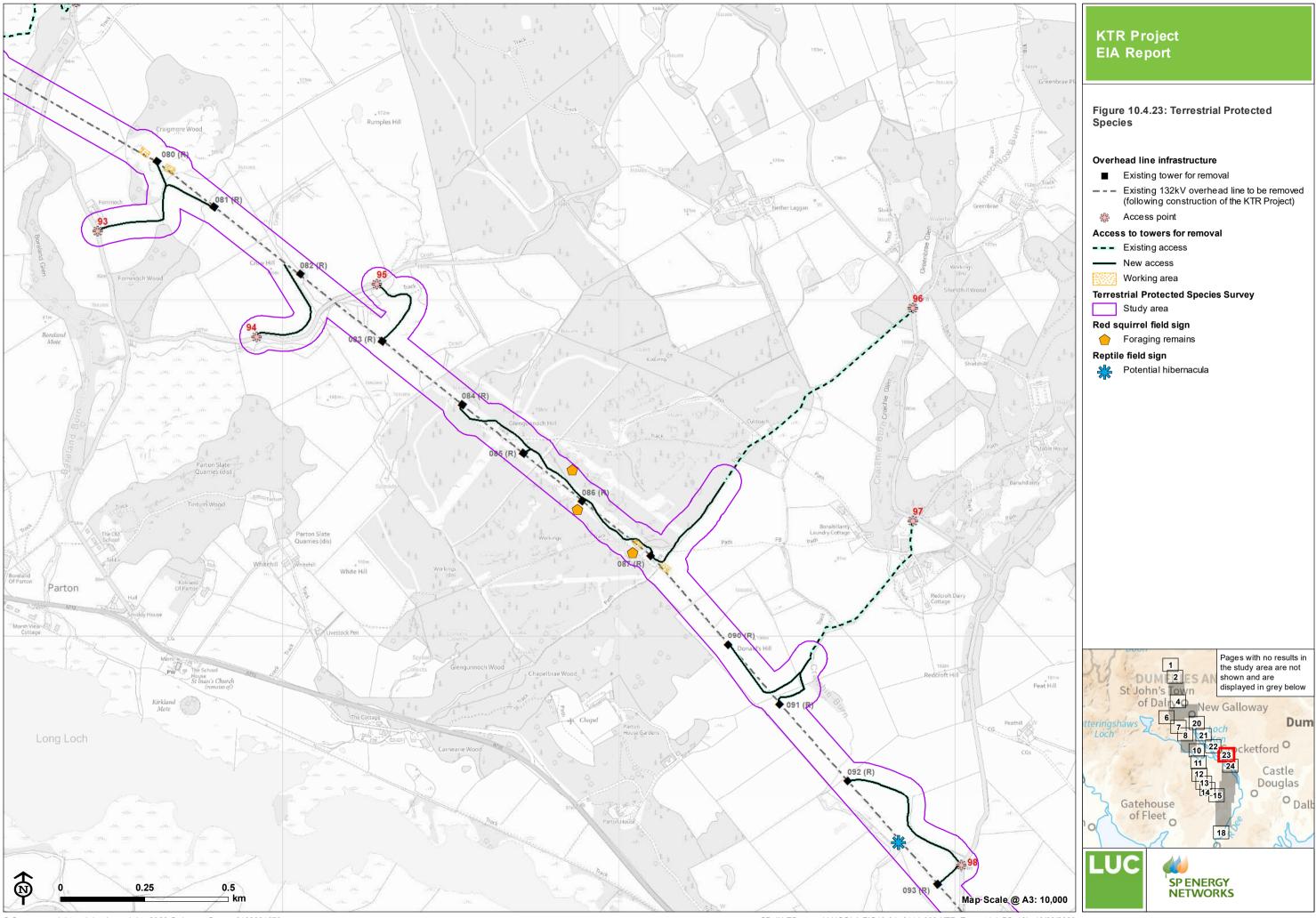


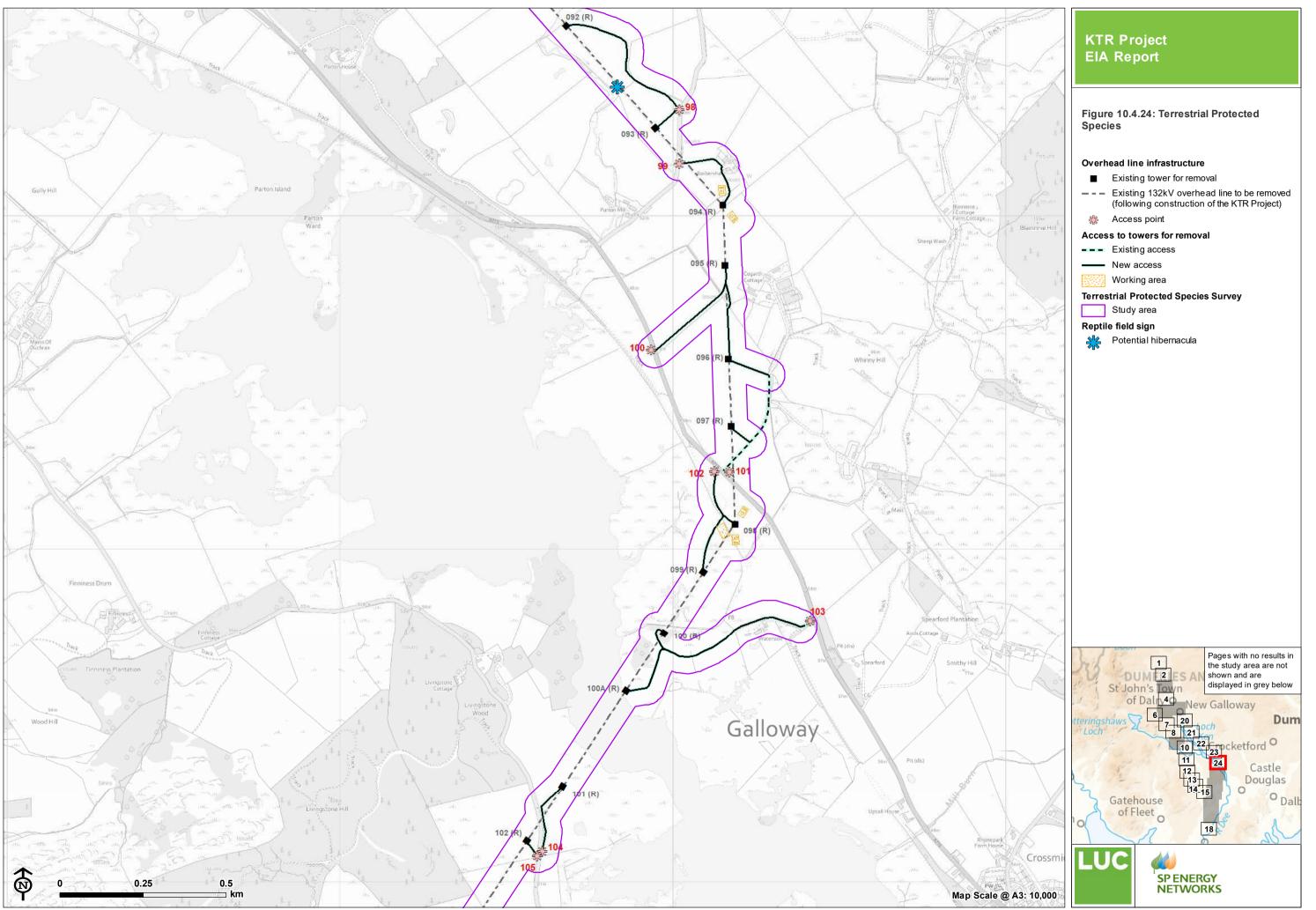


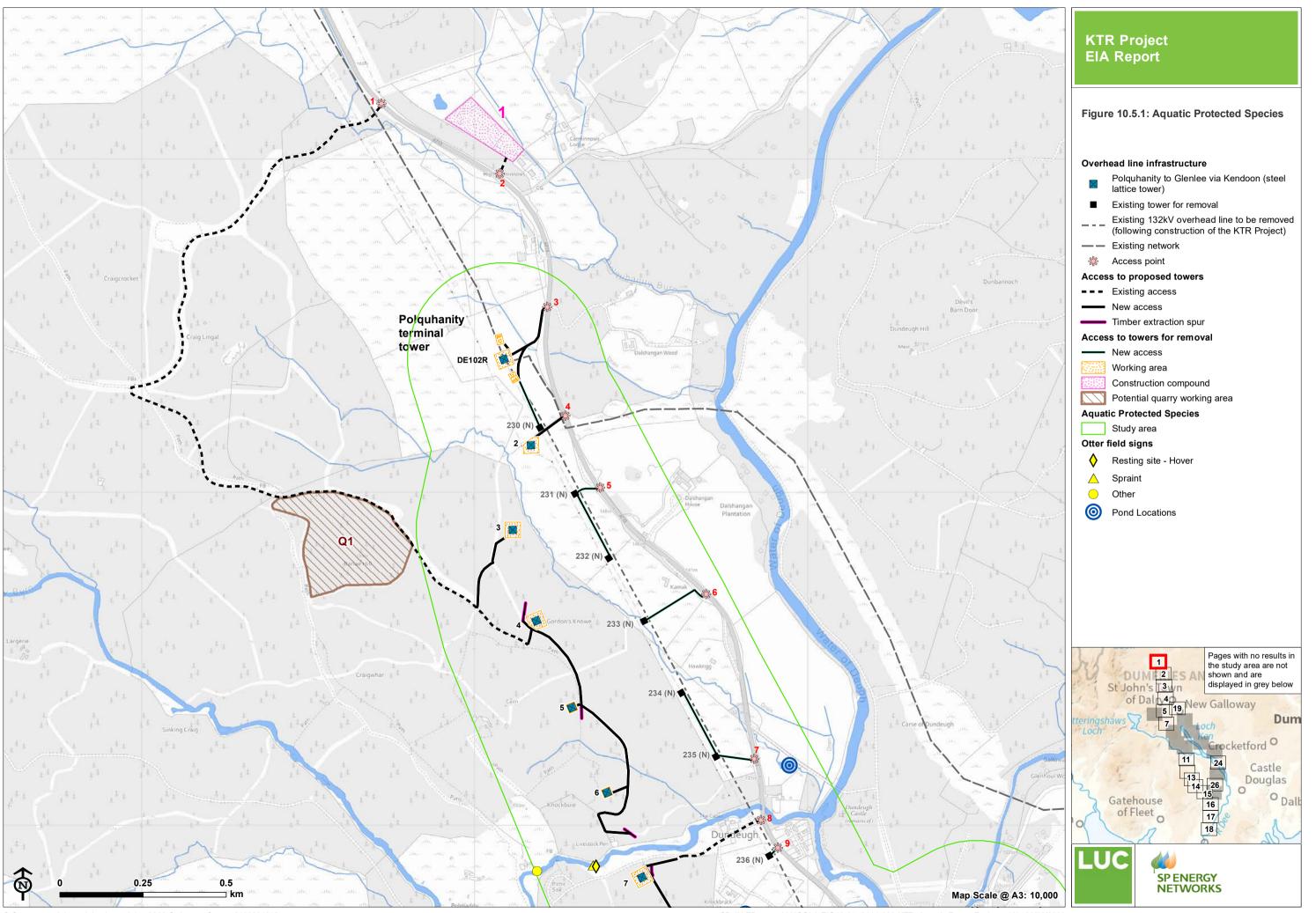


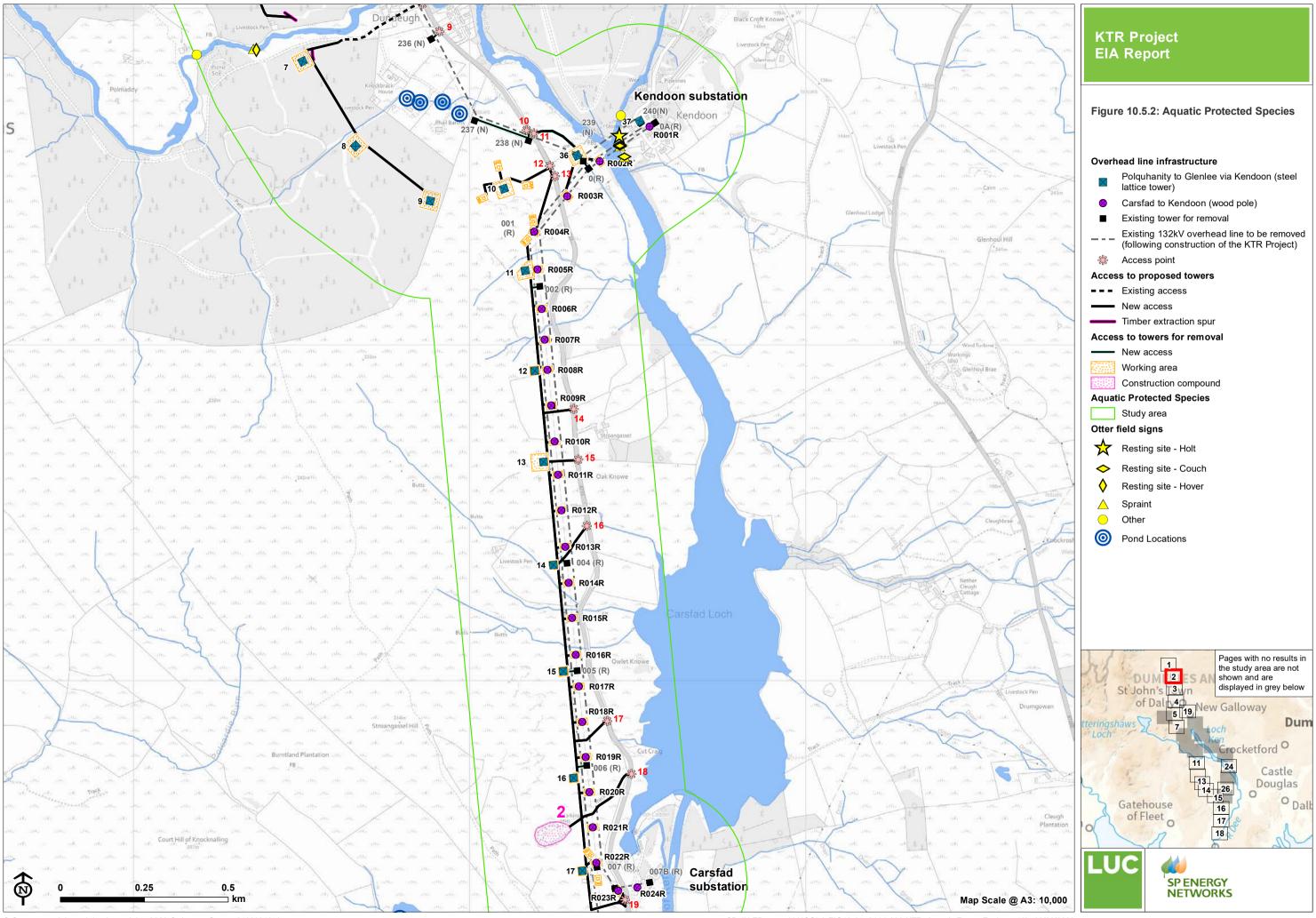


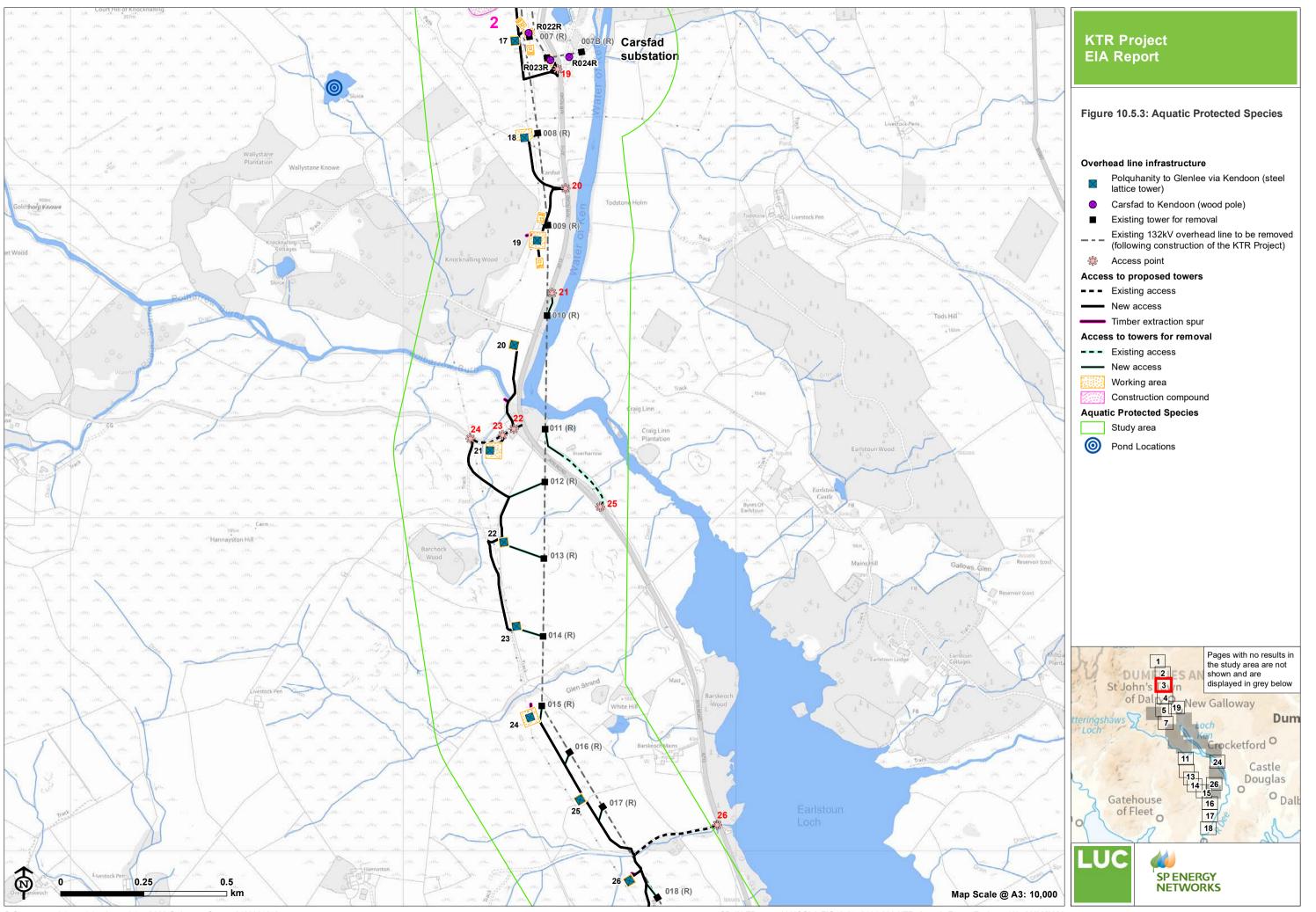


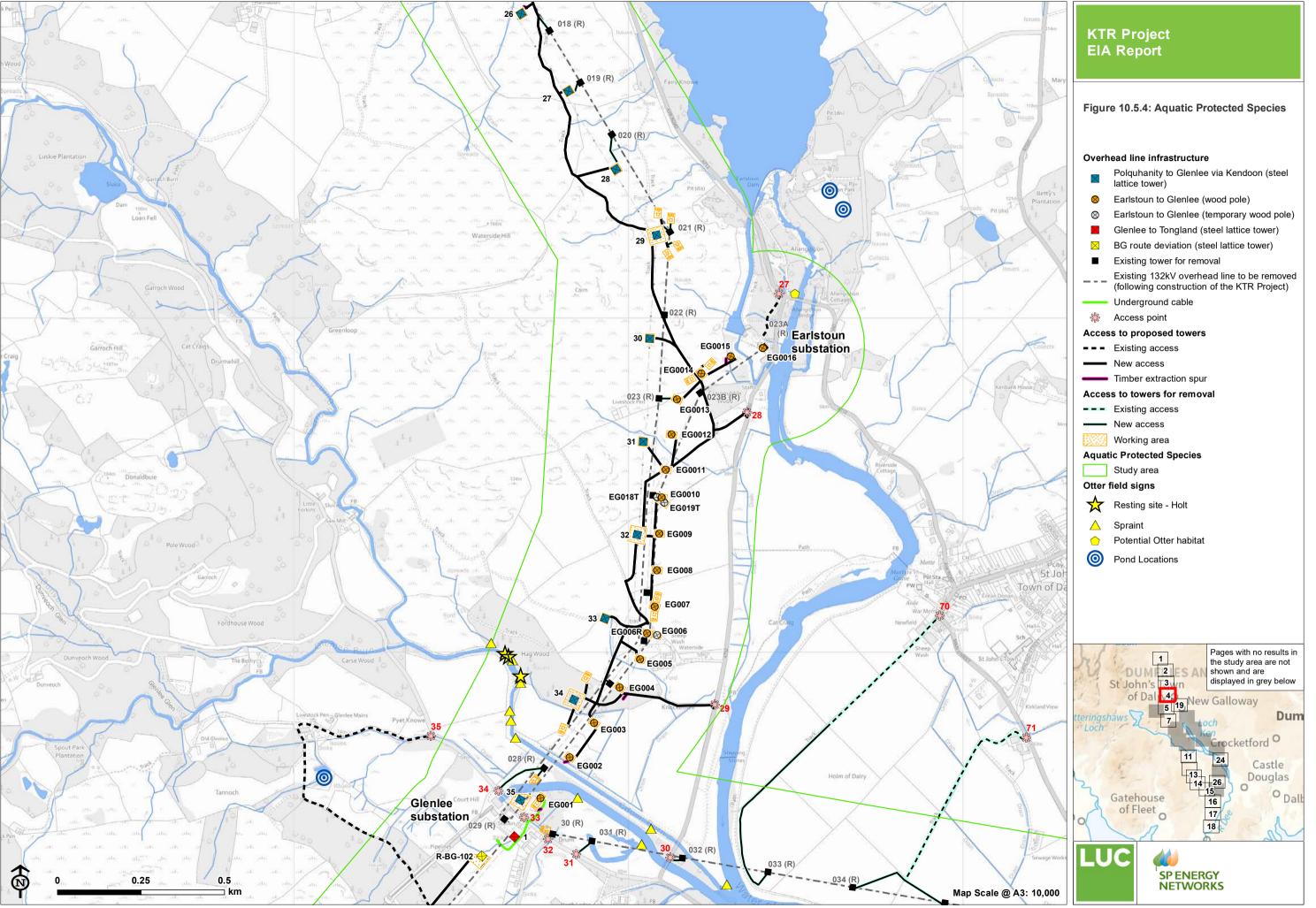


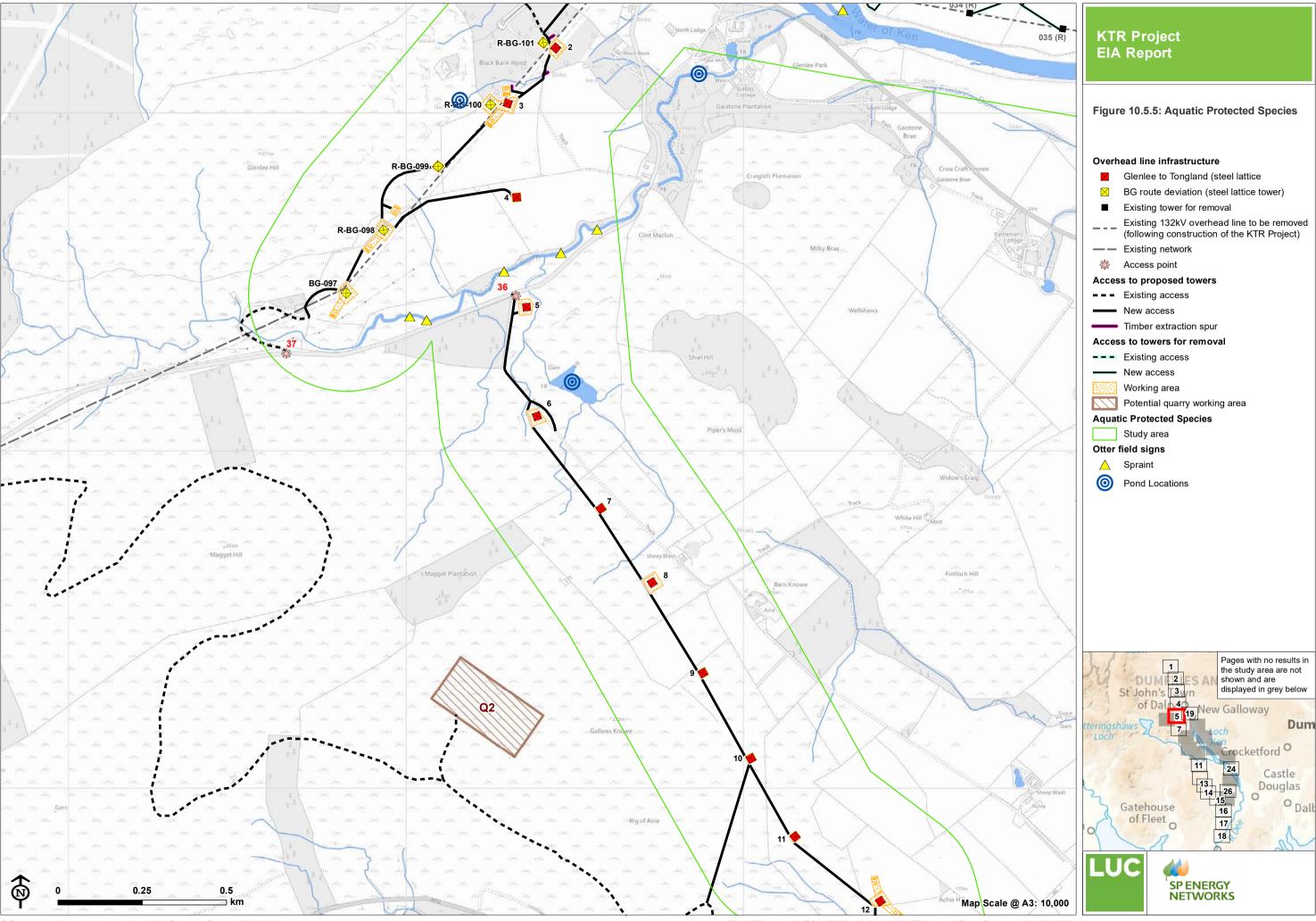


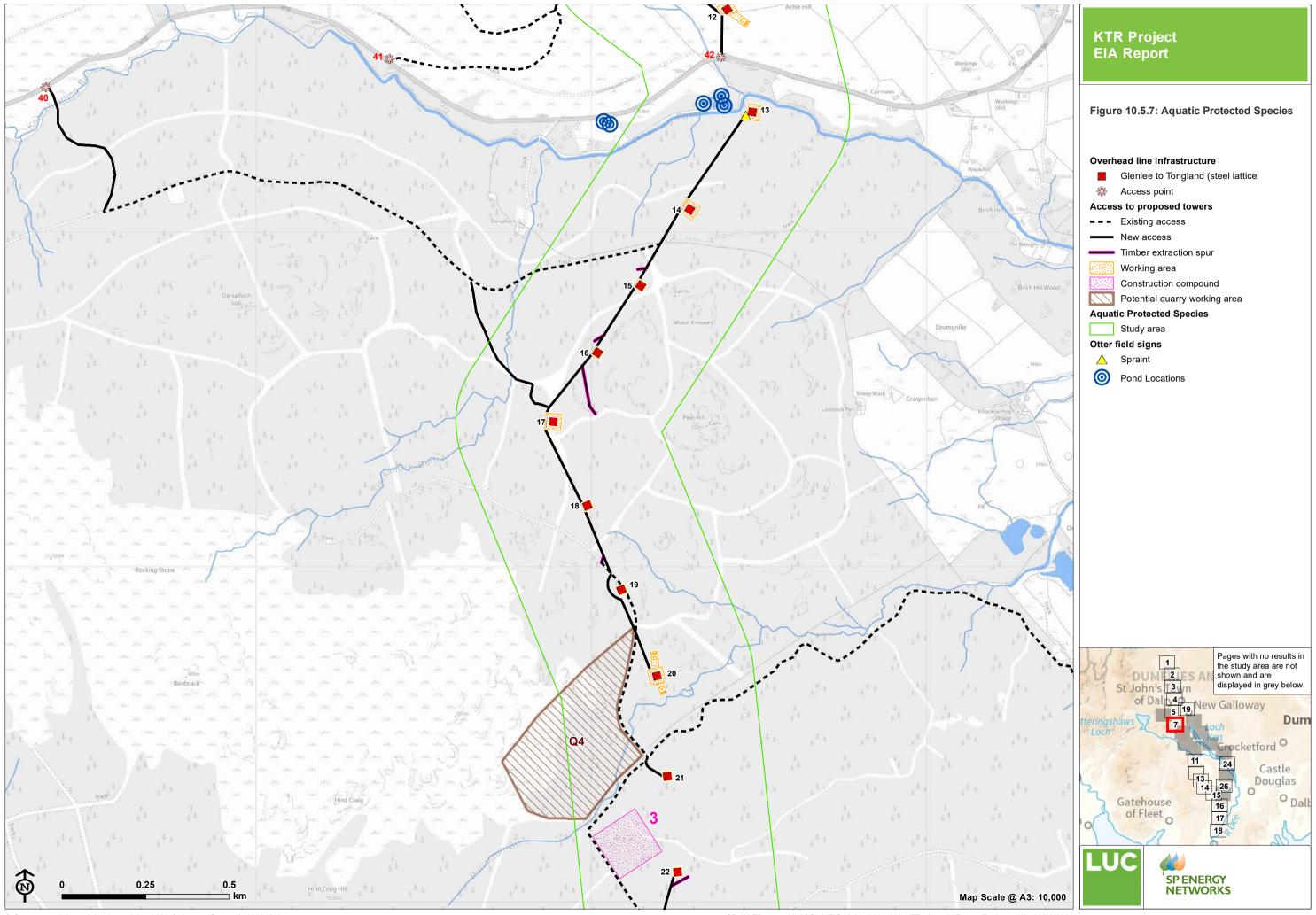


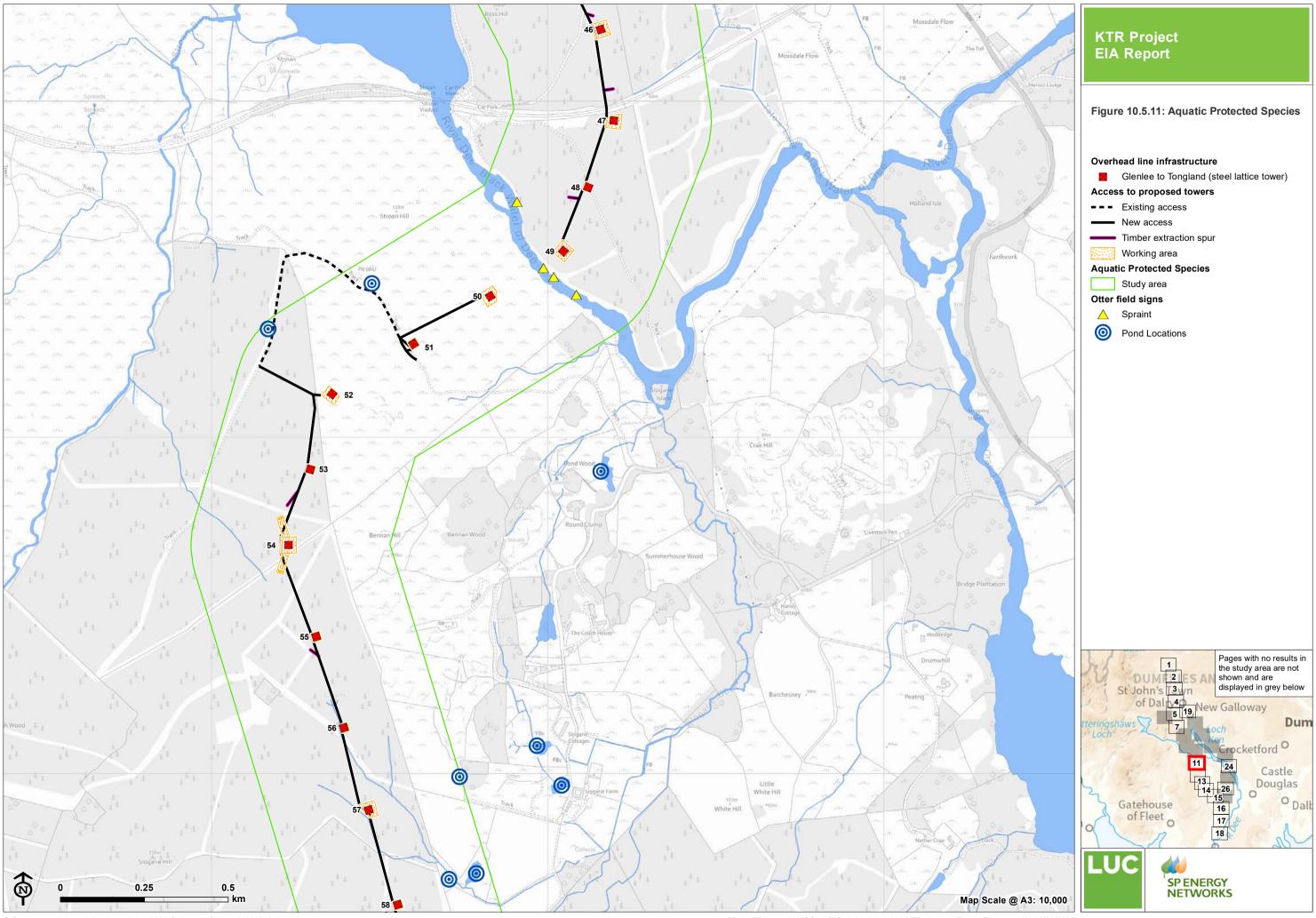


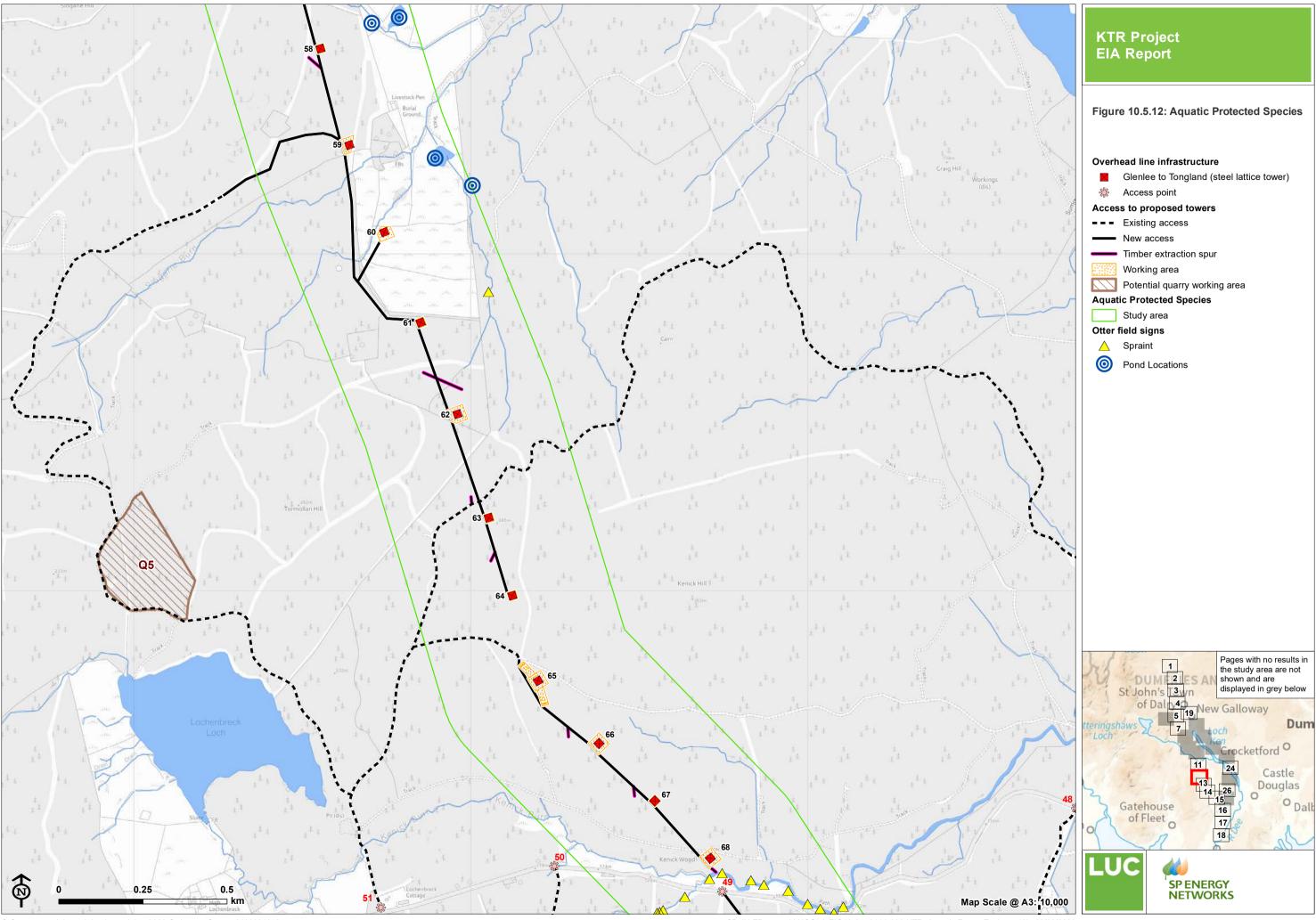


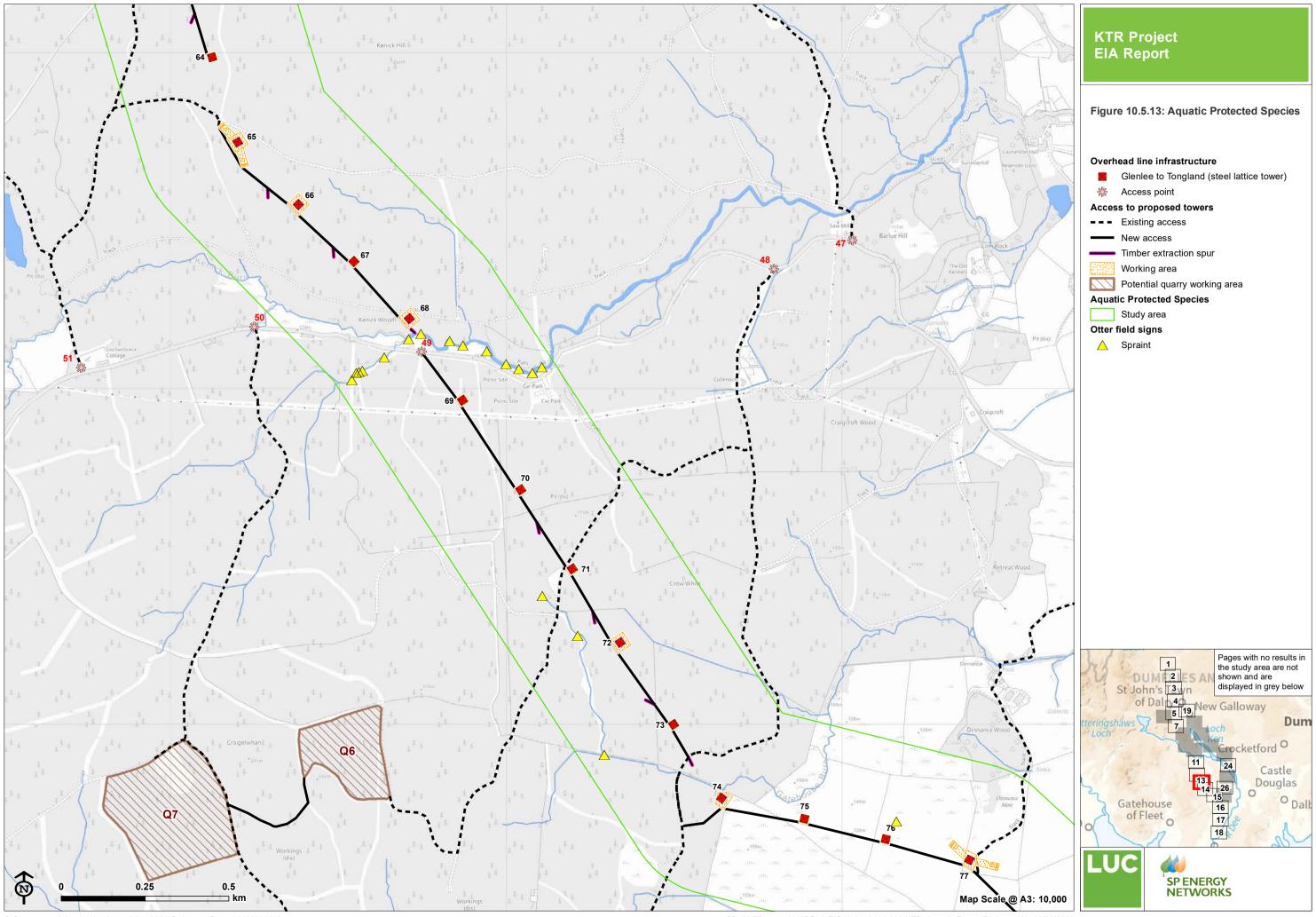


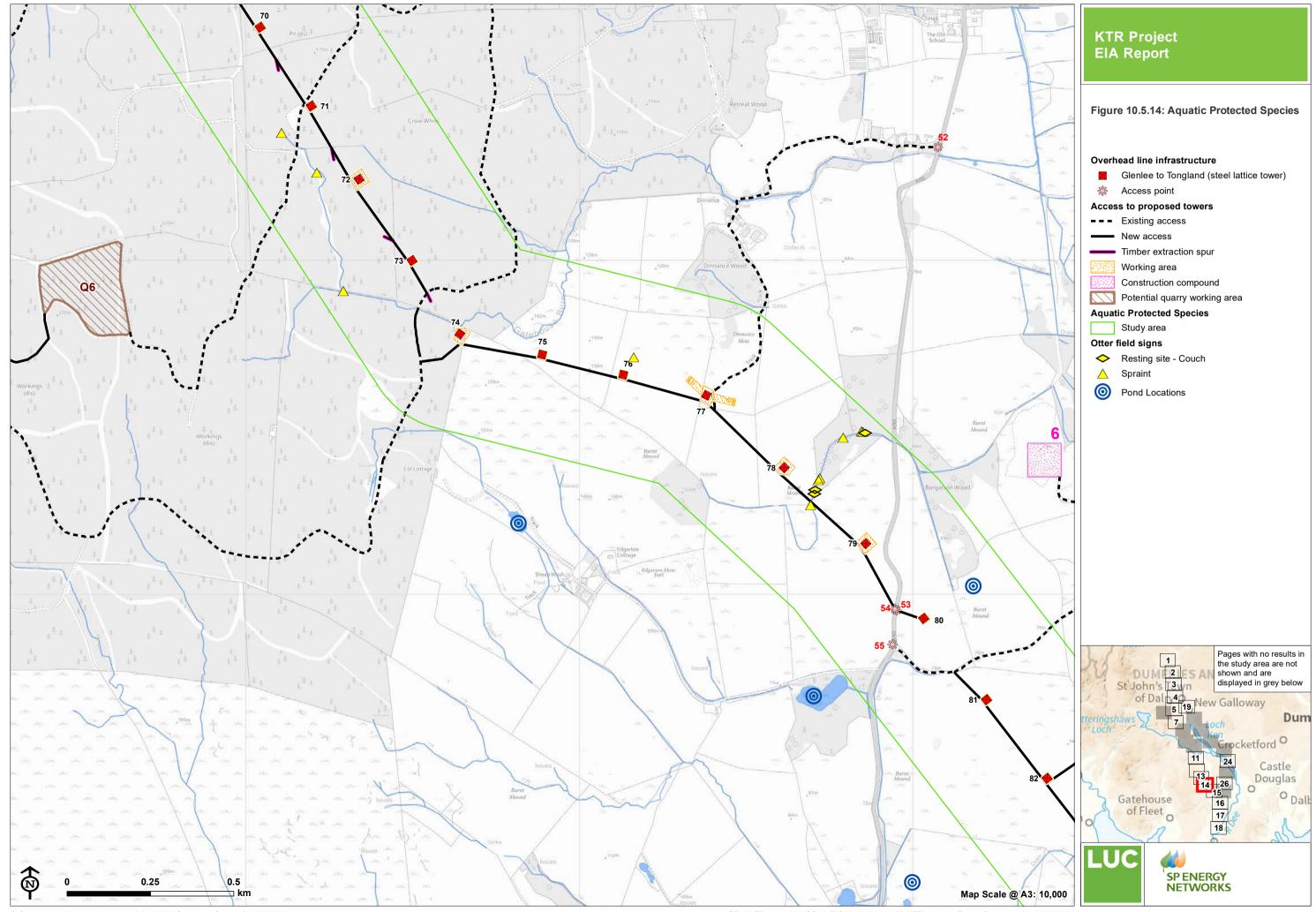


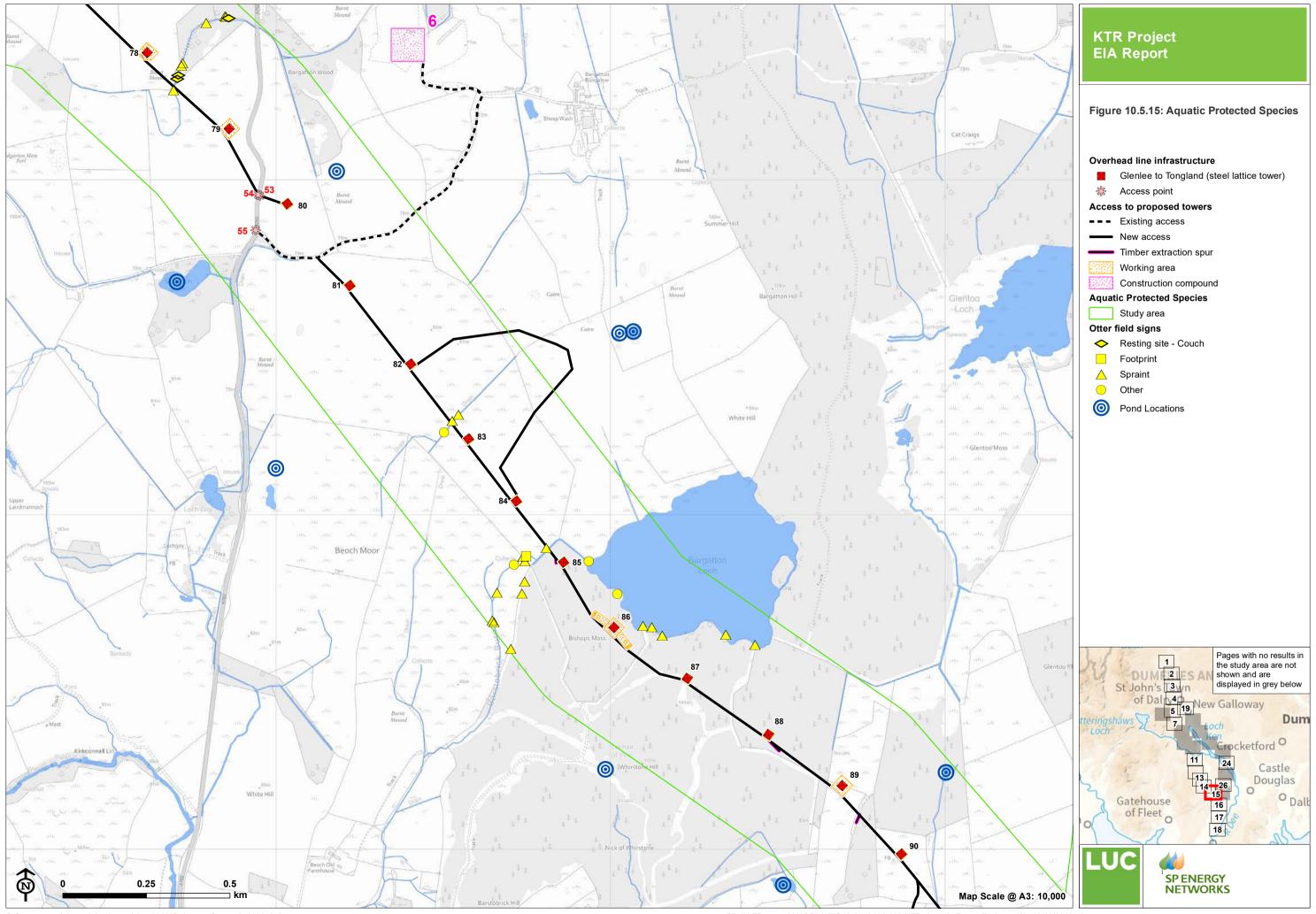


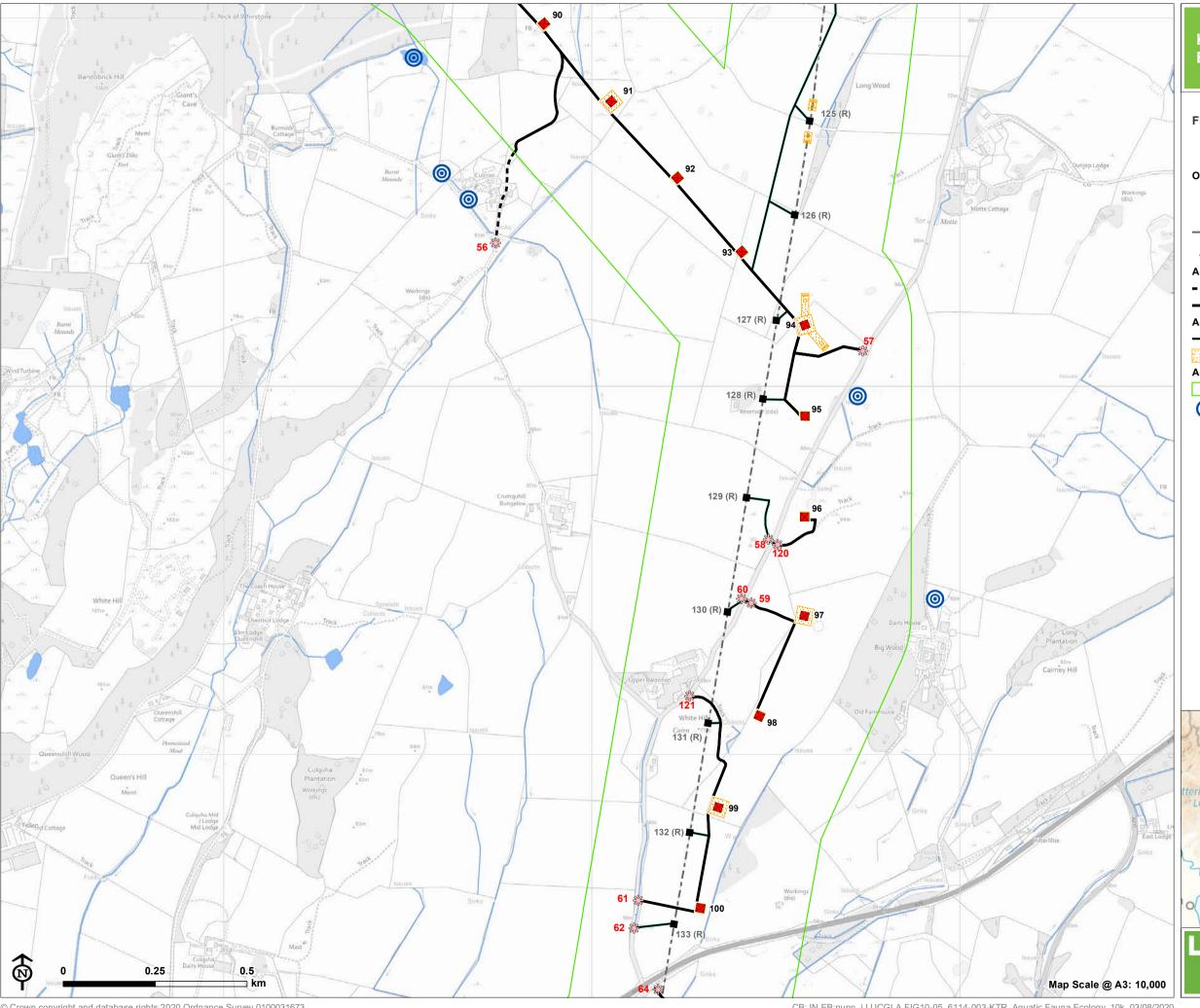












# **KTR Project** EIA Report

Figure 10.5.16: Aquatic Protected Species

### Overhead line infrastructure

- Glenlee to Tongland (steel lattice tower)
- Existing tower for removal
- Existing 132kV overhead line to be removed (following construction of the KTR Project)
- Access point

### Access to proposed towers

- --- Existing access

### Access to towers for removal

New access

Working area

**Aquatic Protected Species** 

Study area

Pond Locations

SP ENERGY NETWORKS

