

© Crown copyright and database rights 2020 Ordnance Survey 0100031673

CB:JN EB:nunn_j LUCGLA 6120-002-r0_PG Location Plan 25/08/2020



KTR Project Section 37

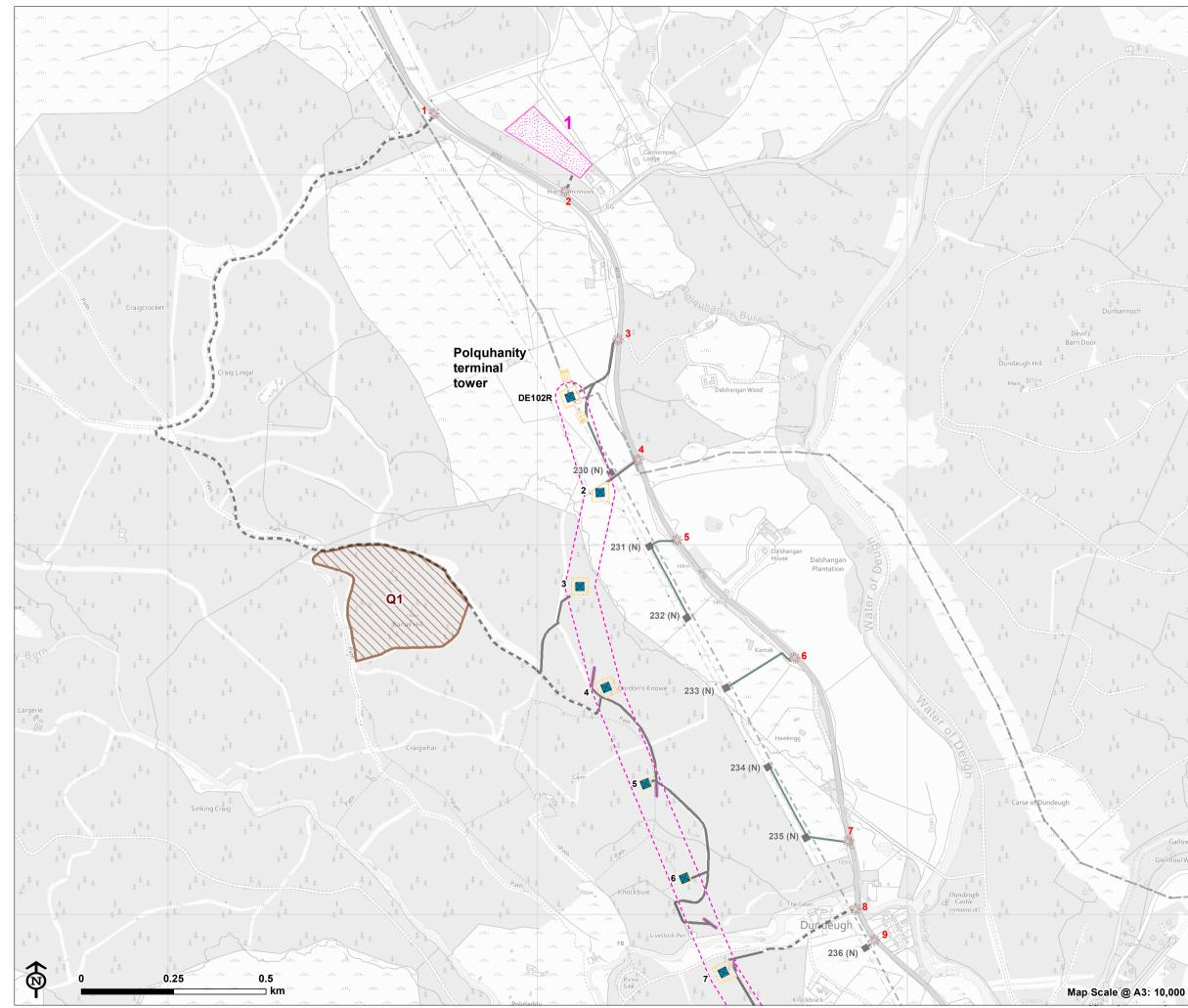
KTR Section 37 Polquhanity to Glenlee (via Kendoon) and Removal of N and R Route (North) - Location Plan

- Polquhanity sealing end and terminal \odot tower
- Substation and hydro electricity \odot generating station
- Polquhanity to Glenlee via Kendoon (steel lattice tower)
- Existing tower for removal Routes 'N' and 'R (North)'

Note: For the purposes of the EIA and S37 application R route has been divided into North and South at the Glenlee substation

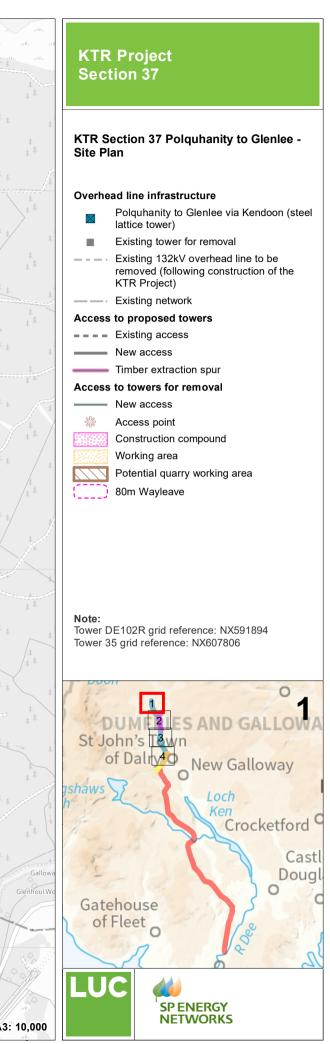
Tower DE102R grid reference: NX591894 Tower 35 grid reference: NX607806

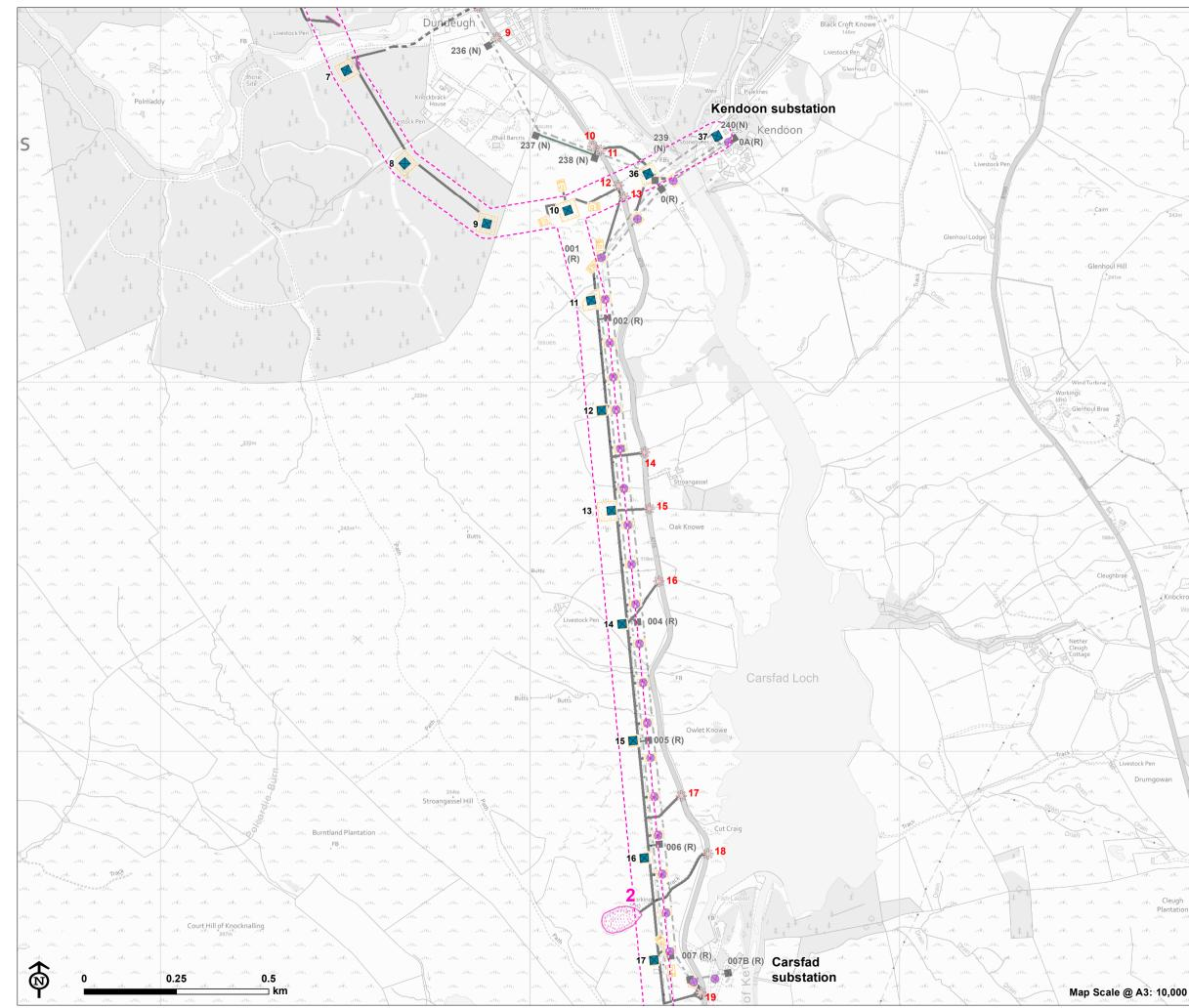




© Crown copyright and database rights 2020 Ordnance Survey 0100031673

CB:JN EB:nunn_j LUCGLA 6120-007-r0_KTR_Site Plans_7500 26/08/2020

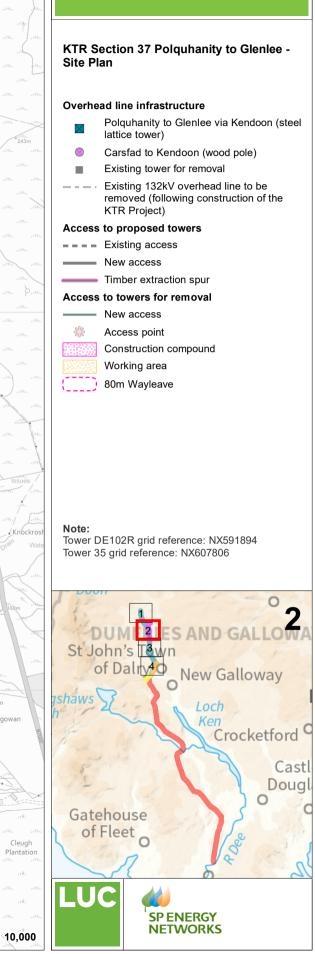




© Crown copyright and database rights 2020 Ordnance Survey 0100031673

CB:JN EB:nunn_j LUCGLA 6120-007-r0_KTR_Site Plans_7500 26/08/2020

KTR Project Section 37

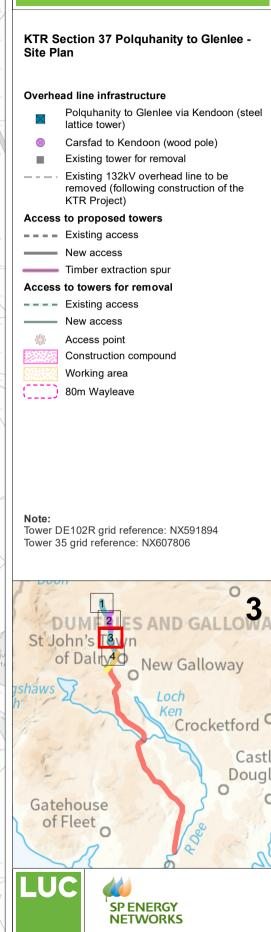


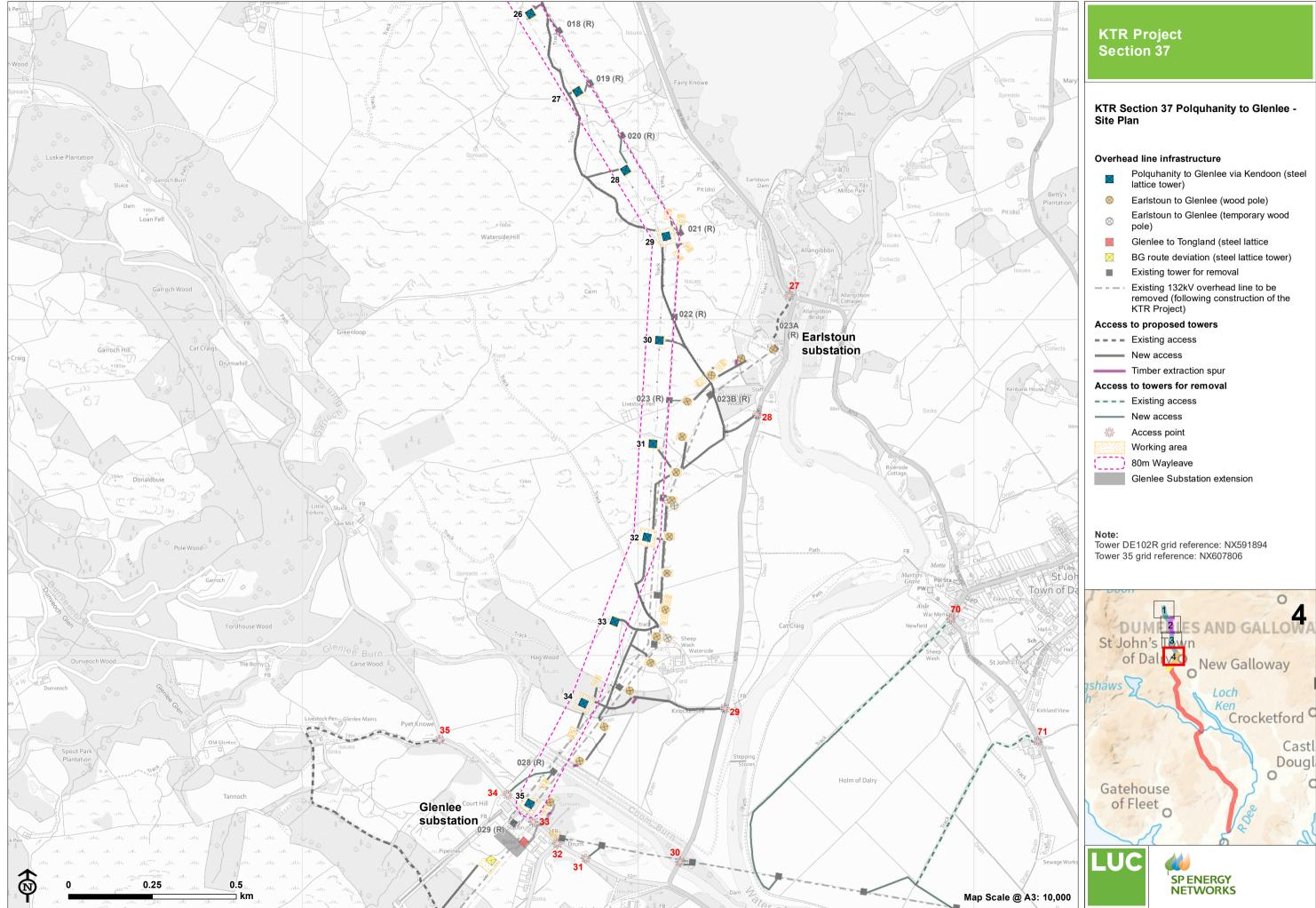


 $\ensuremath{\textcircled{\text{\scriptsize C}}}$ Crown copyright and database rights 2020 Ordnance Survey 0100031673

CB:JN EB:nunn_j LUCGLA 6120-007-r0_KTR_Site Plans_7500 26/08/2020







© Crown copyright and database rights 2020 Ordnance Survey 0100031673

CB:JN EB:nunn_j LUCGLA 6120-007-r0_KTR_Site Plans_7500 26/08/2020